

EXHIBIT 2 – STAFF REPORT

DATE:January 5, 2023TO:Historic Landmarks Committee MembersFROM:Heather Richards, Community Development DirectorSUBJECT:Gwendolyn Hotel Public Hearing (HL 6-22, HL 7-22, HL 8-22, DDR 2-22)

STRATEGIC PRIORITY & GOAL:

GROWTH & DEVELOPMENT CHARACTER Guide growth & development strategically, responsively & responsibly to enhance our unique character.

OBJECTIVE/S: Strategically plan for short and long-term growth and development that will create enduring value for the community

Report in Brief:

This is a continuation of the public hearing to consider four land-use applications associated with the Gwendolyn Hotel project. Three of the land-use applications are requesting a Certificate of Approval to demolish a historic resource on 609 NE Third Street, 611 NE Third Street, and 619 NE Third Street. The fourth land-use application is for a Certificate of New Construction, Downtown Design Review Approval for a new construction project on the combined site of 609, 611 and 619 NE Third Street, entitled the Gwendolyn Hotel. The Gwendolyn Hotel is a five-story hotel with ground floor commercial, a roof deck with a pool and dining, and an underground parking structure with 67 parking stalls.

All three structures proposed to be demolished are listed on the National Register of Historic Places as part of the McMinnville Downtown Historic District and are listed individually on the McMinnville Historic Resources Inventory necessitating a public hearing per Oregon Administrative Rule (OAR) 660-023-0200.

The Historic Landmarks Committee opened the public hearing on September 29, 2022, and continued it to December 8, 2022, at which time they continued the public hearing to January 5, 2023.

The applicant provided supplemental materials on November 4, 2022, November 7, 2022, December 15, 2022, and December 19, 2022.

Staff has reviewed all of the materials relative to the pertinent state and local regulations and has provided draft decision documents for the Historic Landmarks Committee (HLC) to consider. (Please see attached decision documents).

These draft decision documents are positioned as Approval with Conditions decisions. Staff is recommending approval with conditions based on the historical precedence of past HLC decisions. Due to the discretionary nature of both the state and local criteria relative to the requirement to consider many different factors when rendering a decision on demolition of historic resources (historic significance, historic integrity, age, economic feasibility, replacement project value to the community, etc.) the HLC can choose to deny the applications with the same general findings by identifying which factors led to the HLC decision of denial.

Background and Discussion:

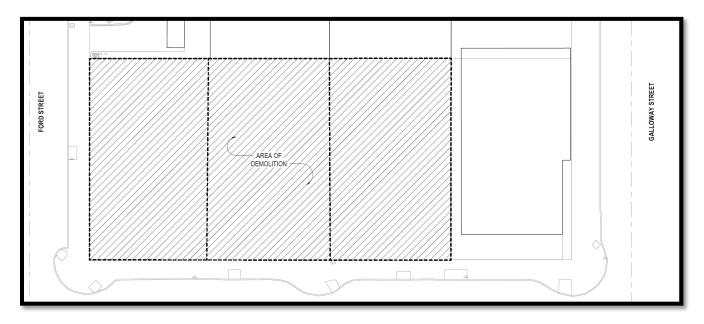
The subject property is located at 609, 611 and 619 NE Third Street. The property is identified as Tax Lots 4500, 4300, and 4201, Section 21BC, T. 4 S., R. 4 W., W.M. It is on the east end of Third Street, northern frontage between Ford Street and Galloway Street.

The site is at the northeast corner of NE 3rd Street and NE Ford Street and consists of three buildings: two tax lots addressed as 609 NE 3rd Street and 619 NE 3rd Street, and the southern portion of the tax lot addressed as 611 NE 3rd Street. All three tax lots are currently developed with buildings.

The property to the east of the development site, the Kaos Building at 645 NE 3rd Street, is developed with restaurant and other commercial uses. The sites south of NE 3rd Street are developed with a variety of commercial uses. The Tributary Hotel is on the southeast corner of NE 3rd Street and NE Ford Street. The site to the northwest is in use as a surface parking lot; the site north of 611 NE 3rd Street is the location of The Bindery event space. Please see vicinity map below.



Demolition Site



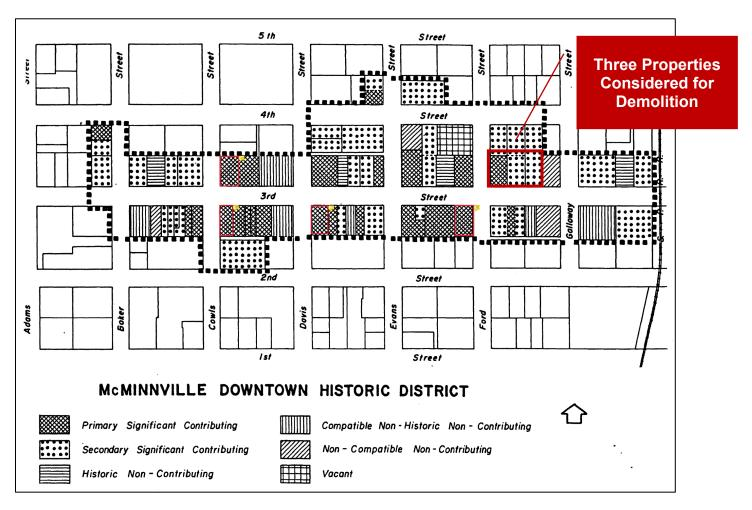
Structures to be Demolished:



- 609 NE Third Street is considered a "Primary Significant Contributing" structure in the McMinnville Downtown Historic District and is listed as a B (Significant) resource on the McMinnville Historic Resources Inventory (B865).
- 611 NE Third Street is considered a "Secondary Significant Contributing" structure in the McMinnville Downtown Historic District and is listed as a B (Significant) resource on the McMinnville Historic Resources Inventory (B872).
- 619 NE Third Street is considered a "Secondary Significant Contributing" structure in the McMinnville Downtown Historic District and is listed as a D (Environmental) resource on the McMinnville Historic Resources Inventory (D876).

Per the McMinnville Municipal Code, the four different categories for a McMinnville Historic Resource are:

- **Distinctive:** Resources outstanding for architectural or historic reasons and potentially worthy of nomination to the National Register of Historic Places;
- **Significant:** Resources of recognized importance to the City due to historical association or architectural integrity, uniqueness, or quality;
- **Contributory:** Resources not in themselves of major significance, but which enhance the overall historic character of the neighborhood or City. Removal or alteration would have a deleterious effect on the quality of historic continuity experienced in the community; or
- **Environmental:** This category includes all resources surveyed that were not classified as distinctive, significant, or contributory. The resources comprise an historic context within the community.



Below is a map of the McMinnville National Register of Historic Places Downtown Historic District.

When the McMinnville Historic District nomination was prepared, assignment of primary and secondary contributing versus non-contributing was done based on the following: The National Register nomination describes the categories as such:

- 1. Primary Significant Contributing: Structures are classified as Primary Significant if they were built on or before 1912, or reflect the building styles, traditions, or patterns of structures typically constructed before this date. These buildings represent the primary period of construction and development in downtown McMinnville from initial settlement in 1881 to 1912, when city improvements and use of the Oregon Electric and Southern Pacific Railroad service prompted new construction in the downtown area.
- 2. Secondary Significant Contributing: Structures are classified as Secondary Significant if they were built in or between 1913 and 1937. These buildings represent the secondary period of construction and development from the increase of city improvements and auto traffic.
- 3. Historic Non-Contributing: Structures are classified as Historic Non-Contributing if they were built either during the primary or secondary periods of construction but have been so altered over time that their contributing elements (siding, windows, massing, entrances, and roof) have been lost or concealed. If their contributing elements were restored, these

buildings could be reclassified as Primary of [sic] Secondary Significant.

- 4. Compatible Non-Historic and Non-Contributing: Structures are classified as Compatible Non-Contributing if they were built after 1937 (When the nomination was being prepared in 1987, buildings constructed in 1937 were then 50 years old and met the threshold for National Register eligibility). but are compatible architecturally (i.e. scale, materials, use) with the significant structures and the historic character of the district.
- 5. Non-Compatible Non-Contributing: Structures are classified as Non-Compatible Non-Contributing if they were built after 1937 and are incompatible architecturally (i.e. scale, materials, and use) with the significant structures and the historic character of the District.
- 6. Vacant: Properties are classified as Vacant if there are no buildings sited on them (i.e., vacant lots, alleys, parking lots).

Proposed Project

Below is an excerpt from the application describing the proposed improvement program. The applicant would like to demolish the structures at 609, 611 and 619 NE Third Street and redevelop the property with a mixed-use hotel project that includes ground floor commercial amenities and dedicated underground parking for the project.

Within the last year, the properties at 609, 611, and 619 NE 3rd Street were listed for sale by the Bladine family and Wild Haven LLC. After analyzing the opportunity and studying both the history and potential of downtown McMinnville, the applicant saw an opportunity to greatly enhance both the economic and experiential vitality of 3rd Street.

McMinnville is in an early stage of responding to its goal of being the Willamette Valley's leader in hospitality and place-based tourism. The most recent renovation and redevelopment on the south side of 3rd Street, with new lodging, dining, and wine tasting, has been encouraging. However, the same opportunity for renovation for hospitality, commercial, and retail uses is not available to the subject buildings. As noted in the structural analysis included as Appendix C, changing the occupancy of these buildings from office to commercial, retail, or hospitality is likely to trigger significant seismic upgrades.

The applicant has indicated that this cost to fully renovate the buildings would be approximately \$12,025,000 inclusive of land cost, soft costs, and hard costs. Tenant improvements would cost an additional \$35 per sq. ft, for a total project cost of \$12,806,200. The achievable rents would be \$25 per sq. ft., with approximately 22,320 sq. ft. of rentable area, or \$558,000 effective gross income per year. Operating expenses are assumed at 38 percent of gross income, along with mortgage loan interest. The net operating income (NOI) including debt service would be (\$111,861) a year, or a loss of \$111,861 each year.

In this scenario, it would take the project approximately 40 years to recoup the initial rehabilitation cost and start making a profit. This would be unable to receive funding from a bank or investor and therefore is highly unlikely, if not impossible.

The proposal is to replace the three underutilized buildings at 609, 611, and 619 NE 3rd Street with a 90-95 room boutique hotel. The ground floor will include the hotel lobby, a signature restaurant at the corner of 3rd and Ford streets, with seasonal sidewalk dining, and small retail shop(s). The entire rooftop will be a mix of public uses, anchored by a small restaurant/bar opening onto a large terrace of seating and raised-bed landscaping. Though parking is not required in this location, a below-grade parking garage accommodating 68 parking stalls (this was changed to 67 parking stalls with the modified design after the September 29 public hearing) is proposed. The garage ramp will be at the north end of the property, mid-block on Ford Street, to avoid interrupting the 3rd Street pedestrian experience.

(Application Narrative, page 3)

The proposed project is a five-story building with ground floor commercial and retail space, four floors of hotel rooms (90-95 rooms), a roof-top deck and an underground parking structure (67 parking stalls).

At the public hearing on September 29, 2022, the Historic Landmarks Committee heard a staff report, the applicant's report and public testimony. At the end of the public testimony, the Historic Landmarks Committee had several questions for the applicant and requested more information. The applicant asked for the public hearing to be continued to December 8, 2022, to provide them the time to gather the information for staff review and presentation to the Historic Landmarks Committee.

The applicant provided the following supplemental materials on November 4, 2022.

Dockets HL 6-22, HL 7-22, HL 8-22:

- 609 NE Third Street Response for Additional Information Memorandum, by OTAK, dated November 4, 2022
- 611 NE Third Street Response for Additional Information Memorandum, by OTAK, dated November 4, 2022
- 619 NE Third Street Response for Additional Information Memorandum, by OTAK, dated November 4, 2022
- Attachment 2: *Historic Resources Assessment for 609, 611, and 619 NE Third Street by Architectural Resource Group*, dated November 2022.
- Attachment 3: Contaminated Media Management Plan for 609, 611 and 619 NE Third Street, by EVREN Northwest, dated October 13, 2022
- Attachment 4: *McMinnville Lease Rates* by Pacific Crest Real Estate Advisors, dated November 2, 2022
- Attachment 5: 609 NE Third Street Yamhill County Property Summary, dated October 31, 2022 611 NE Third Street Yamhill County Property Summary, dated October 31, 2022 619 NE Third Street Yamhill County Property Summary, dated October 31, 2022
- Attachment 6: *Contractor Assessment, Existing Buildings*, by Hugh Construction, dated October 11, 2022

- Attachment 7: Overview of Historic Preservation Incentives for 609, 611 and 619 NE Third Street, by OTAK, dated October 31, 2022.
- Attachment 8: *Economic Value of Structures in Downtown McMinnville*, Oregon, by Johnson Economics, dated November 2, 2022

Docket DDR 2-22:

- The Gwendolyn Hotel, Response for Additional Information Memorandum, by OTAK, dated November 4, 2022
- Attachment 1: Contaminated Media Management Plan for 609, 611 and 619 NE Third Street, by EVREN Northwest, dated October 13, 2022
- Attachment 2: *Transportation Impact Analysis Addendum, Gwendolyn Hotel*, by OTAK, November 4, 2022

And the following memorandum on November 7, 2022, for HL 6-22, HL 7-22, and HL 8-22:

• *Gwendolyn Hotel HHPR Structure Report – Response to City of McMinnville Staff Report dated September 29, 2022*, by Harper Houf Peterson Righellis Inc., dated November 6, 2022.

Staff had some questions about the material provided necessitating more time to review the materials in preparation for the continued public hearing and asked the applicant if they would be willing to continue the public hearing to a later date than December 8, 2022. The applicant agreed to continue the public hearing to January 5, 2023 and extend the statutory deadline for a decision by 30 additional days.

The applicant provided the following supplemental materials on December 15, and December 19, 2022, in response to staff questions.

- Supplemental Findings for HL 6-22, HL 7-22, and HL 8-22
 - o Exhibit 1, Historic Resources Assessment, Architectural Resource Group, November 2022
 - o Exhibit 2, Existing Building Structural Summary, HHPR, November 6, 2022
 - Exhibit 3, Documentation of Existing Building Structures, HHPR, July 29, 2022
 - Exhibit 4, Contaminated Media Management Plan (Draft)
 - Exhibit 5, Economic Value of Structures in Downtown McMinnville, Oregon, Johnson Economics, November 2, 2022
 - Exhibit 6, Construction Cost Estimate and Financial Model for Re-Use of Historic Buildings, Hugh Construction, November 2022
 - Exhibit 7, McMinnville Lease rates, 609, 611 and 619 NE Third, McMinnville, Phillip Higgins, November 2, 2022

- Exhibit 8, Memorandum Regarding Historic Preservation Incentives, Otak, October 31, 2022.
- Exhibit 9, 2022 Tax Statements
- Exhibit 10, The Gwendolyn Financial Pro-Forma, December 15, 2022
- Otak Letter, December 19, 2022, Responding to Public Comments

All documents associated with these dockets can be found on the project web page at: <u>Gwendolyn</u> <u>Hotel (HL 6-22, HL 7-22, HL 8-22, and DDR 2-22) - 609, 611 and 619 NE Third Street | McMinnville</u> <u>Oregon</u>

Discussion:

The Historic Landmarks Committee must consider several different regulations when deliberating on whether to approve, approve with conditions or deny the applications.

For the Certificate of Demolition Approvals, the regulations are:

<u>Oregon Administrative Rule, 660-023-0200</u>, which states the following for considering the demolition of properties that are on the National Register of Historic Places

Oregon Administrative Rule 660-203-0200 (Section 8(a)) states that:

- (8) National Register Resources are significant historic resources. For these resources, local governments are not required to follow the process described in OAR 660-023-0030 through 660-023-0050 or sections (4) through (6). Instead, a local government:
 - (a) Must protect National Register Resources, regardless of whether the resources are designated in the local plan or land use regulations, by review of demolition or relocation that includes, at minimum, a public hearing process that results in approval, approval with conditions, or denial and considers the following factors: condition, historic integrity, age, historic significance, value to the community, economic consequences, design or construction rarity, and consistency with and consideration of other policy objectives in the acknowledged comprehensive plan. Local jurisdictions may exclude accessory structures and non-contributing resources within a National Register nomination;

This states that the HLC must factor into their decision a consideration of a series of factors but it does not state how the HLC uses those factors to render a decision and provides some discretion.

McMinnville Comprehensive Plan Goals and Policies, specifically the following chapters:

- Natural Resources (Chapter II)
- Cultural, Historical, and Educational Resources (Chapter III)
- Economy of McMinnville (Chapter IV)
- Transportation (Chapter VI)
- Citizen Involvement and Plan Amendment (Chapter X)

McMinnville Municipal Code, Section 17.65.040 and 17.65.050, Historic Preservation, which

considers the following guiding principles:

<u>17.65.050</u> <u>Demolition, Moving, or New Construction</u>. The property owner shall submit an application for a Certificate of Approval for the demolition or moving of a historic resource, or any resource that is listed on the National Register for Historic Places, or for new construction on historical sites on which no structure exists. Applications shall be submitted to the Planning Department for initial review for completeness as stated in Section 17.72.040 of the McMinnville Zoning Ordinance. The Historic Landmarks Committee shall meet within thirty (30) days of the date the application was deemed complete by the Planning Department to review the request. A failure to review within thirty (30) days shall be considered as an approval of the application.

- A. The Historic Landmarks Committee may approve, approve with conditions, or deny the application.
- B. The Historic Landmarks Committee shall base its decision on the following criteria:
 - 1. The City's historic policies set forth in the comprehensive plan and the purpose of this ordinance;
 - 2. The economic use of the historic resource and the reasonableness of the proposed action and their relationship to the historic resource preservation or renovation;
 - 3. The value and significance of the historic resource;
 - 4. The physical condition of the historic resource;
 - 5. Whether the historic resource constitutes a hazard to the safety of the public or its occupants;
 - 6. Whether the historic resource is a deterrent to an improvement program of substantial benefit to the City which overrides the public interest in its preservation;
 - 7. Whether retention of the historic resource would cause financial hardship to the owner not outweighed by the public interest in the resource's preservation; and
 - 8. Whether retention of the historic resource would be in the best interests of a majority of the citizens of the City, as determined by the Historic Landmarks Committee, and, if not, whether the historic resource may be preserved by an alternative means such as through photography, item removal, written description, measured drawings, sound retention or other means of limited or special preservation.
- C. If the structure for which a demolition permit request has been filed has been damaged in excess of seventy percent (70%) of its assessed value due to fire, flood, wind, or other natural disaster, the Planning Director may approve the application without processing the request through the Historic Landmarks Committee.
- D. The Historic Landmarks Committee shall hold a public hearing to consider applications for the demolition or moving of any resource listed on National Register consistent with the procedures in Section 17.72.120 of the McMinnville Zoning Ordinance.
- E. Any approval may be conditioned by the Planning Director or the Historic Landmarks Committee to secure interior and/or exterior documentation of the resource prior to the proposed action. Required documentation shall consist of no less than twenty (20) black and white photographs with negatives or twenty (20) color slide photographs. The Historic Landmarks Committee may require documentation in another format or medium that is more suitable for the historic resource in question and the technology available at the time. Any approval may also be conditioned to preserve site landscaping such as individual plants or trees or to preserve selected architectural features such as doors, windows, brackets, mouldings or other details.
- F. If any proposed new construction is located in the downtown core as defined by Section 17.59.020 (A) of the McMinnville Zoning Ordinance, the new construction shall also comply with the requirements of Chapter 17.59 (Downtown Design Standards and Guidelines).

Just like the Oregon Administrative Rules, the City's code does not provide a basis on how to consider the different elements of the code. The HLC has in the past rendered a decision for approval of demolition for projects that do not meet each principle and standard.

Staff has prepared a decision document that examines each of these regulations for each landuse application. The decision documents show where the factors, guiding principles and criterion are met and not met, and where conditions of approval should be imposed to ensure compliance if the HLC approves the applications. **Public Testimony:** The HLC has received written and oral testimony in opposition to either the demolition of the historic resources or the new hotel project, or both. Common themes have been to retain the historic properties as part of the overall fabric of the downtown historic district even if they themselves were not particularly historically compelling. Their massing, size and historic skeleton contribute to the overall sense of place downtown. Opposition to the new construction, the Gwendolyn Hotel, has focused primarily on massing - height, (overall and against the street), and size of the overall project. The applicants tried to mitigate some of those concerns with their revised design but the overall height remains the same. Some testimony expressed concerns about the business size of the project and the targeted customer. That is not an element of this land-use decision. There is also testimony in support of the project, commenting on the significant investment in downtown McMinnville, the proactive investment in dedicated parking when it is not needed, and the customers that the project will bring to the downtown and surrounding businesses. Others commented that private property owners should be able to move forward with projects on their property if it is considered an allowed use on the property and that government should not be regulating private property to that detail of micromanagement.

Applicant Project Modification: In response to the public testimony and the staff review of the project, the applicant modified the exterior design of the Gwendolyn Hotel significantly to address issues about massing and scale within the downtown built environment.

Initial Design:



Third Street Elevation

View of Gwendolyn Hotel from Ford Street and Third Street



Mid-Block Street Perspective Along Third Street



Amended Design:



Rationale for Staff Recommendation: Staff is recommending approval with conditions based on a multitude of factors. It is though a soft recommendation as the criteria for this type of land-use decision is more discretionary than most, and this is a large project in McMinnville's beloved downtown. Much of the public testimony has been compelling and thought provoking but it did not change all or most of the overall data points of the decision-making filters provided in the regulations.

Due to the discretionary nature of both the state and local criteria relative to the requirement to consider many different factors when rendering a decision on demolition of historic resources (historic significance, historic integrity, age, economic feasibility, replacement project value to the community, etc.) the HLC can choose to deny the applications with the same general findings by identifying which factors led to the HLC decision of denial.

• *Historic Integrity:* The buildings as originally built were beautiful brick buildings with the classic corbeling found throughout the McMinnville historic district. And clustered together to cater to an emerging automobile industry they collectively made a strong architectural statement in the 1920s as is demonstrated by the photo below. But the current buildings are ghosts of the original historic stature that graced this block of downtown McMinnville. They have been unfortunately significantly modified. There are still some original elements on the building and if there was a way to restore them to their original architectural visage that would be wonderful, but is probably even less economically feasible than rehabilitation.



1927 photograph showing 609, 611, and 619 NE 3rd Street, looking northwest (News-Register Publishing Co).

- *Economic Feasibility of Rehabilitation:* Given the purchase price of the properties, the amount of money needed to rehabilitate the properties, the size of the leasable space and the market rate of downtown McMinnville lease rates, rehabilitating the properties doe not financially pencil out, leaving the properties to continue to experience disinvestment, and deterioration of vitality and structural integrity over time, resulting in blighted properties. If the properties were larger with more income-producing space and less structural issues, the rehabilitation might pencil out. Or, if the properties were rehabilitated for a high-end user the project might pencil out.
- *Furthering McMinnville's Adopted Goals:* There has been much discussion in the community about the successful emergence of the visitor industry in McMinnville and the impact that it is having on the community, including the downtown. A downtown that used to primarily serve local consumers is now populated with businesses that cater to a visitor industry wine tasting rooms, restaurants, lodging, and boutiques. That changing dynamic has created some friction and frustration in the community. However, the community's economic development strategy many years ago which has been successful and has generated business vitality in the downtown core. It might be time to revisit that strategy, but the reality is that hotels and lodging are allowed uses in the downtown and on Third Street, and the location of a \$61 million hotel investment on the eastern fringe of the downtown will help to incentivize investment in an area of the downtown and Third Street that has historically been marginalized.

• **Precedence:** The HLC has approved historic resource demolitions with more historic integrity and significance than these buildings. Decisions of the past should not determine all decisions in the future, but fairness and transparency of decision-making is important when issuing land-use decisions that impact individuals financially, and should be a consideration.

Recommended Conditions of Approval:

HL 6-22, HL 7-22, HL 8-22 (Conditions of Approval are the same for all three decisions):

- 1. The Certificate of Approval for Demolition of 609, 611 and 619 NE Third Street is contingent upon a replacement project that meets all of the city's local regulations, state regulations, and federal regulations, including DEQ requirements, directions and guidance related to any DEQ LUST case contained in a Contaminated Media Management Plan (CMMP) or instrument such as an Easement and Equitable Servitudes. A demolition permit will not be issued until that has been established. The penalty for demolition without a permit will be equal to the real market value of the most recent assessor's statement for both the structure and the land paid to the City's Historic Preservation Fund. This will be assessed annually until the property is successfully redeveloped. (OAR 660-023-0200(8)(a))
- 2. 609, 611 and 619 NE Third Street, McMinnville Historic Resource Inventory will be automatically removed from the McMinnville Historic Resource Inventory when the extant structure on the subject property is demolished. (OAR 660-023-0200(9))
- 3. The applicant must demonstrate how construction activities regarding known pollutants residing under the structures onsite will not negatively affect development onsite, and not negatively affect the adjoining properties, including the city's right of ways. (Comprehensive Plan Policy 2.00)
- 4. The Applicant must demonstrate that its onsite excavation and building demolition activities do not degrade water quality in the area of the site, adjoining properties, the LUST site, the City's Right of Way and downstream users and properties. (Comprehensive Plan Policy 8.00)
- 5. The Applicant must demonstrate compliance with the Department of Environmental Quality and other appropriate agencies that its onsite excavation and building demolition activities do not degrade water quality in the area of the site, adjoining properties, the LUST site, the City's Right of Way and downstream users and properties. (Comprehensive Plan Policy 10.00)
- 6. The applicant shall evaluate the existing sanitary sewer system onsite for defects that allow inflow and infiltration (I&I) of rainwater into the sanitary sewer system. The city has an aggressive I&I program that specifically targets aging sewer laterals. Prior to the issuance of a building permit, the applicant shall revise the plans to show that the existing sewer laterals that serve the buildings, will be video inspected and any defects found in the lateral, will be repaired or replaced. Contact the City Engineering Department for further information and assistance. (Comprehensive Plan Policy #25.00)
- 7. Prior to submittal for a building demolition permit provide Engineering with detailed demolition plans for review and approval. (Comprehensive Plan Policy #25.00)

- 8. The Applicant shall demonstrate its design and construction methods will avoid, and then minimize negative impacts related to water and air quality given the onsite and off-site hazards caused by the known hazardous spills associated with the site. (Comprehensive Plan Policy #132.46.00)
- 9. The Applicant shall demonstrate that storm water collection, detention, and drainage is constructed and maintained to restrict negative consequences and minimize adverse effects from the known underground pollution onsite and off-site areas caused by the owner of the site. (Comprehensive Plan Policy #142.00)
- 10. The Applicant shall demonstrate how it will comply with all federal, state and local water and wastewater quality standards, given the DEQ LUST case regarding a hazardous gasoline spill on the site and the deficiencies noted in the Record. (Comprehensive Plan Policy 151.00)
- 11. Prior to the approval of a demolition permit, the applicant will commission a study on what needs to happen in McMinnville relative to market costs to achieve the community value of historic property rehabilitation/restoration with low lease rates to support local businesses. (McMinnville Municipal Code, 17.65.010(B))
- 12. The replacement project must not only meet the minimum standards of Section 17.59, Downtown Design Guidelines, McMinnville Municipal Code, but it must enhance the overall historic sense of place of downtown McMinnville by replicating the form and design of the building stock on Third Street. (McMinnville Municipal Code 17.65.010(D))
- 13. The demolition of the historic resource will be delayed for one hundred twenty (120) days in the interest of exploring reasonable alternatives that include preservation of the buildings and a fair market sale for the property owner. The property will be posted with the pending demolition during the delay period to seek community engagement about reasonable alternatives. (McMinnville Municipal Code 17.65.050(B)(7))
- 14. Prior to demolition the applicant will allow the Yamhill County Historical Society to photo document the building and scavenge any historical artifact associated with the building for preservation as part of their collection. (McMinnville Municipal Code 17.65.050(B)(8))
- 15. Prior to demolition the applicant will provide the City with an archaeological plan describing how the applicant will undertake demolition and excavation with a sensitivity to the potentiality of archaeological resources and if any archaeological resources are discovered how they will be documented and preserved. (McMinnville Municipal Code 17.65.050(B)(8))

DDR 2-22:

- 16. The applicant must demonstrate how construction activities regarding known pollutants residing under the structures onsite will not negatively affect development onsite, and not negatively affect the adjoining properties, including the city's right of ways. (Comprehensive Plan Policy 2.00)
- 17. The Applicant must demonstrate that its onsite excavation and building demolition activities do not degrade water quality in the area of the site, adjoining properties, the LUST site, the City's Right of Way and downstream users and properties. . (Comprehensive Plan Policy 8.00)

- 18. The Applicant must demonstrate compliance with the Department of Environmental Quality and other appropriate agencies that its onsite excavation and building demolition activities do not degrade water quality in the area of the site, adjoining properties, the LUST site, the City's Right of Way and downstream users and properties. (Comprehensive Plan Policy 10.00)
- 19. The applicant shall evaluate the existing sanitary sewer system onsite for defects that allow inflow and infiltration (I&I) of rainwater into the sanitary sewer system. The city has an aggressive I&I program that specifically targets aging sewer laterals. Prior to the issuance of a building permit, the applicant shall revise the plans to show that the existing sewer laterals that serve the buildings, will be video inspected and any defects found in the lateral, will be repaired or replaced. Contact the City Engineering Department for further information and assistance. (Comprehensive Plan Policy #25.00)
- 20. The applicant shall enter into an agreement with the City to perform a sewer capacity analysis. The cost of this analysis shall be borne by the developer. The developer will be responsible for any necessary improvements identified by the capacity analysis. (Comprehensive Plan Policy #25.00)
- 21. Provide detailed plans for the parking structure, email correspondence has been provided by the developers engineer mentioning a possible encroachment into the city right-of-way for the structure of the underground parking. This needs to be reviewed prior to permit issuance. (Comprehensive Plan Policy #33.00)
- 22. Provide details for valet parking so the City can review the location and the size of the parking for approval prior to building permit issuance. (Comprehensive Plan Policy #33.00)
- 23. The Applicant shall demonstrate its design and construction methods will avoid, and then minimize negative impacts related to water and air quality given the onsite and off-site hazards caused by the known hazardous spills associated with the site. (Comprehensive Plan Policy #132.46.00)
- 24. The Applicant shall demonstrate that storm water collection, detention, and drainage is constructed and maintained to restrict negative consequences and minimize adverse effects from the known underground pollution onsite and off-site areas caused by the owner of the site. (Comprehensive Plan Policy #142.00)
- 25. The Applicant shall demonstrate how it will comply with all federal, state and local water and wastewater quality standards, given the DEQ LUST case regarding a hazardous gasoline spill on the site and the deficiencies noted in the Record. (Comprehensive Plan Policy #151.00)
- 26. That the applicant shall include window details in the construction plans submitted for building permit review that depict how all of the windows on the building will be recessed. (McMinnville Municipal Code, 17.59.050(B)(6))
- 27. That the applicant shall provide samples or examples of the exterior building colors to the Planning Department for review and approval by the Planning Director prior to application on the building. (McMinnville Municipal Code, 17.59.050(C)(3))

28. The applicant will need to submit a sign permit for review and approval prior to the application of any signs to the project. (McMinnville Municipal Code, 17.59.080)

Attachments:

٠

- Draft Decision Documents
 - o HL 6-22 (Demolition of Historic Resource at 609 NE Third Street)
 - HL 7-22 (Demolition of Historic Resource at 611 NE Third Street)
 - HL 8-22 (Demolition of Historic Resource at 619 NE Third Street)
 - DDR 2-22 (Downtown Design Review of New Construction Gwendolyn Hotel)
 - Supplemental Application Materials Received
 - HL 6-22, HL 7-22 and HL 8-22
 - o DDR 2-22
- Public Testimony Received
 - Prior to 9.21.22
 - \circ 9.21.22 9.29.22
 - o **9.29.22**
 - o After 9.29.22



www.mcminnvilleoregon.gov

DECISION, CONDITIONS, FINDINGS OF FACT AND CONCLUSIONARY FINDINGS OF THE MCMINNVILLE HISTORIC LANDMARKS COMMITTEE FOR THE APPROVAL OF A DEMOLITION OF THE HISTORIC LANDMARK LOCATED AT 609 NE THIRD STREET

- **DOCKET:** HL 6-22 (Certificate of Approval for Demolition)
- **REQUEST:** Approval of the demolition of an existing historic landmark and building that is listed on the McMinnville Historic Resources Inventory as a "Significant" historic resource (resource number B865). This building is also listed on the National Register of Historic Places as a Primary Significant Contributing building in the McMinnville Downtown Historic District.
- **LOCATION:** 609 NE Third Street. The resource is located at the property that is identified as Tax Lot 4500, Section 21BC, T. 4 S., R. 4 W., W.M.
- **ZONING:** C-3 General Commercial (Downtown Overlay District)
- **APPLICANT:** Mark Vuong, HD McMinnville LLC

PROPERTY

- **OWNER:** Jon Bladine, Oregon Lithoprint, Inc.
- **STAFF:** Heather Richards, Community Development Director

DATE DEEMED COMPLETE:

September 7, 2022

HEARINGS BODY

& ACTION: McMinnville Historic Landmarks Committee

HEARING DATE & LOCATION:

First evidentiary hearing, September 29, 2022, 3:00 PM. In person at Kent Taylor Civic Hall 200 NE 2nd St and online via Zoom. Zoom Online Meeting ID: 859 9565 0539, Meeting Password: 661305

Hearing continued to December 8, 2022, 4;00 PM. In person at Kent Taylor Civic Hall 200 NE 2nd St and online via Zoom. Zoom Online Meeting ID: 892 5565 1124, Meeting Password: 257277

Attachments: (Located at <u>Gwendolyn Hotel (HL 6-22, HL 7-22, HL 8-22, and DDR 2-22) - 609, 611 and 619 NE Third Street</u> <u>McMinnville Oregon</u> and on file with the Planning Department)

Hearing continued to January 5, 2023, 4;00 PM. In person at Kent Taylor Civic Hall 200 NE 2nd St and online via Zoom. Zoom Online Meeting ID: 831 7965 5545, Meeting Password: 725658

- **PROCEDURE:** An application for a Certificate of Approval for Demolition is processed in accordance with the procedures in Section 17.65.040 17.65.050 of the McMinnville Municipal Code and Oregon Administrative Rule 660-203-0200 (8)(a).
- **CRITERIA:** The applicable criteria for a Certificate of Approval for Demolition are specified in Section 17.65.040 and 17.65.050 of the McMinnville Municipal Code. In addition, since this is a structure listed as part of a historic district on the National Register of Historic Places, Oregon Administrative Rule 660-203-0200(8)(a) is applicable. In addition, the goals, policies, and proposals in Volume II of the Comprehensive Plan are to be applied to all land use decisions as criteria for approval, denial, or modification of the proposed request. Goals and policies are mandated; all land use decisions must conform to the applicable goals and policies of Volume II. "Proposals" specified in Volume II are not mandated, but are to be undertaken in relation to all applicable land use requests.
- APPEAL: As specified in Section 17.59.030(E) of the McMinnville Municipal Code, the Historic Landmarks Committee's decision may be appealed to the Planning Commission within fifteen (15) days of the date written notice of decision is mailed. The City's final decision is subject to a 120 day processing timeline, including resolution of any local appeal. The 120-day deadline is January 5, 2023. Per an email dated September 29, 2022 from Garrett H. Stephenson, the applicant requested a 70-day extension to the 120 day decision deadline. The 190-day deadline is March 16, 2023. Per an email dated December 1, 2022 from Garrett H. Stephenson, the applicant requested an additional 30-day extension for a total of 100 days added to the 120 day decision deadline. The 220 day deadline is April 15, 2023.
- **COMMENTS:** This matter was referred to the following public agencies for comment: McMinnville Fire Department, Police Department, Engineering Department, Building Department, Parks Department, City Manager, and City Attorney; McMinnville Water and Light; McMinnville School District No. 40; Yamhill County Public Works; Yamhill County Planning Department; Frontier Communications; Comcast; Northwest Natural Gas; Oregon Department of Transportation; and State Historic Preservation Office. Their comments are provided in this document.

Based on the findings and conclusionary findings, the Historic Landmarks Committee finds the applicable criteria are **SATISFIED / NOT SATISFIED** and **APPROVES / APPROVES WITH CONDITIONS / DENIES** the Certification of Approval for the demolition of the Historic Resource at 609 NE Third Street. (HL 6-22).

Attachments: (Located at <u>Gwendolyn Hotel (HL 6-22, HL 7-22, HL 8-22, and DDR 2-22) - 609, 611 and 619 NE Third Street</u>] <u>McMinnville Oregon</u> and on file with the Planning Department)

Historic Landmarks Committee:	Date:
John Mead, Chair	
Planning Department:	Date:
Heather Richards, Community Development Director	

Attachments: (Located at <u>Gwendolyn Hotel (HL 6-22, HL 7-22, HL 8-22, and DDR 2-22) - 609, 611 and 619 NE Third Street |</u> <u>McMinnville Oregon</u> and on file with the Planning Department)

The applicant has provided information in their application narrative and findings regarding the history of the subject site(s) and the request(s) under consideration. Staff has found the information provided to accurately reflect the current land use request, and excerpted portions are provided below to give context to the request, in addition to the City's findings.

Proposed Project

Below is an excerpt from the application describing the proposed improvement program. The applicant would like to demolish the structures at 609, 611 and 619 NE Third Street and redevelop the property with a mixed-use hotel project that includes ground floor commercial amenities and dedicated underground parking for the project.

Within the last year, the properties at 609, 611, and 619 NE 3rd Street were listed for sale by the Bladine family and Wild Haven LLC. After analyzing the opportunity and studying both the history and potential of downtown McMinnville, the applicant saw an opportunity to greatly enhance both the economic and experiential vitality of 3rd Street.

McMinnville is in an early stage of responding to its goal of being the Willamette Valley's leader in hospitality and place-based tourism. The most recent renovation and redevelopment on the south side of 3rd Street, with new lodging, dining, and wine tasting, has been encouraging. However, the same opportunity for renovation for hospitality, commercial, and retail uses is not available to the subject buildings. As noted in the structural analysis included as Appendix C, changing the occupancy of these buildings from office to commercial, retail, or hospitality is likely to trigger significant seismic upgrades.

The applicant has indicated that this cost to fully renovate the buildings would be approximately \$12,025,000 inclusive of land cost, soft costs, and hard costs. Tenant improvements would cost an additional \$35 per sq. ft, for a total project cost of \$12,806,200. The achievable rents would be \$25 per sq. ft., with approximately 22,320 sq. ft. of rentable area, or \$558,000 effective gross income per year. Operating expenses are assumed at 38 percent of gross income, along with mortgage loan interest. The net operating income (NOI) including debt service would be (\$111,861) a year, or a loss of \$111,861 each year.

In this scenario, it would take the project approximately 40 years to recoup the initial rehabilitation cost and start making a profit. This would be unable to receive funding from a bank or investor and therefore is highly unlikely, if not impossible.

The proposal is to replace the three underutilized buildings at 609, 611, and 619 NE 3rd Street with a 90-95 room boutique hotel. The ground floor will include the hotel lobby, a signature restaurant at the corner of 3rd and Ford streets, with seasonal sidewalk dining, and small retail shop(s). The entire rooftop will be a mix of public uses, anchored by a small restaurant/bar opening onto a large terrace of seating and raised-bed landscaping. Though parking is not required in this location, a below-grade parking garage accommodating 68 (reduced to 67 parking spaces per supplemental materials provided on November 4, 2022) parking stalls is proposed. The garage ramp will be at the north end of the property, mid-block on Ford Street, to avoid interrupting the 3rd Street pedestrian experience.

(Application Narrative, page 3)

Attachments: (Located at <u>Gwendolyn Hotel (HL 6-22, HL 7-22, HL 8-22, and DDR 2-22) - 609, 611 and 619 NE Third Street</u> <u>McMinnville Oregon</u> and on file with the Planning Department)

Subject Property & Request

The subject property is located at 609 NE Third Street. The property is identified as Tax Lot 4500, Section 21BC, T. 4 S., R. 4 W., W.M. See Vicinity Map (Figure 1) below, which identifies the approximate location of the building in question.

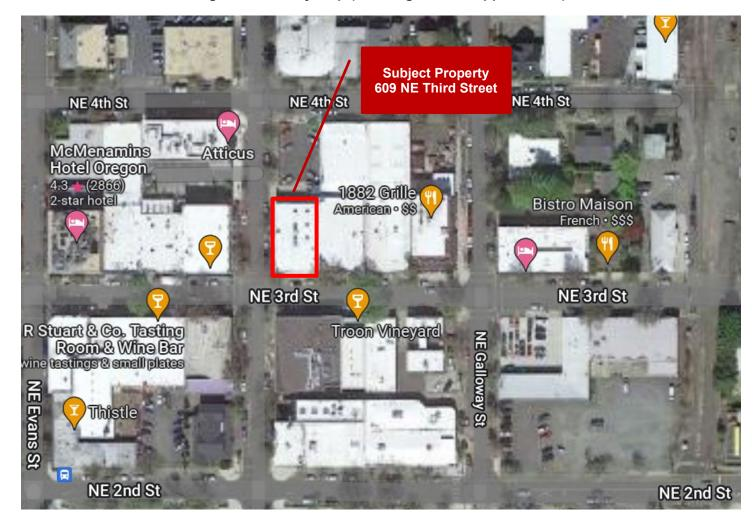


Figure 1. Vicinity Map (Building Outline Approximate)

The existing building on the subject property is listed as a Primary Significant Contributing property in the McMinnville Downtown Historic District on the National Register of Historic Places. See McMinnville Downtown Historic District Map (Figure 2) and Description of 609 NE Third Street in the McMinnville Downtown Historic District National Register of Historic Places Nomination (Figure 3) below.

Attachments: (Located at <u>Gwendolyn Hotel (HL 6-22, HL 7-22, HL 8-22, and DDR 2-22) - 609, 611 and 619 NE Third Street</u> <u>McMinnville Oregon</u> and on file with the Planning Department)

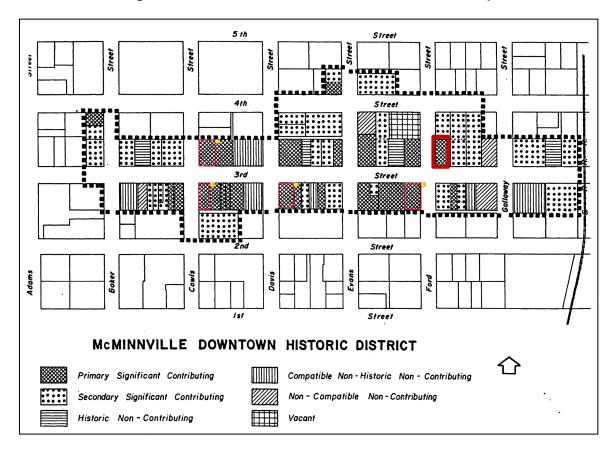


Figure 2. McMinnville Downtown Historic District Map

Attachments: (Located at <u>Gwendolyn Hotel (HL 6-22, HL 7-22, HL 8-22, and DDR 2-22) - 609, 611 and 619 NE Third Street |</u> <u>McMinnville Oregon</u> and on file with the Planning Department)

Figure 3. Description of 228 East Third Street in the McMinnville Downtown Historic District National Register of Historic Places Nomination (Section 7, Page 23-24) (1987)

30 ADDRESS: 609 East Third Street CLASSIFICATION: Primary Significant Contributing OWNER: Frances Fenton et al 5 E. 5th Street McMinnville, Oregon 97128 ASSESSOR MAP: 4421 BC TAX LOT: 4500 PLAT: Rowland's Addition LOT: 5 BLOCK: 7 YEAR BUILT: 1904 STYLE: Commercial ALTERATIONS: 1933, 1950's (moderate) USE: Commercial

DESCRIPTION: This rectangular two-story stuccoed corner building has a flat roof with a raised stucco cornice line. The second floor consists of three bays on Third Street. The two eastern bays contain paired wood sash windows each with three vertical lights. The bay at the western end contains a series of three wood windows with three vertical lights. Each bay is recessed approximately four inches and each window is recessed another four inches and has a projecting stuccoed sill. The second floor windows on the west facade are identical in type to those on the Third Street facade but occur in a different configuration. This facade has four bays and the window series from north to south is three, two, one, one. A stuccoed beltcourse divides the stories. Two piers on the Third Street facade remain intact (one has been removed). The east end of the Third Street ground floor facade contains an intact storefront one bay wide with an original wood frame plate glass window with a six light transom and stuccoed sill and bulkhead. The west end of the Third Street facade has been cut away across two bays and the entrance recessed two bays towards the north. An entrance was installed which faces west and has a wood sash glass and transomed entrance and storefront window. A wood storefront was also installed facing south which has several openings. The south end of the west facade is also cut away and the bay is divided by the addition of a new pier. The three remaining bays on this facade are divided by piers which extend from the cornice through to the ground. Next to the cut away bay (north) is an original wooden storefront window with a four-light transom and stucco bulkheads and sills. The next bay to the north contains a five-light transom and plate glass window divided into three vertical lights. The far north bay contains a wooden garage door.

This building was constructed for Frank W. Fenton, a prominent McMinnville attorney, whose photograph still appears upstairs. A photograph dating from 1904 shows the building has exposed brickwork and a double row of dentils above the windows. The present cutaway portion was an enclosed storefront.

Prior to the 1920's, Tony Christianson and Russell Turner had a battery shop in the building. Dick Wilson and Charles Newman ran a Plymouth agency in the building in the 1920's. Odell's Garage moved to this location in 1933.

Attachments: (Located at <u>Gwendolyn Hotel (HL 6-22, HL 7-22, HL 8-22, and DDR 2-22) - 609, 611 and 619 NE Third Street |</u> <u>McMinnville Oregon</u> and on file with the Planning Department)

Attachment 1: Application and Attachments (Provided August 9, 2022) Supplemental Materials (Provided November 4, 2022) Supplemental Materials (Provided December 15, 2022, and December 19, 2022) Attachment 2: Department/Agency Comments The existing building on the subject property is listed on the McMinnville Historic Resources Inventory as a "Significant" resource (resource number B865). *Please see "Statement of Historical Significance and Description of the Property", Figure 4 below.*

Figure 4. Statement of Historical Significance and Description of the Property, Historic Resources Survey, City of McMinnville, Yamhill County, Oregon (1983)

This is a stucco-covered square brick building of two stories facing south and situated on a corner. The entire southwest portion of the ground floor is cutaway to accommodate automobiles and gasoline pumps. The roof is flat and only a simple ledge articulates the cornice line. Fixed inset windows of three vertical lights and set-in panels course the second story. Windows on the ground level are large fixed triple lights with multi-lighted transoms.

The building was erected by prominent lawyer Frank W. Fenton whose name still appears on a door upstairs. A photograph from 1904 shows the building's exposed brickwork and double row of dentils above the windows. The present cutaway portion was an enclosed storefront.

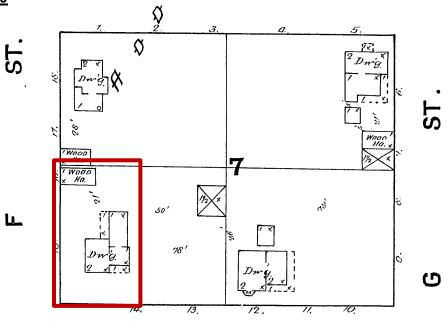
Tony Christianson and Russell Turner had a battery shop in the building prior to the 1920's; during the 1920's Dick Wilson and Charles Newman ran a Plymouth agency in the building. Odell's, who had been in business across the street since 1924, move to this location in1933.

The property originally started off as a dwelling, prior to 1889, and between 1902 and 1912 it was redeveloped into an automobile garage and dealership. Then between 1928 and 1948 it was modified at the corner of Ford and Third Street to accommodate gas pumps. *Please see Figure 5, Series of Sanborn Maps below.*

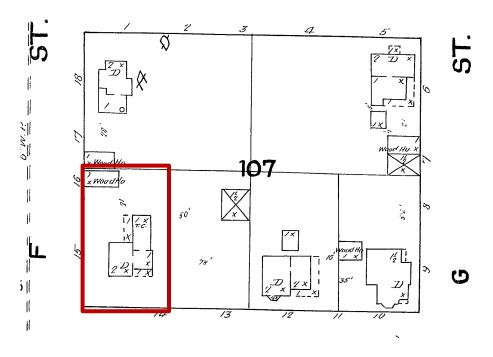
Attachments: (Located at <u>Gwendolyn Hotel (HL 6-22, HL 7-22, HL 8-22, and DDR 2-22) - 609, 611 and 619 NE Third Street |</u> <u>McMinnville Oregon</u> and on file with the Planning Department)

Figure 5. Series of Sanborn Maps

Sanborn Map, 1889



Sanborn Map, 1892



Attachments: (Located at <u>Gwendolyn Hotel (HL 6-22, HL 7-22, HL 8-22, and DDR 2-22) - 609, 611 and 619 NE Third Street |</u> <u>McMinnville Oregon</u> and on file with the Planning Department)

 Attachment 1:
 Application and Attachments (Provided August 9, 2022)

 Supplemental Materials (Provided November 4, 2022)

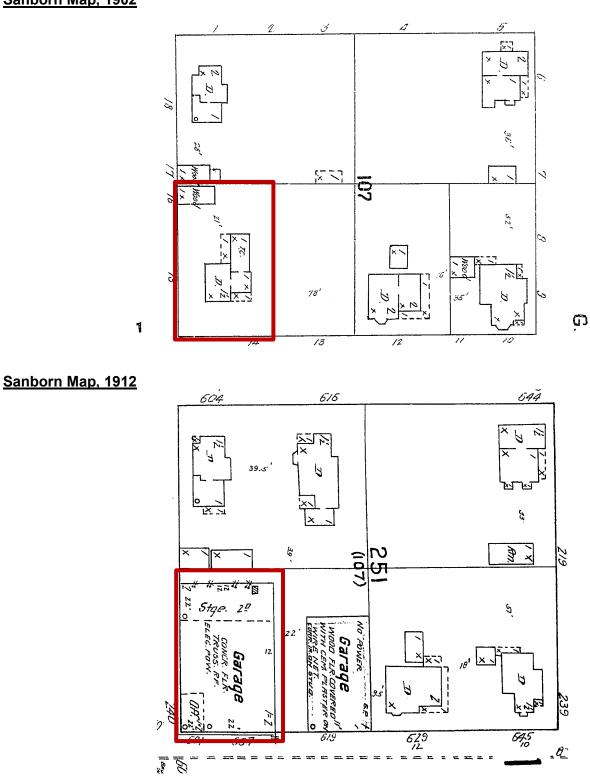
 Supplemental Materials (Provided December 15, 2022, and December 19, 2022)

 Attachment 2:
 Department/Agency Comments

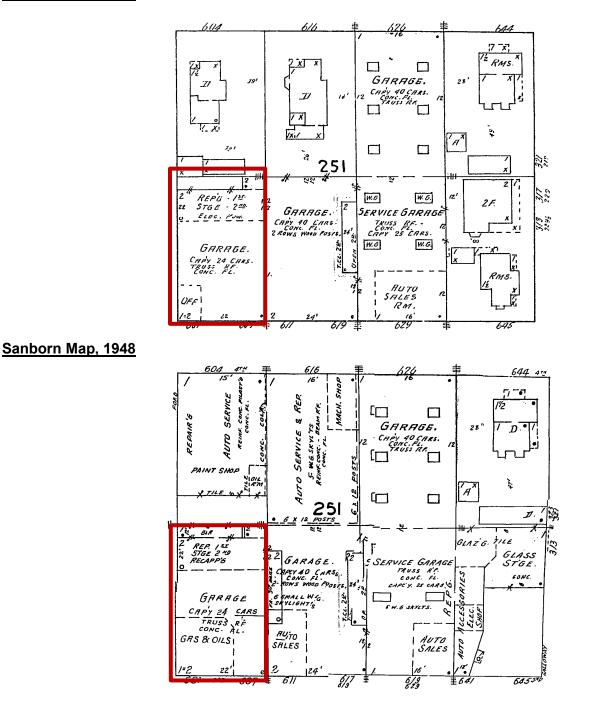
 Attachment 2:
 Department/Agency Comments

Attachment 3: Public Testimony

Sanborn Map, 1902



Attachments: (Located at <u>Gwendolyn Hotel (HL 6-22, HL 7-22, HL 8-22, and DDR 2-22) - 609, 611 and 619 NE Third Street</u> <u>McMinnville Oregon</u> and on file with the Planning Department)



Architecturally the subject property has changed overtime to accommodate the new uses on the property. *Please see Series of Photos, Figure 6 below.*


Attachments: (Located at <u>Gwendolyn Hotel (HL 6-22, HL 7-22, HL 8-22, and DDR 2-22) - 609, 611 and 619 NE Third Street</u> <u>McMinnville Oregon</u> and on file with the Planning Department)

Figure 6, Series of Photos Over Time

Circa 1904, A historic photo provided by the Yamhill County Historical Society shows the original brick building with storefronts on the ground floor.



1940 Photo of 609 NE Third Street showing modified corner storefront for the gas pumps. (Yamhill County News Register)



Attachments: (Located at <u>Gwendolyn Hotel (HL 6-22, HL 7-22, HL 8-22, and DDR 2-22) - 609, 611 and 619 NE Third Street</u> <u>McMinnville Oregon</u> and on file with the Planning Department)

1983 photo of the property shows the modified corner storefront for the gas pumps, the removal of the brick corbeling on the second floor and the stucco veneer that was applied all over., (Historic Resources Survey, City of McMinnville, Yamhill County, Oregon)



2018, Photo of 609 NE Third Street, shows the modified corner storefront filled in with a street facing storefront.



Attachments: (Located at <u>Gwendolyn Hotel (HL 6-22, HL 7-22, HL 8-22, and DDR 2-22) - 609, 611 and 619 NE Third Street</u> <u>McMinnville Oregon</u> and on file with the Planning Department)

Background

The property was originally surveyed in 1983 and 1984, which are the dates that the "Statement of Historical Significance and Property Description" were drafted and included on the Historic Resources Inventory sheet (resource number (B865) for the subject property. This survey work led to the inclusion of the property on the Historic Resources Inventory, and the Historic Resources Inventory was adopted by the McMinnville City Council on April 14, 1987 by Ordinance 4401. The Historic Resources Inventory has since been incorporated into the McMinnville Municipal Code (MMC) through its adoption and reference in MMC Section 17.65.030(A).

The McMinnville Downtown Historic District was entered in the National Register of Historic Places on September 14, 1987.

Summary of Criteria & Issues

The application (HL 6-22) is subject to Certificate of Approval for Demolition review criteria in Section 17.65.050 of the Zoning Ordinance and Oregon Administrative Rule 660-203-0200 (Section 8(a)). The goals and policies in Volume II of the Comprehensive Plan are also independent approval criteria for all land use decisions.

Oregon Administrative Rule 660-203-0200 (Section 8(a)) states that:

- (8) National Register Resources are significant historic resources. For these resources, local governments are not required to follow the process described in OAR 660-023-0030 through 660-023-0050 or sections (4) through (6). Instead, a local government:
 - (a) Must protect National Register Resources, regardless of whether the resources are designated in the local plan or land use regulations, by review of demolition or relocation that includes, at minimum, a public hearing process that results in approval, approval with conditions, or denial and considers the following factors: condition, historic integrity, age, historic significance, value to the community, economic consequences, design or construction rarity, and consistency with and consideration of other policy objectives in the acknowledged comprehensive plan. Local jurisdictions may exclude accessory structures and noncontributing resources within a National Register nomination;

Section 17.65.050 of the McMinnville Zoning Ordinance state that:

<u>17.65.050</u> <u>Demolition, Moving, or New Construction</u>. The property owner shall submit an application for a Certificate of Approval for the demolition or moving of a historic resource, or any resource that is listed on the National Register for Historic Places, or for new construction on historical sites on which no structure exists. Applications shall be submitted to the Planning Department for initial review for completeness as stated in Section 17.72.040 of the McMinnville Zoning Ordinance. The Historic Landmarks Committee shall meet within thirty (30) days of the date the application was deemed complete by the Planning Department to review the request. A failure to review within thirty (30) days shall be considered as an approval of the application.

- A. The Historic Landmarks Committee may approve, approve with conditions, or deny the application.
- B. The Historic Landmarks Committee shall base its decision on the following criteria:
 - 1. The City's historic policies set forth in the comprehensive plan and the purpose of this ordinance;
 - 2. The economic use of the historic resource and the reasonableness of the proposed action and their relationship to the historic resource preservation or renovation;
 - 3. The value and significance of the historic resource;
 - 4. The physical condition of the historic resource;

Attachments: (Located at <u>Gwendolyn Hotel (HL 6-22, HL 7-22, HL 8-22, and DDR 2-22) - 609, 611 and 619 NE Third Street</u> <u>McMinnville Oregon</u> and on file with the Planning Department)

Attachment 1:Application and Attachments (Provided August 9, 2022)
Supplemental Materials (Provided November 4, 2022)
Supplemental Materials (Provided December 15, 2022, and December 19, 2022)Attachment 2:Department/Agency Comments
Attachment 3:Public Testimony

- 5. Whether the historic resource constitutes a hazard to the safety of the public or its occupants;
- 6. Whether the historic resource is a deterrent to an improvement program of substantial benefit to the City which overrides the public interest in its preservation;
- 7. Whether retention of the historic resource would cause financial hardship to the owner not outweighed by the public interest in the resource's preservation; and
- 8. Whether retention of the historic resource would be in the best interests of a majority of the citizens of the City, as determined by the Historic Landmarks Committee, and, if not, whether the historic resource may be preserved by an alternative means such as through photography, item removal, written description, measured drawings, sound retention or other means of limited or special preservation.
- C. If the structure for which a demolition permit request has been filed has been damaged in excess of seventy percent (70%) of its assessed value due to fire, flood, wind, or other natural disaster, the Planning Director may approve the application without processing the request through the Historic Landmarks Committee.
- D. The Historic Landmarks Committee shall hold a public hearing to consider applications for the demolition or moving of any resource listed on National Register consistent with the procedures in Section 17.72.120 of the McMinnville Zoning Ordinance.
- E. Any approval may be conditioned by the Planning Director or the Historic Landmarks Committee to secure interior and/or exterior documentation of the resource prior to the proposed action. Required documentation shall consist of no less than twenty (20) black and white photographs with negatives or twenty (20) color slide photographs. The Historic Landmarks Committee may require documentation in another format or medium that is more suitable for the historic resource in question and the technology available at the time. Any approval may also be conditioned to preserve site landscaping such as individual plants or trees or to preserve selected architectural features such as doors, windows, brackets, mouldings or other details.
- F. If any proposed new construction is located in the downtown core as defined by Section 17.59.020 (A) of the McMinnville Zoning Ordinance, the new construction shall also comply with the requirements of Chapter 17.59 (Downtown Design Standards and Guidelines).

The applicant has provided findings to support the request for a Certificate of Approval for Demolition. These will be discussed in detail in Section VII (Conclusionary Findings) below.

II. CONDITIONS: (If the Historic Landmarks Committee elects to approve the application, these conditions of approval will apply.)

- 1. The Certificate of Approval for Demolition of 609 NE Third Street is contingent upon a replacement project that meets all of the city's local regulations, state regulations, and federal regulations, including DEQ requirements, directions and guidance related to any DEQ LUST case contained in a Contaminated Media Management Plan (CMMP) or instrument such as an Easement and Equitable Servitudes. A demolition permit will not be issued until that has been established. The penalty for demolition without a permit will be equal to the real market value of the most recent assessor's statement for both the structure and the land paid to the City's Historic Preservation Fund. This will be assessed annually until the property is successfully redeveloped. (OAR 660-023-0200(8)(a))
- 2. 609 NE Third Street, McMinnville Historic Resource Inventory B865 will be automatically removed from the McMinnville Historic Resource Inventory when the extant structure on the subject property is demolished. (OAR 660-023-0200(9))
- 3. The applicant must demonstrate how construction activities regarding known pollutants residing under the structures onsite will not negatively affect development onsite, and not negatively affect the adjoining properties, including the city's right of ways. (Comprehensive Plan Policy 2.00)

Attachments: (Located at <u>Gwendolyn Hotel (HL 6-22, HL 7-22, HL 8-22, and DDR 2-22) - 609, 611 and 619 NE Third Street</u>] <u>McMinnville Oregon</u> and on file with the Planning Department)

- 4. The Applicant must demonstrate that its onsite excavation and building demolition activities do not degrade water quality in the area of the site, adjoining properties, the LUST site, the City's Right of Way and downstream users and properties. (Comprehensive Plan Policy 8.00)
- 5. The Applicant must demonstrate compliance with the Department of Environmental Quality and other appropriate agencies that its onsite excavation and building demolition activities do not degrade water quality in the area of the site, adjoining properties, the LUST site, the City's Right of Way and downstream users and properties. (Comprehensive Plan Policy 10.00)
- 6. The applicant shall evaluate the existing sanitary sewer system onsite for defects that allow inflow and infiltration (I&I) of rainwater into the sanitary sewer system. The city has an aggressive I&I program that specifically targets aging sewer laterals. Prior to the issuance of a building permit, the applicant shall revise the plans to show that the existing sewer laterals that serve the buildings, will be video inspected and any defects found in the lateral, will be repaired or replaced. Contact the City Engineering Department for further information and assistance. (Comprehensive Plan Policy #25.00)
- 7. Prior to submittal for a building demolition permit provide Engineering with detailed demolition plans for review and approval. (Comprehensive Plan Policy #25.00)
- 8. The Applicant shall demonstrate its design and construction methods will avoid, and then minimize negative impacts related to water and air quality given the onsite and off-site hazards caused by the known hazardous spills associated with the site. (Comprehensive Plan Policy #132.46.00)
- 9. The Applicant shall demonstrate that storm water collection, detention, and drainage is constructed and maintained to restrict negative consequences and minimize adverse effects from the known underground pollution onsite and off-site areas caused by the owner of the site. (Comprehensive Plan Policy #142.00)
- 10. The Applicant shall demonstrate how it will comply with all federal, state and local water and wastewater quality standards, given the DEQ LUST case regarding a hazardous gasoline spill on the site and the deficiencies noted in the Record. (Comprehensive Plan Policy 151.00)
- 11. Prior to the approval of a demolition permit, the applicant will commission a study on what needs to happen in McMinnville relative to market costs to achieve the community value of historic property rehabilitation/restoration with low lease rates to support local businesses. (McMinnville Municipal Code, 17.65.010(B))
- 12. The replacement project must not only meet the minimum standards of Section 17.59, Downtown Design Guidelines, McMinnville Municipal Code, but it must enhance the overall historic sense of place of downtown McMinnville by replicating the form and design of the building stock on Third Street. (McMinnville Municipal Code 17.65.010(D))
- 13. The demolition of the historic resource will be delayed for one hundred twenty (120) days in the interest of exploring reasonable alternatives that include preservation of the buildings and a fair market sale for the property owner. The property will be posted with the pending demolition during the delay period to

Attachments: (Located at <u>Gwendolyn Hotel (HL 6-22, HL 7-22, HL 8-22, and DDR 2-22) - 609, 611 and 619 NE Third Street</u> <u>McMinnville Oregon</u> and on file with the Planning Department)

seek community engagement about reasonable alternatives. (McMinnville Municipal Code 17.65.050(B)(7))

- 14. Prior to demolition the applicant will allow the Yamhill County Historical Society to photo document the building and scavenge any historical artifact associated with the building for preservation as part of their collection. (McMinnville Municipal Code 17.65.050(B)(8))
- 15. Prior to demolition the applicant will provide the City with an archaeological plan describing how the applicant will undertake demolition and excavation with a sensitivity to the potentiality of archaeological resources and if any archaeological resources are discovered how they will be documented and preserved. (McMinnville Municipal Code 17.65.050(B)(8))

III. ATTACHMENTS:

HL 6-22 Application and Attachments

Original Submittal (August 9, 2022)

- Application Form
- Application Narrative
- Project Structural Analysis
- Project Site Plan and Concept Drawings
- Traffic Impact Analysis
- Memorandum
- Neighborhood Meeting Materials

Supplemental Submittal (November 4, 2022)

- Approvability Memorandum
- Structural Report
- Historic Resources Assessment
- Contaminated Media Management Plan (October 13, 2022)
- MAC Lease Rates
- 609 NE Third Street Tax Statement
- Third Party Contractor Assessment
- Historic Preservation Incentives Memorandum
- Economic Report
- Architectural Plans
- Traffic Impact Analysis Addendum

Supplemental Submittal (December 15, 2022)

- Letter to City with Additional Findings
- Exhibit 1, Historic Resources Assessment, Architectural Resource Group, November 2022
- Exhibit 2, Existing Building Structural Summary, HHPR, November 6, 2022
- Exhibit 3, Documentation of Existing Building Structures, HHPR, July 29, 2022
- Exhibit 4, Contaminated Media Management Plan (Draft)

Attachments: (Located at <u>Gwendolyn Hotel (HL 6-22, HL 7-22, HL 8-22, and DDR 2-22) - 609, 611 and 619 NE Third Street</u> <u>McMinnville Oregon</u> and on file with the Planning Department)

- Exhibit 5, Economic Value of Structures in Downtown McMinnville, Oregon, Johnson Economics, November 2, 2022
- Exhibit 6, Construction Cost Estimate and Financial Model for Re-Use of Historic Buildings, Hugh Construction, November 2022
- Exhibit 7, McMinnville Lease rates, 609, 611 and 619 NE Third, McMinnville, Phillip Higgins, November 2, 2022
- Exhibit 8, Memorandum Regarding Historic Preservation Incentives, Otak, October 31, 2022.
- Exhibit 9, 2022 Tax Statements
- Exhibit 10, The Gwendolyn Financial Pro-Forma, December 15, 2022
- Department/Agency Comments
- Public Testimony

IV. COMMENTS:

Agency Comments

This matter was referred to the following public agencies for comment: McMinnville Fire Department, Police Department, Parks and Recreation Department, Engineering and Building Departments, City Manager, and City Attorney, McMinnville School District No. 40, McMinnville Water and Light, Yamhill County Public Works, Yamhill County Planning Department, Recology Western Oregon, Frontier Communications, Comcast, Northwest Natural Gas, Oregon Department of Transportation and Oregon State Historic Preservation Office. The following comments were received:

McMinnville Engineering Department

TRANSPORTATION

Comments and/or conditions of approval related to transportation include:

- ADA Sidewalk and Driveway Standards are now being applied to all new construction and remodels. These standards are intended to meet the current ADA Standards as shown in the "PROWAG" Design Guidelines. The standards can be found at the following webpage: https://www.access-board.gov/files/prowag/PROW-SUP-SNPRM-2013.pdf prior to final occupancy, the applicant shall construct new driveways and sidewalks in the right-of way that conform to these standards.
- Study shows that queue lengths exceed storage length at the eastbound thru and westbound all of 2nd St at Baker St. Queue lengths also exceed storage lengths at the westbound thru and southbound left at the intersection of Johnson St/Lafayette St & 3rd St.

SANITARY SEWER

Comments and/or conditions of approval related to sanitary sewer service include:

1. The applicant shall evaluate the existing sanitary sewer system onsite for defects that allow inflow and infiltration (I&I) of rain water into the sanitary sewer system. The city has an aggressive I&I program that specifically targets aging sewer laterals. Prior to the issuance of a

Attachments: (Located at <u>Gwendolyn Hotel (HL 6-22, HL 7-22, HL 8-22, and DDR 2-22) - 609, 611 and 619 NE Third Street |</u> <u>McMinnville Oregon</u> and on file with the Planning Department)

building permit, the applicant shall revise the plans to show that the existing sewer laterals that serve the buildings, will be video inspected and any defects found in the lateral, will be repaired or replaced. Contact the City Engineering Department for further information and assistance.

2. Sewer Capacity may be an issue with the change of use of the property, the developer shall enter into an agreement with the City to perform a sewer capacity analysis. The cost of this analysis shall be born by the developer.

MISCELLANEOUS

Additional comments and/or suggested conditions of approval:

- 1. In the narrative, Part 4. B. Chapter 17.54.050 Yards part F. Response (Page 23) 3rd St is listed as a Local Street. It is a Major Collector, please change to reflect the correct street classification.
- 2. Provide detailed plans for the parking structure, email correspondence has been provided by the developers engineer mentioning a possible encroachment into the city right-of-way for the structure of the underground parking. This needs to be reviewed prior to permit issuance.
- 3. Provide details for valet parking so the City can review the location and the size of the parking for approval prior to building permit issuance.
- 4. The engineering department will need to review building permit submittals that show in detail items that could be missing in the applications provided. These reviews will be prior to any issuance of building permits.
- 5. The Contaminated Media Management Plan dated July 20, 2022, is not included in this application. This is a key point of discussion and should be included in the application.
- 6. CPP (Comprehensive Plan Policy): 2.00 "The City of McMinnville shall continue to enforce appropriate development controls on lands with identified building constraints, including, but not limited to, excessive slope, limiting soil characteristics, and natural hazards."
 - a. The Applicant must demonstrate how construction activities regarding known pollutants residing under the structures onsite will not negatively affect development onsite, and not negatively affect the adjoining properties, including the city's right of ways.
- 7. CPP 8.00 "The City of McMinnville shall continue to seek the retention of high water quality standards as defined by federal, state, and local water quality codes, for all the water resources within the planning area."
 - a. The Applicant must demonstrate that its onsite excavation and building demolition activities do not degrade water quality in the area of the site, adjoining properties, the LUST site, the City's Right of Way and downstream users and properties.
- 8. CPP 132.40.05 Conditions of Approval–In accordance with the City's TSP and capital improvements plan (CIP), and based on the level of impact generated by a proposed development, conditions of approval applicable to a development application should include:
 - a. Improvement of on-site transportation facilities,

Attachments: (Located at <u>Gwendolyn Hotel (HL 6-22, HL 7-22, HL 8-22, and DDR 2-22) - 609, 611 and 619 NE Third Street</u> <u>McMinnville Oregon</u> and on file with the Planning Department)

- b. Improvement of off-site transportation facilities (as conditions of development approval), including those that create safety concerns, or those that increase a facility's operations beyond the City's mobility standards.
- 9. The Applicant shall demonstrate its demolition, excavation and onsite construction activities do not create safety concerns related to the DEQ LUST matter and its site and known polluted soil and water. Additionally, the Applicant shall demonstrate how its demolition and construction activities will improve the use of the city's off-site transportation facility, including but not limited to underground facility uses.
- 10. CPP 132.46.00 Low impact street design, construction, and maintenance methods should be used first to avoid, and second to minimize, negative impacts related to water quality, air quality, and noise in neighborhoods. (Ord. 4922, February 23, 2010).
 - a. The Applicant shall demonstrate its design and construction methods will avoid, and then minimize negative impacts related to water and air quality given the onsite and off-site hazards caused by the known hazardous spills associated with the site.
- 11. CPP 142.00 The City of McMinnville shall insure that adequate storm water drainage is provided in urban developments through review and approval of storm drainage systems, and through requirements for connection to the municipal storm drainage system, or to natural drainage ways, where required.
 - a. The Applicant shall demonstrate that storm water collection, detention, and drainage is constructed and maintained to restrict negative consequences and minimize adverse effects from the known underground pollution onsite and off-site areas caused by the owner of the site.
- 12. CPP 151.00 The City of McMinnville shall evaluate major land use decisions, including but not limited to urban growth boundary, comprehensive plan amendment, zone changes, and subdivisions using the criteria outlined below:
 - a. Federal, state, and local water and waste water quality standards can be adhered to.
 - b. The Applicant shall demonstrate how it will comply with all federal, state and local water and wastewater quality standards, given the DEQ LUST case regarding a hazardous gasoline spill on the site and the deficiencies noted in the Record.

McMinnville Building Department

No building code concerns. Analysis of IEBC appears to be accurate and based on Oregon adopted code.

McMinnville Water and Light

Water: Please contact MW&L to turn off water meters and disconnect customer side of the meter -A16972894, C47575190 & A16972900 prior to demolition of property.

Attachments: (Located at Gwendolyn Hotel (HL 6-22, HL 7-22, HL 8-22, and DDR 2-22) - 609, 611 and 619 NE Third Street *McMinnville* Oregon and on file with the Planning Department)

Attachment 1: Application and Attachments (Provided August 9, 2022) Supplemental Materials (Provided November 4, 2022) Supplemental Materials (Provided December 15, 2022, and December 19, 2022) Attachment 2: Department/Agency Comments

Power: Please contact MW&L to coordinate the removal of existing electric services prior to demolition. The Bindery Event space does not appear to have a dedicated electric service. There will need to be a provision for re-serving the Bindery Event Space with electricity during demolition.

Public Comments

Notice of this request was mailed to property owners located within 300 feet of the subject site on September 8, 2022, and notice of the public hearing was published in the News Register on Tuesday, September 20, 2022 and Friday, September 23, 2022. The following testimony has been received by the Planning Department.

- Email from Kira Barsotti, 09.16.22
- Email from Shanna Dixon, 09.16.22
- Email from Marianne Mills, 09.18.22
- Email from Megan McCrossin, 09.18.22
- Email from Courtney Cunningham, 09.20.22
- Email from Jordan Robinson, 09.20.22
- Email from Phyllice Bradner, 09.20.22
- Email from Victoria Anderson, 09.20.22
- Letter from Marilyn Kosel, 09.20.22
- Letter from Patti Webb, 09.20.22
- Email from Sylla McClellan, 09.21.22
- Email from Meg and Zach Hixson, 09.22.22
- Email from Sharon Julin, 09.25.22
- Email from Daniel Kiser, 09.27.22
- Letter from Carol Dinger, 09.28.22
- Letter from Carol Paddock, 09.28.22
- Letter from Katherine Huit, 09.28.22
- Letter from Jeb Bladine, 09.28.22
- Letter from Practice Hospitality, 09.28.22
- Email from Kellie Peterson, 09.28.22
- Letter from JP and Ames Bierly, 09.28.22
- Memo from Nathan Cooprider, 09.28.22
- Email from Elizabeth Goings, 09.29.22
- Email from Abigail Neilan, 09.29.22
- Letter from Ilsa Perse, 09.29.22
- Email from The Scott Family, 09.29.22
- Email from Mandee Tatum, 10.05.22
- Email from Crystal55dreams, 10.25.22
- Email from Peter and Linda Enticknap, 11.22.22
- Letter from Karen Saxberg, 11.17,22
- Letter from Jeb Bladine, 11.29.22
- Letter from Nathan Cooprider, 11.29.22
- Letter from Ernie Munch, 11.30.22
- Letter from Marilyn Kosel, 11.30.22

Attachments: (Located at <u>Gwendolyn Hotel (HL 6-22, HL 7-22, HL 8-22, and DDR 2-22) - 609, 611 and 619 NE Third Street |</u> <u>McMinnville Oregon</u> and on file with the Planning Department)

V. FINDINGS OF FACT - PROCEDURAL FINDINGS

- 1. The applicant, Mark Vuong, on behalf of HD McMinnville LLC submitted the Certificate of Approval application (HL 6-22) on August 9, 2022.
- 2. The application was deemed complete on September 7, 2022. Based on that date, the 120-day land use decision time limit expires on January 5, 2023.
- 3. Notice of the application was referred to the following public agencies for comment in accordance with Section 17.72.120 of the Zoning Ordinance: McMinnville Fire Department, Police Department, Parks and Recreation Department, Engineering and Building Departments, City Manager, and City Attorney, McMinnville School District No. 40, McMinnville Water and Light, Yamhill County Public Works, Yamhill County Planning Department, Recology Western Oregon, Frontier Communications, Comcast, Northwest Natural Gas, Oregon Department of Transportation and the Oregon State Historic Preservation Office on September 7, 2022.

Comments received from agencies are addressed in the Decision Document.

- 4. Notice of the application and the September 29, 2022, Historic Landmarks Committee public hearing was mailed to property owners within 300 feet of the subject property in accordance with Section 17.65.070(C) of the Zoning Ordinance on Thursday, September 8, 2021.
- 5. A public hearing notice was published in the News Register on Tuesday, September 20, 2022, and Friday, September 23, 2022.
- 6. On September 29, 2022, the Historic Landmarks Committee held a duly noticed public hearing to consider the request.
- 7. At the public hearing on September 29, 2022, the Historic Landmarks Committee chose to continue the public hearing to December 8, 2022. The applicant requested to extend the 120-day decision deadline by 70 days.
- 8. On November 4, 2022, the applicant provided supplemental application materials based on the requests from the Historic Landmarks Committee.
- 9. On December 1, 2022, the applicant requested, with the concurrence of city staff, to continue the public hearing from December 8, 2022, to January 5, 2023, and to extend the 120-day decision deadline by an additional 30 days for a total extension of 100 days.
- 10. On December 8, the Historic Landmarks Committee continued the public hearing to January 5, 2023.
- 11. On December 15, 2022, and December 19, 2022, the applicant provided supplemental materials per the request of city staff.
- 12. On January 5, 2023, the Historic Landmarks Committee hosted a public hearing, closed the public hearing, deliberated, and rendered a decision.

Attachments: (Located at <u>Gwendolyn Hotel (HL 6-22, HL 7-22, HL 8-22, and DDR 2-22) - 609, 611 and 619 NE Third Street</u> <u>McMinnville Oregon</u> and on file with the Planning Department)

VI. FINDINGS OF FACT – GENERAL FINDINGS

- 1. **Location:** 609 NE Third Street. The resource is located at the property that is identified as Tax Lot 4500, Section 21BC, T. 4 S., R. 4 W., W.M.
- 2. **Size:** The subject site and property is approximately 6,000 square feet.
- 3. Comprehensive Plan Map Designation: Commercial
- 4. **Zoning:** C-3, General Commercial
- 5. **Overlay Zones/Special Districts:** Downtown Overlay District, Section 17.59 of the McMinnville Municipal Code.
- 6. **Current Use:** Office

7. Inventoried Significant Resources:

- a. Historic Resources: Historic Resources Inventory Resource Number B865.
- b. **Other:** Primary Significant Contributing resource, McMinnville National Register of Historic Places Downtown Historic District
- 8. **Other Features:** The building is property tight with no setbacks, two stories, unreinforced brick with a stucco finish.
- 9. Utilities:
 - a. **Water:** Water service is available to the subject site.
 - b. Electric: Power service is available to the subject site.
 - c. Sewer: Sanitary sewer service is available to the subject site.
- 10. **Transportation:** The site is located on the northeast corner of Ford Street and Third Street. Third Street is a major collector in the McMinnville Transportation System Plan.

VII. CONCLUSIONARY FINDINGS:

The Conclusionary Findings are the findings regarding consistency with the applicable criteria for the application. The applicable criteria for a Certificate of Approval for Demolition are specified in Section 17.65.050 of the McMinnville Municipal Code and Oregon Administrative Rule, Chapter 660 Division 23: Procedures and Requirements for Complying with Goal 5.

In addition, the goals, policies, and proposals in Volume II of the Comprehensive Plan are to be applied to all land use decisions as criteria for approval, denial, or modification of the proposed request. Goals and policies are mandated; all land use decisions must conform to the applicable goals and policies of Volume II. "Proposals" specified in Volume II are not mandated but are to be undertaken in relation to all applicable land use requests.

Attachments: (Located at <u>Gwendolyn Hotel (HL 6-22, HL 7-22, HL 8-22, and DDR 2-22) - 609, 611 and 619 NE Third Street</u> <u>McMinnville Oregon</u> and on file with the Planning Department)

Compliance with Oregon State Land Use Goals:

OAR Chapter 660, Division 23, Procedures and Requirements for Complying with Goal 5:

(1) For purposes of this rule, the following definitions apply:

- (a) "Demolition" means any act that destroys, removes, or relocates, in whole or part, a significant historic resource such that its historic, cultural, or architectural character and significance is lost. This definition applies directly to local land use decisions regarding a National Register Resource. This definition applies directly to other local land use decisions regarding a historic resource unless the local comprehensive plan or land use regulations contain a different definition.
- (b) "Designation" is a decision by a local government to include a significant resource on the resource list.
- (c) "Historic context statement" is an element of a comprehensive plan that describes the important broad patterns of historical development in a community and its region during a specified time period. It also identifies historic resources that are representative of the important broad patterns of historical development.
- (d) "Historic preservation plan" is an element of a comprehensive plan that contains the local government's goals and policies for historic resource preservation and the processes for creating and amending the program to achieve the goal.
- (e) "Historic resources" are those buildings, structures, objects, sites, or districts that potentially have a significant relationship to events or conditions of the human past.
- (f) "Locally significant historic resource" means a building, structure, object, site, or district deemed by a local government to be a significant resource according to the requirements of this division and criteria in the comprehensive plan.
- (g) "National Register Resource" means buildings, structures, objects, sites, or districts listed in the National Register of Historic Places pursuant to the National Historic Preservation Act of 1966 (PL 89-665; 16 U.S.C. 470).
- (h) "Owner":
 - (A) Means the owner of fee title to the property as shown in the deed records of the county where the property is located; or
 - (B) Means the purchaser under a land sale contract, if there is a recorded land sale contract in force for the property; or
 - (C) Means, if the property is owned by the trustee of a revocable trust, the settlor of a revocable trust, except that when the trust becomes irrevocable only the trustee is the owner; and
 - (D) Does not include individuals, partnerships, corporations or public agencies holding easements or less than fee interests (including leaseholds) of any nature; or
 - (E) Means, for a locally significant historic resource with multiple owners, including a district, a simple majority of owners as defined in (A)-(D).
 - (F) Means, for National Register Resources, the same as defined in 36 CFR 60.3(k).
- (i) "Protect" means to require local government review of applications for demolition, relocation, or major exterior alteration of a historic resource, or to delay approval of, or deny, permits for these actions in order to provide opportunities for continued preservation.
- (j) "Significant historic resource" means a locally significant historic resource or a National Register Resource.
- (2) Relationship of Historic Resource Protection to the Standard Goal 5 Process.
 - (a) Local governments are not required to amend acknowledged plans or land use regulations in order to provide new or amended inventories, resource lists or programs regarding historic resources, except as

Attachments: (Located at <u>Gwendolyn Hotel (HL 6-22, HL 7-22, HL 8-22, and DDR 2-22) - 609, 611 and 619 NE Third Street</u> <u>McMinnville Oregon</u> and on file with the Planning Department)

specified in section (8). Local governments are encouraged to inventory and designate historic resources and must adopt historic preservation regulations to protect significant historic resources.

- (b) The requirements of the standard Goal 5 process in <u>OAR 660-023-0030 (Inventory</u> <u>Process</u>) through <u>660-023-0050 (Programs to Achieve Goal 5</u>), in conjunction with the requirements of this rule, apply when local governments choose to amend acknowledged historic preservation plans and regulations.
- (c) Local governments are not required to apply the ESEE process pursuant to <u>OAR 660-023-0040 (ESEE</u> <u>Decision Process</u>) in order to determine a program to protect historic resources.

APPLICANT'S RESPONSE: None.

FINDING: NOT APPLICABLE.

- (3) Comprehensive Plan Contents. Local comprehensive plans should foster and encourage the preservation, management, and enhancement of significant historic resources within the jurisdiction in a manner conforming with, but not limited by, the provisions of <u>ORS 358.605 (Legislative findings)</u>. In developing local historic preservation programs, local governments should follow the recommendations in the Secretary of the Interior's Standards and Guidelines for Archeology and Historic context statement and adopt a historic preservation plan and a historic preservation ordinance in conjunction with inventorying historic resources.
- (4) Inventorying Historic Resources. When a local government chooses to inventory historic resources, it must do so pursuant to <u>OAR 660-023-0030 (Inventory Process)</u>, this section, and sections
- (5) through (7).Local governments are encouraged to provide opportunities for community-wide participation as part of the inventory process. Local governments are encouraged to complete the inventory in a manner that satisfies the requirements for such studies published by the Oregon State Historic Preservation Office and provide the inventory to that office in a format compatible with the Oregon Historic Sites Database.
- (5) Evaluating and Determining Significance. After a local government completes an inventory of historic resources, it should evaluate which resources on the inventory are significant pursuant to <u>OAR 660-023-0030 (Inventory Process)</u>(4) and this section.
 - (a) The evaluation of significance should be based on the National Register Criteria for Evaluation, historic context statement and historic preservation plan. Criteria may include, but are not limited to, consideration of whether the resource has:
 - (A) Significant association with events that have made a significant contribution to the broad patterns of local, regional, state, or national history;
 - (B) Significant association with the lives of persons significant to local, regional, state, or national history;
 - (C) Distinctive characteristics of a type, period, or method of construction, or represents the work of a master, or possesses high artistic values, or represents a significant and distinguishable entity whose components may lack individual distinction;
 - (D) A high likelihood that, if preserved, would yield information important in prehistory or history; or
 - (E) Relevance within the local historic context and priorities described in the historic preservation plan.
 - (b) Local governments may delegate the determination of locally significant historic resources to a local planning commission or historic resources commission.

Attachments: (Located at <u>Gwendolyn Hotel (HL 6-22, HL 7-22, HL 8-22, and DDR 2-22) - 609, 611 and 619 NE Third Street</u> <u>McMinnville Oregon</u> and on file with the Planning Department)

- (6) Designating Locally Significant Historic Resources. After inventorying and evaluating the significance of historic resources, if a local government chooses to protect a historic resource, it must adopt or amend a resource list (i.e., "designate" such resources) pursuant to <u>OAR 660-023-0030 (Inventory Process)</u>(5) and this section.
 - (a) The resource list must be adopted or amended as a land use decision.
 - (b) Local governments must allow owners of inventoried historic resources to refuse historic resource designation at any time during the designation process in subsection (a) and must not include a site on a resource list if the owner of the property objects to its designation on the public record. A local government is not required to remove a historic resource from an inventory because an owner refuses to consent to designation.
- (7) Historic Resource Protection Ordinances. Local governments must adopt land use regulations to protect locally significant historic resources designated under section (6). This section replaces <u>OAR 660-023-0050</u> <u>(Programs to Achieve Goal 5)</u>. Historic protection ordinances should be consistent with standards and guidelines recommended in the Standards and Guidelines for Archeology and Historic Preservation published by the U.S. Secretary of the Interior, produced by the National Park Service.

APPLICANT'S RESPONSE: None.

FINDING: SATISFIED. The City of McMinnville has an acknowledged Historic Preservation program, including an adopted Historic Preservation Plan as a supplemental document to the McMinnville Comprehensive Plan, Comprehensive Plan policies, an adopted Historic Resources Inventory that is actively maintained, historic resource protection ordinances, and an appointed Historic Landmarks Committee that administers and manages the historic preservation program, and makes quasi-judicial decisions on historic landmarks land-use decisions.

- (8) National Register Resources are significant historic resources. For these resources, local governments are not required to follow the process described in <u>OAR 660-023-0030 (Inventory Process)</u> through <u>660-023-0050 (Programs to Achieve Goal 5)</u> or sections (4) through (6). Instead, a local government:
 - (a) Must protect National Register Resources, regardless of whether the resources are designated in the local plan or land use regulations, by review of demolition or relocation that includes, at minimum, a public hearing process that results in approval, approval with conditions, or denial and considers the following factors: condition, historic integrity, age, historic significance, value to the community, economic consequences, design or construction rarity, and consistency with and consideration of other policy objectives in the acknowledged comprehensive plan. Local jurisdictions may exclude accessory structures and non-contributing resources within a National Register nomination;

APPLICANT'S RESPONSE: For the reasons explained below, consideration of the several factors addressed herein demonstrates that the value of these buildings to the historic character of the Historic District is relatively low, that the buildings' values with their current or similar uses are very limited and likely insufficient to provide for needed repairs, that the buildings cannot be economically seismically-retrofitted in their current configuration to allow for a hospitality or other adaptive re-use, and that the public interest in preserving them is outweighed by the public and private benefits achieved by construction of the proposed Gwendolyn Hotel..

The above provision requires local governments to consider a number of factors when deciding whether to allow demolition of structures that are located within National Historic Districts. However, the obligation

Attachments: (Located at <u>Gwendolyn Hotel (HL 6-22, HL 7-22, HL 8-22, and DDR 2-22) - 609, 611 and 619 NE Third Street</u> <u>McMinnville Oregon</u> and on file with the Planning Department)

of the City is to consider these factors; the applicant is not required to prove that one or all of them are "met" as would be the case with a mandatory criterion begging a "yes or no" question. Frankton Neighborhood Association v. Hood River County, 25 Or LUBA 386, 395 (1993); Von lubken v. Hood River County, 18 Or LUBA 18, 21-22 (1989). No particular balancing of these factors is required, either. The Historic Landmarks Committee ("HLC") can find (I) that these factors have all been considered with respect to the three buildings proposed for demolition and (2) consideration of these factors supports the Applicant's demolition proposal for each building, which are addressed separately, below.

CITY RESPONSE: Oregon Administrative Rule (OAR) 660-023-0200(1)(g) defines districts listed in the National Register of Historic Places as a National Register Resource, therefore this state rule applies to all properties within the McMinnville Downtown Historic District unless the local jurisdiction has excluded non-contributing resources. Per Section 17.65.040(A)(1) of the McMinnville Municipal Code, accessory structures and non-contributing resources within a National Register of Historic Places nomination are excluded from the Certificate of Approval process. Per Figure 2 of this decision document, 609 NE Third Street is considered a Primary Significant Contributing resource in the McMinnville Downtown Historic District.

FINDING: The City concurs with the Applicant's response that the provision applies but that the administrative rule does not provide any objective standards for how the Historic Landmarks Committee must consider these factors.

OAR 660-023-0200(8)(a) Factors to Consider – Condition of the Property

APPLICANT RESPONSE (Original Application): All three of the buildings are constructed of unreinforced brick. As noted in the structural report included as Appendix C, the building at 609 NE 3rd Street is in the best condition of the three. Even so, there are structural concerns that should be evaluated if the building continues to be used for its current activities.

The buildings at 611 and 619 NE 3rd Street have more significant challenges, including interior water damage, a shared wall between the two, and deterioration of the exterior wall.

APPLICANT SUPPLEMENTAL RESPONSE (November 4, 2022): The applicant is not requesting demolition of the property due to significant structural issues or imminent public safety hazards. However, additional information from the structural engineer has been provided in response to HLC requests. See Attachment 1.

Attachment 1 – Memo from Jason Dhanens PE SE, Structural Manager, Harper Houf Peterson Righellis Inc. (HHPR) dated November 6, 2022.

Attachments: (Located at <u>Gwendolyn Hotel (HL 6-22, HL 7-22, HL 8-22, and DDR 2-22) - 609, 611 and 619 NE Third Street</u>] <u>McMinnville Oregon</u> and on file with the Planning Department)

Scope Summary:

What follows is a response to the structural components of the City of McMinnville Staff Report dated September 29, 2022. The Staff Report is a response to the information submitted by the design team that contain information prepared by the HHPR Structural Team in relation to the structural condition of the existing buildings. The initial report prepared by HHPR is dated July 29, 2022.

Response:

There is a common comment that is applied to each of the three buildings. This is:

"The structural analysis is very cursory and did not include any load test sites. Without load testing of the unreinforced masonry walls, the structural analysis did not indicate any structural issues that were significant or imminent public safety hazards, the condition of the building is not a significant determining factor requiring the demolition of the property."

- No analysis (structural calculations) was performed and would be premature based upon where we are in the process.
- Given that load testing of specific materials does not determine a building's seismic performance, and for the following additional reasons, HHPR's analysis does not include load testing of brick or other materials. Load testing the brick would be premature at this time and is typically used when the scope is to salvage the building. That scope would involve an ASCE Tier 1 Assessment and Tier 2 Retrofit. Industry knowledge regarding the shear capacity of brick-and-mortar assemblies is that they are known to be low strength in URM buildings, particularly older ones.
- An analysis of unreinforced masonry buildings (URM) is not required at this time to understand and convey the risks associated with URM buildings. We have used our knowledge and expertise as structural design professionals to convey the risks.
- Further, we have referenced FEMA documents below to further convey the risks associated with unreinforced masonry buildings.
- While our work did not find conditions that would require immediate demolition of the building structures, the list of previously presented Emergent Concerns do represent items that, if left unaddressed, could lead to a local failure or a partial collapse of the building structures.
- Items such as these are common across all buildings in that maintenance items, if left unaddressed, can become structural concerns that can lead to significant structural issues for a building. This varies across building type, age and environment. In general, the older the building and the longer without maintenance, the quicker the structural deterioration.
- The emergent concerns specifically noted in the original report are:
 - ✓ <u>Building 609</u> The most southern roof truss in the building has a top chord node that is out of plane by over 6 inches. This represents a significant structural concern and should be evaluated further with possible remedial actions should the building remain. The remedial action includes installing a new girder and columns to support the truss thereby removing mezzanine and roof loading from the truss.

Attachments: (Located at <u>Gwendolyn Hotel (HL 6-22, HL 7-22, HL 8-22, and DDR 2-22) - 609, 611 and 619 NE Third Street</u> <u>McMinnville Oregon</u> and on file with the Planning Department)

If we were in a position to advise the building owner, we would recommend that these items be addressed in the very near future. While the finding is that "The Historic Resource is not a hazard to the safety of the public," the emergent concerns are significant and should be addressed in the very near future.

APPLICANT SUPPLEMENTAL RESPONSE (December 15, 2022): 609 NE Third Street designated as a "Primary Significant Contributing" and is described in the Staff Report as follows:

"This is a stucco-covered square brick building of two stories facing south and situated on a comer. The entire SW portion of the ground floor is cutaway to accommodate automobiles and gasoline pumps. The roof is flat and only a simple ledge articulates the cornice line."

"The property originally started off as a dwelling, prior to 1889, and between 1902 and 1912 it was redeveloped into an automobile garage and dealership. Then between 1928 and 1948 it was modified at the corner of Ford and Third Street to accommodate gas pumps."

The condition of the building in general was not characterized by the HRA (Historic Resources Assessment, Architectural Resource Group, November 2022). Condition of the original features of the building are described as follows:

- o The three original wood storefront windows and transoms, and south, west, and north elevation second-floor windows, are in fair to good condition.
- o The second-floor interior, at the south side of the building, is vacant and has been unused for a significant time period. As noted previously, the windows are in fair to good condition, including original mill work surrounds. Where plaster remains, it is in poor condition.
- o Original wood trusses at the interior appear to be in good condition.

It is notable, however, that a return of the ground-floor facade to its historic character is likely very difficult:

"The brick may have been scarified for application of the stucco, and there may also be areas of wire mesh, wood blocking or other materials added to infill the original corbelled brick configuration. If a return to the original brick appearance were desired, the removal of the stucco would likely require substantial if not full replacement of the underlying brick."

The HHPR Existing Building Structural Summary (Exhibit 2) identifies the following structural deficiency in the building:

"The most southern roof truss in the building has a top chord node that is out of plane by over 6 inches. This represents a significant structural concern and should be evaluated further with possible remedial actions should the building remain. The remedial action includes installing a new girder and columns to support the truss thereby removing mezzanine and roof loading from the truss."

HHPR 's initial structural review of the building, dated July 29, 2022, identified the following issues:

Attachments: (Located at <u>Gwendolyn Hotel (HL 6-22, HL 7-22, HL 8-22, and DDR 2-22) - 609, 611 and 619 NE Third Street</u> <u>McMinnville Oregon</u> and on file with the Planning Department)

- o The roof framing over the original 2nd level offices is significantly deteriorated in several locations.
- o The south brick wall at the 2nd level offices is deteriorating and the mortar is no longer sound.
- o There are multiple diagonal cracks following the mortar lines at the 2nd level offices.
- o The lst truss from the south elevation is displaced over 6 inches horizontally at the top which represents a significant structural concern.

CITY RESPONSE: The structural analysis does not indicate any structural issues that were significant or imminent public safety hazards, the condition of the building is not a significant determining factor requiring demolition of the property by itself as a factor.

The structural analysis focuses on maintenance issues that are compromising the structural integrity of the building and the overall structural integrity of all historic unreinforced masonry buildings. This would assume that all historic unreinforced masonry buildings that have not been maintained adequately are justification for demolition of historic resources.

The Structural Report, provided by Harper Houf Peterson Righellis Inc. (HHPR) dated July 29, 2022, provides an existing condition report of 609, 611, and 619 Third Street. It points out observed structural issues and concludes with emergent concerns.


Emergent Concerns

- Building 609 previously noted truss node that is out of plane over 6 inches
- Building 611 previously noted missing beams intended to spread load across floor below
- Building 619 previously noted rotten bearing condition at truss
- All Buildings previously noted overall condition of brick and mortar in locations in each building

Below is the detail on the truss node that is out of plane over six inches in 609 NE Third Street.

• The most southern roof truss in the <u>609 Building</u> has a top chord node that is out of plane by over 6 inches. This represents a significant structural concern and should be evaluated further with possible remedial actions should the building remain. The remedial action includes installing a new girder and columns to support the truss thereby removing mezzanine and roof loading from the truss

Attachments: (Located at <u>Gwendolyn Hotel (HL 6-22, HL 7-22, HL 8-22, and DDR 2-22) - 609, 611 and 619 NE Third Street |</u> <u>McMinnville Oregon</u> and on file with the Planning Department)



The report also examines three options for preserving the historic resources: 1) retain existing buildings and construct a new hotel over the top of the existing buildings; 2) retain and maintain the existing buildings and relocate the existing buildings.

The report concludes that the first option to construct a new hotel over the top of the existing buildings would require a complete seismic and structural upgrade to the buildings and would be problematic relative to the placement of needed structural supports in the existing buildings.

The second option to retain and maintain the existing buildings would require investment in general maintenance, repair and remediation of the spaces as well as repair of the emergent concerns described above.

And the third option to relocate the three buildings is impractical due to the unreinforced masonry structure of the buildings.

Attachments: (Located at <u>Gwendolyn Hotel (HL 6-22, HL 7-22, HL 8-22, and DDR 2-22) - 609, 611 and 619 NE Third Street</u> <u>McMinnville Oregon</u> and on file with the Planning Department)

OAR 660-023-0200(8)(a) Factors to Consider – Historic Integrity of the Property

APPLICANT RESPONSE (Original Application): Per the National Register of Historic Places nomination, buildings were classified locally as Primary Resources based on the date of construction in or before 1912, rather than historic integrity. Secondary Significant Contributing structures were identified based on construction between 1913 and 1937. These classifications do not appear to address architectural integrity or building condition.

This building was constructed prior to 1904 and was therefore classified as a Primary Significant Contributing structure. As noted in the HRI statement and shown in Photo 1, the building was initially constructed of brick and included ground floor storefronts and second level offices. However, it has undergone significant renovations since its construction including alterations in 1933 and the 1950s. It is unclear when the second story was removed from use as offices.

The 1980 HRI statement indicated that the building was in use at the tire shop at the time of its preparation, and "the entire southwest portion of the ground floor is cut-away to accommodate automobiles and gasoline pumps." The HRI also indicated that the condition of the building was "good" (as opposed to excellent, fair, or poor).

A historic photo provided by the Yamhill County Historical Society shows the original brick building with storefronts on the ground floor.



Photo 1 609 NE 3rd Street ca. 1904

Source: Yamhill County Historical Society

Attachments: (Located at <u>Gwendolyn Hotel (HL 6-22, HL 7-22, HL 8-22, and DDR 2-22) - 609, 611 and 619 NE Third Street</u> <u>McMinnville Oregon</u> and on file with the Planning Department)

A 1919 photo published in the News Register appears to show an enclosed storefront. See Photo 2.




Photo 2 609 NE 3rd Street ca. 1919

Source: Yamhill County News-Register; picture of Third Street in McMinnville around 1919 from the collection of Michael Hafner.

Attachments: (Located at <u>Gwendolyn Hotel (HL 6-22, HL 7-22, HL 8-22, and DDR 2-22) - 609, 611 and 619 NE Third Street</u> <u>McMinnville Oregon</u> and on file with the Planning Department)

A 1940 photo in the News-Register shows that the ground floor storefronts has been removed between 1919 and 1940 time to accommodate cars and gas pumps, but the brick exterior remained intact. This may have been the 1933 alteration noted in the National Register nomination.

Photo 3 609 NE 3rd Street in 1940



Source: Yamhill County News-Register

Attachments: (Located at <u>Gwendolyn Hotel (HL 6-22, HL 7-22, HL 8-22, and DDR 2-22) - 609, 611 and 619 NE Third Street</u>] <u>McMinnville Oregon</u> and on file with the Planning Department) The HRI includes a 1983 photo of the building. At the time of categorization as a Primary Contributing Structure in the HRI, the building had almost nothing of its original façade remaining. The stucco may have been applied in the 1950s; the ground floor is in the same configuration as the 1940 photo.



Photo 4 609 NE 3rd Street in 1983

Source: City of McMinnville Historic Resources Survey, 1983. Available at <u>https://www.mcminnvilleoregon.gov/sites/default/files/archives/Historic Resources/B Book/b865 in</u> <u>vent ory.pdf</u>.

Attachments: (Located at <u>Gwendolyn Hotel (HL 6-22, HL 7-22, HL 8-22, and DDR 2-22) - 609, 611 and 619 NE Third Street</u> <u>McMinnville Oregon</u> and on file with the Planning Department)

In 2000, the current owner renovated the ground floor, enclosing the storefront but retaining the stucco finish. The building remains substantially changed since its original construction as shown in Photo 5 below.



Photo 5 609 NE 3rd Street in 2017

Source: https://www.loopnet.com/Listing/609-NE-3rd-St-McMinnville-OR/9910462/

Given the significant alterations since the time of its construction and the time of its addition to the HRI, the Committee can find that the building no longer retains historic integrity.

APPLICANT SUPPLEMENTAL RESPONSE (December 15, 2022):

<u>Historic Integrity</u>. In this context, the "Historic Integrity" of the building refers to features that existed within the date range of secondary significance. The building has been updated since 1983, when the Historic District was established. The Historic District Nominating Form did not identify any period after 1937 as historically significant; therefore, features added after that date are not considered historically significant.

The historic integrity of the building has been substantially compromised since it was originally constructed, based on the HRA report (Historic Resources Assessment, Architectural Resource Group, November 2022). The following is a list of alterations to the building since it was constructed:

- o Resurfacing with stucco.
- Reconfiguration of the ground floor at the southwest comer of the building between 1928 and 1940 to a more open plan to accommodate gas pumps. Infill of these same bays (west two bays facing NE 3rd Street and south three bays facing NE Ford Street) after 1983.

Attachments: (Located at <u>Gwendolyn Hotel (HL 6-22, HL 7-22, HL 8-22, and DDR 2-22) - 609, 611 and 619 NE Third Street |</u> <u>McMinnville Oregon</u> and on file with the Planning Department)

- o Storefront in fill of north bay of NE Ford Street.
- o Replacement of ground floor windows at easternmost bay (original transom windows remain above).
- o Loss of historic garage blade signage.
- o Addition of brick chimney at rear (north) elevation.
- o Likely addition of the one-story north bay at the rear of the building (its materials differ from the original structure, with stucco-covered concrete masonry unit walls, and steel windows).

The HRA Report goes on to conclude that the only "character defining features" confirmed to be remaining on the buildingl¹ include the following:

- o Wood sash windows.
- o One wood storefront window and transom at the easternmost bay of NE 3rd Street, although the glass at the storefront unit was replaced and subdivided with metal mullions.
- o Two bays of wood storefront windows and transoms at the NE Ford Street Elevation.
- o Interior finishes, such as window mill work, remain at several second-noor offices at the south end of the building.

Note that the HRA, while helpful, does not address "historic integrity" specifically but only

"character defining features." Even if the above are components of "historic integrity," these are far outweighed by the fact that the building has been reskinned, its comer removed and later replaced in a manner not reflective of its original historic character, windows have been replaced, a chimney added, and addition of a one-story garage bay at the north side of the building.

For the above reasons, the historic integrity of the building is minimal.

CITY RESPONSE: It appears that historic integrity is significantly compromised and is not a significant factor to prevent demolition. The City agrees that the identification of primary and secondary contributing resources in the 1987 McMinnville Downtown National Register of Historic Places Historic District was based primarily on the estimated age of the structure and not the historic integrity of the extant structure. The City also agrees that the structure underwent significant modifications with the ground floor storefront modification to add gas pumps between 1928 and 1948 (*See Figure 5, Series of Sanborn Maps and Figure 6, Series of Photos* in this decision document), the new storefronts installed in 2000 and the stucco application to the brick external veneer, all of which have compromised the historic integrity of the structure.

¹ The Report also lists the building's location, massing, flat roof, and structural members (i.e. the building's existence) as "characterdefining features," but loss of these features would only occur if the building had been demolished to some extent and are not properly considered part of the building's "historic integrity," as they indicate no more than that the building still exists with the same number of stories. Indeed, all of these characteristics would be the same even if the building had been gutted and refinished entirely. Regardless, the above factor concerns "historic integrity," not "character defining features."

Attachments: (Located at <u>Gwendolyn Hotel (HL 6-22, HL 7-22, HL 8-22, and DDR 2-22) - 609, 611 and 619 NE Third Street |</u> <u>McMinnville Oregon</u> and on file with the Planning Department)

Attachment 3: Public Testimony

The HRA report clearly states that all three properties are important in terms of historic significance as they represent the time period of the McMinnville National Register of Historic Places Historic District context statement relative to the emergence of automobile transportation in McMinnville. It then describes that a building's historic integrity is different from its historic significance and is reflective of the materials, form and massing that are original to the building from the time period of its significance. For 609 NE Third Street, there are several elements that are original to the building (several wood windows on the second floor Third Street elevation and the storefronts on the ground floor of the NE Ford Street elevation and some on the Third Street elevation, the form and the massing.) Per the HRA report they are in fair and good condition.



South Elevation facing NE Third Street, illustrating original features (ARG, October 2022).

Attachments: (Located at <u>Gwendolyn Hotel (HL 6-22, HL 7-22, HL 8-22, and DDR 2-22) - 609, 611 and 619 NE Third Street</u> <u>McMinnville Oregon</u> and on file with the Planning Department)



West Elevation facing NE Ford Street, illustrating original features (ARG, October 2022).

However, as the applicant points out, the historic integrity is based on the historic context of the National Register of Historic Places nomination which identified the emergence of the automobile industry as a significant factor. And the most significant changes to this property after the National Register of Historic Places Historic District nomination changed that aspect of the building by infilling the corner automobile bay of the building with a storefront that does not match the original storefront of the building in 1904.



The bays at the corner of the ground floor have been infilled with the current street-facing storefront; three original storefront bays remain (ARG, October 2022).

Attachments: (Located at <u>Gwendolyn Hotel (HL 6-22, HL 7-22, HL 8-22, and DDR 2-22) - 609, 611 and 619 NE Third Street |</u> <u>McMinnville Oregon</u> and on file with the Planning Department)

OAR 660-023-0200(8)(a) Factors to Consider – Age of the Property


APPLICANT RESPONSE (Original Application): As noted above, the building at 609 NE 3rd Street was constructed in 1904 and is 118 years old. The building at 611 NE 3rd Street was constructed in 1920 and is 102 years old. The building at 619 NE 3rd Street was constructed in 1923 and is 99 years old.

As noted in the structural report included as Appendix C, all three buildings are showing signs of their age.

APPLICANT SUPPLEMENTAL RESPONSE (December 15, 2022): <u>Age.</u> The building was constructed in 1904. While this is within the 1881-1912 date range for a "primary contributing resource," it is the latter end of that range. Other than its age qualifying it as a contributing resource in the Historic District, its build year does not convey significance.

CITY RESPONSE: Although the building was constructed in 1904, many of the original elements of the building no longer exist except for the overall form and massing of the building, and some individual components.

The HRA report provided by the applicant indicates that many of the distinctive elements from the original structure in 1904 are no longer visible or restorable on the building including the original brick and ornamental brickwork and the majority of the original storefronts.



Original 1904 Structure

Current Structure

Attachments: (Located at <u>Gwendolyn Hotel (HL 6-22, HL 7-22, HL 8-22, and DDR 2-22) - 609, 611 and 619 NE Third Street</u> <u>McMinnville Oregon</u> and on file with the Planning Department)

OAR 660-023-0200(8)(a) Factors to Consider – Historic Significance of the Property

APPLICANT RESPONSE (Original Application): As described in the McMinnville Historic Preservation Plan (Ord. 5068), the HRI defined the historic resource classes in the following way:

- Distinctive: Resources outstanding for architectural or historic reasons and potentially worthy
 of nomination to the National Register of Historic Places.
- Significant: Resources of recognized importance to the City due to historical association or architectural integrity, uniqueness, or quality.
- Contributory: Resources not in and of themselves of major significance, but which enhance the overall historic character of the neighborhood or City. Removal or alteration would have a deleterious effect on the quality of historic continuity experienced in the community.
- Environmental: This category includes all resources surveyed that were not classified as distinctive, significant, or contributory. The resources comprise an historic context within the community.

As noted in the 1987 National Register nomination, buildings on the McMinnville HRI were classified based on the building date, building style, type and number of alterations, building setback, and roof shape. At the time, there were 52 contributing (Primary and Secondary) and 14 non-contributing buildings in the district.

The National Register nomination describes the categories as such:

- 1. Primary Significant Contributing: Structures are classified as Primary Significant if they were built on or before 1912, or reflect the building styles, traditions, or patterns of structures typically constructed before this date. These buildings represent the primary period of construction and development in downtown McMinnville from initial settlement in 1881 to 1912, when city improvements and use of the Oregon Electric and Southern Pacific Railroad service prompted new construction in the downtown area.
- 2. Secondary Significant Contributing: Structures are classified as Secondary Significant if they were built in or between 1913 and 1937. These buildings represent the secondary period of construction and development from the increase of city improvements and auto traffic.
- 3. Historic Non-Contributing: Structures are classified as Historic Non-Contributing if they were built either during the primary or secondary periods of construction but have been so altered over time that their contributing elements (siding, windows, massing, entrances, and roof) have been lost or concealed. If their contributing elements were restored, these buildings could be reclassified as Primary of [sic] Secondary Significant.
- 4. Compatible Non-Historic and Non-Contributing: Structures are classified as Compatible Non-Contributing if they were built after 1937 (When the nomination was being prepared in 1987, buildings constructed in 1937 were then 50 years old and met the threshold for National Register eligibility). but are compatible architecturally (i.e. scale, materials, use) with the significant structures and the historic character of the district.

Attachments: (Located at <u>Gwendolyn Hotel (HL 6-22, HL 7-22, HL 8-22, and DDR 2-22) - 609, 611 and 619 NE Third Street</u> <u>McMinnville Oregon</u> and on file with the Planning Department)

- 5. Non-Compatible Non-Contributing: Structures are classified as Non-Compatible Non-Contributing if they were built after 1937 and are incompatible architecturally (i.e. scale, materials, and use) with the significant structures and the historic character of the District.
- 6. Vacant: Properties are classified as Vacant if there are no buildings sited on them (i.e., vacant lots, alleys, parking lots).

The HRI statements of historical significance do not provide any detail about why the buildings were classified as Primary or Secondary resources, aside from the date of construction, so it is difficult to determine what features of the buildings warranted their classification. Arguably, as described below, each of these buildings could have met the criteria for designation as Historic Non-Contributing buildings, as they met the age threshold but had been substantially altered prior to their HRI designations.

As noted above, the siding of the building at 609 NE 3rd Street has been completely changed from brick to stucco; storefront walls and windows have been removed and reconstructed; and the entrance has been relocated to the corner. Only the massing and roof remain intact. The building has been further altered since its designation and while attractive, appears to be a completely different building than the original structure.

APPLICANT SUPPLEMENTAL RESPONSE (December 15, 2022): <u>Historic Significance.</u> The City's Historic District's 1983 statement of historic significance is as follows:

This is a stucco-covered square brick building of two stories facing south and situated on a corner. The entire southwest portion of the ground floor is cutaway to accommodate automobiles and gasoline pumps. The roof is flat and only a simple ledge articulates the cornice line. Fixed inset windows of three vertical lights and set-in panels course the second story. Windows on the ground level are large fixed triple lights with multi-lighted transoms.

The building was erected by prominent lawyer Frank W. Fenton whose name still appears on a door upstairs. A photograph from 1904 shows the building's exposed brickwork and double row of dentils above the windows. The present cutaway portion was an enclosed storefront.

Tony Christianson and Russell Turner had a battery shop in the building prior to the 1920's: during the 1920's Dick Wilson and Charles Newman ran a Plymouth agency in the building. Odell's, who had been in business across the street since 1924, move to this location in1933.

The first paragraph explains how the building looked in 1983. The second paragraph explains who constructed the building and describes a photograph of the building taken in 1904. The third paragraph explains which businesses operated in the building (a battery shop, Plymouth dealership, and auto shop) between 1904 and 1933.

Attachments: (Located at <u>Gwendolyn Hotel (HL 6-22, HL 7-22, HL 8-22, and DDR 2-22) - 609, 611 and 619 NE Third Street</u> <u>McMinnville Oregon</u> and on file with the Planning Department)

"Historic Significance" is not defined in OAR 660-033-023. However, OAR 660-033-023(5)(a) explains that the "evaluation of significance" should be based on the following²:

"(A) Significant association with events that have made a significant contribution to the broad patterns of local. regional, state, or national history;

(B) Significant association with the lives of persons significant to local, regional, state, or national history;

(C) Distinctive characteristics of a type. period, or method of construction, or represents the work of a master, or possesses high artistic values, or represents a significant and distinguishable entity whose components may lack individual distinction;

(D) A high likelihood that, if preserved, would yield information. important in prehistory or history; or

(E) Relevance within the local historic context and priorities described in the historic preservation plan. "

With respect to (A), the Historic District's significance statement does not connect the building with any significant events. With respect to (B), while the building's original owner was identified as prominent attorney Frank W. Fenton, the statement of significance does not explain how Mr. Fenton's life was particularly significant to local, regional, state or national history. It is also notable that by at least 1912 it was an automobile garage and dealership. With respect to (C), there is no evidence that the building possessed a particularly distinctive or notable design, artistic values, "or represents a significant and distinguishable entity whose components may lack individual distinction." Even if it did, the substantial changes to the building would have eliminated any such distinctiveness. With respect to (D), given the substantial changes to the building since Mr. Fenton built it, there is nothing about this building that "yields information important in prehistory or history." Assuming that Mr. Fenton was important to local history, the building's appearance and use as an auto-shop for most of its existence does nothing to evoke his importance to history, unlike the other building he constructed in the Historic District, which is not proposed for demolition.³

Finally, with respect to (E) the Historic District's nominating form describes the local historic context for primary contributing buildings as follows:

"Structures are classified as Primary Significant if they were built in or before 1912, or reflect the building styles, traditions, or patterns of structures constructed before this date. These buildings represent the primary period of construction and development in downtown McMinnville from its initial settlement in 1881 to 1912, when city improvements and use of the Oregon Electric and Southern Pacific Railroad Service promoted new construction in the downtown area."

According to its nomination form, the building was included because it was built before 1912, not because it "reflects the building styles, traditions or patterns of structures constructed before this

Attachment 1:Application and Attachments (Provided August 9, 2022)
Supplemental Materials (Provided November 4, 2022)
Supplemental Materials (Provided December 15, 2022, and December 19, 2022)Attachment 2:Department/Agency Comments

² Note that these are virtually identical to the National Register's "Criteria for Evaluation."

³ Mr. Fenton built the Fenton Building at 448 E Third Street, which is the only building in the District bearing his name, and which (according to the Historic District Nomination Form), he considered to be his "masterpiece."

Attachments: (Located at <u>Gwendolyn Hotel (HL 6-22, HL 7-22, HL 8-22, and DDR 2-22) - 609, 611 and 619 NE Third Street |</u> <u>McMinnville Oregon</u> and on file with the Planning Department)

Attachment 3: Public Testimony

date." Therefore, it appears to be a "primary contributing" building by virtue of its date of construction alone.

CITY RESPONSE: Both the National Register of Historic Places and the City of McMinnville have adopted provisions that identify the property as historically significant per the National "Register of Historic Places McMinnville Historic District nomination and the City of McMinnville's classification of the property as a "B" (Significant) historic resource on the McMinnville Historic Landmarks Inventory.

Although, if reviewed now, the property could be classified differently, that does not negate the policy action that has occurred. With that said, the assigned historic significance is not a standalone factor for preservation or demolition.

The McMinnville Downtown Historic District National Register of Historic Places nomination provides the following as the overall summary of the statement of significance for the historic district for a time period of 1880 – 1937.

The McMinnville Historic District is an area of approximately 15 acres in which the unifying theme represented by the 51 contributing buildings is the parallel development of commerce and railroad and highway transportation in the bustling Willamette Valley farming community and county seat between 1880 and 1937. The district meets National Register Criteria A and C in the context of local history as the place where the community's largest, best preserved and most noteworthy historic commercial buildings are concentrated. The district extends 6½ blocks along Third Street, historically the main, east-west stem of the business district. Buildings along Third Street represent several phases of development but have a marked cohesion by virtue of their density, common scale, materials and overall design elements. While ground story storefronts have been altered over the years, distinguishing features of the upper stories are intact and provide visual continuity. Descendents of many of the community's early settlers are owners of property or businesses within the district today.

(McMinnville Downtown Historic District, Section Number 8, Page 1)

The McMinnville Historic Preservation Plan has the following language for the historic context of McMinnville's historic resources for the time period that most influenced the building at 609 NE Third Street:

Attachments: (Located at <u>Gwendolyn Hotel (HL 6-22, HL 7-22, HL 8-22, and DDR 2-22) - 609, 611 and 619 NE Third Street |</u> <u>McMinnville Oregon</u> and on file with the Planning Department)

Motor Age, Boom and Bust (1903-1940)

This period marked the arrival of the automobile. Most of the garages added to the houses surveyed were built during this period. The city was amid a massive population growth extending from 1900 through 1910 and increased prosperity with industrial growth provided jobs and steady wages. By 1914 a spur from the main interurban railroad corridor along the Willamette Valley linked the city with Portland and cities to the south. Building construction grew considerably from 1900 to 1909 relative to pre-1900 construction, and then nearly doubled during the 1910s.⁵

Population growth continued between 1910 and 1940, increasing from 2,767 in 1920 to 3,706 in 1940.⁶ New industries established in the city and surrounding area included including a small foundry, a machine shop, a planning mill, a creamery, and an incandescent and arc light factory. The launch of Prohibition in 1919 devastated the hops industry, the area's second-most profitable crop, motivating farmers to diversify their products to include legumes, clover, and animal products.

(McMinnvIlle Historic Preservation Plan, page 16)

609 NE Third Street is not listed as a building as exemplary of this time period.

Commercial buildings from this period of construction (1913-1937) include:

- 226 E 3rd Street (ca. 1913), Commercial style
- 225 E 3rd Street (1918), Commercial style
- Spence Building, 425 E 3rd Street (1925), Commercial style
- 236 E 3rd Street (ca. 1930), Commercial style

(McMinnvIlle Historic Preservation Plan, page 18)

However, based on the methodology at the time (which appears to be relative to primarily the date the building was originally constructed and not the historic integrity of the building or how much the building actually reflects its original architecture), the subject property is listed as a "Primary Significant Contributing" property in the McMinnville Downtown Historic District National Register of Historic Places nomination and is identified as a "Significant" resource on the McMinnville Historic Resources Inventory.

As discussed above, the historic integrity of the building has been significantly modified since its original construction in 1904, and then since its modification prior to 1912 to an automobile garage that reflects the "Motor Age, Boom or Bust" in the McMinnville Historic Preservation Plan.

OAR 660-023-0200(8)(a) Factors to Consider – Value to the Community

APPLICANT RESPONSE (Original Application): The value the buildings current(ly) provide to the community include providing a consistent edge along historic 3rd Street corridor, jobs for office-based employees, and a reminder of the community's past. The buildings provide minimal street-level activation due to their uses as offices, and deferred maintenance of the buildings has resulted in interior and exterior damage as noted in the structural report included as Appendix C.

Attachments: (Located at <u>Gwendolyn Hotel (HL 6-22, HL 7-22, HL 8-22, and DDR 2-22) - 609, 611 and 619 NE Third Street |</u> <u>McMinnville Oregon</u> and on file with the Planning Department)

The proposed development provides the same value to the community, and additional values. The building retains the 0 ft. setback along 3rd and Ford streets to provide a continuous street wall in accordance with historic downtown development patterns. The ground floor will be activated by retail and restaurant uses, and outdoor seating is anticipated to create a lively atmosphere during the warmer months. The new building will be energy- efficient and modern while nodding to the historic structures surrounding it. It will also provide employment for approximately 60 people, more than three times as many people currently employed on the site.

APPLICANT SUPPLEMENTAL RESPONSE (December 15, 2022): <u>Value to the Community.</u> Within living memory the building has been used as an automotive repair shop, gas station, and more recently, as offices of the New Register and small retail space, which occupies only the bottom floor. The building is not associated with any particularly meaningful community history, has never been used as a community gathering place, and does not appear to have any value to the community beyond its inclusion in the Historic District.

CITY RESPONSE: Balancing the assumptions that the subject structure does not retain much historic integrity, and is financially infeasible to rehabilitate, the replacement project has more value to the community than the preservation of the building.

609 NE Third Street does not appear to have as much historic integrity that many believe that it has due to the amount of modifications that have occurred to the property. The City has received several letters from the public asking to save the historic properties, but the analysis above demonstrates that there is not much historic value still intact on this building. 609 NE Third Street is a part of the building fabric of Third Street in McMinnville, a built environment which collectively has a lot of value to the community. Any replacement project would need to be able to become an asset to that built environment and not a disrupter. Presumably the downtown overlay district design standards were developed to ensure that infill on Third Street would compliment the existing built environment. And any replacement project would need to comply with those design standards (Section 17.59 of the McMinnville Municipal Code.

609 NE Third Street also is a two-story building where both floors have not been adequately maintained and the full vitality of the building is not realized. The applicant provided a cost analysis in their application that indicates that the cost of rehabilitating the structure and the return yield on the square footage of the rehabilitated space would not be financed as the project would not yield a positive return for 40 years.

The applicant has indicated that this cost to fully renovate the buildings would be approximately

\$12,025,000 inclusive of land cost, soft costs, and hard costs. Tenant improvements would cost an additional \$35 per sq. ft, for a total project cost of \$12,806,200. The achievable rents would be \$25 per sq. ft., with approximately 22,320 sq. ft. of rentable area, or \$558,000 effective gross income per year. Operating expenses are assumed at 38 percent of gross income, along with mortgage loan interest. The net operating income (NOI) including debt service would be (\$111,861) a year, or a loss of \$111,861 each year.

In this scenario, it would take the project approximately 40 years to recoup the initial rehabilitation cost and start making a profit. This would be unable to receive funding from a bank or investor and therefore is highly unlikely, if not impossible.

Attachments: (Located at <u>Gwendolyn Hotel (HL 6-22, HL 7-22, HL 8-22, and DDR 2-22) - 609, 611 and 619 NE Third Street |</u> <u>McMinnville Oregon</u> and on file with the Planning Department)

Attachment 1:
 Application and Attachments (Provided August 9, 2022)

 Supplemental Materials (Provided November 4, 2022)

 Supplemental Materials (Provided December 15, 2022, and December 19, 2022)

 Attachment 2:
 Department/Agency Comments

 Attachment 3:
 Public Testimony

The costs to rehabilitate the building and fully activate both floors will require higher lease rates than are currently in the McMinnville downtown market, which will either significantly impact the local lease market downtown negatively impacting existing businesses downtown or prevent a rehabilitation project from moving forward leading to further deterioration of the building. A hotel with revitalized ground floor commercial space will generate a downtown consumer market for downtown businesses and create more vitality on the street. The project will need to meet the Downtown Design Overlay District code criteria for new construction, including mimicking the character and scale of the existing structures downtown.

OAR 660-023-0200(8)(a) Factors to Consider – Economic Consequences

APPLICANT RESPONSE: The economic consequences of retaining the structures include cost, activity, and employment. The current use of all three buildings is office, which is a low activity use on McMinnville's main commercial street.

Theoretically one or more of the buildings could be renovated to house a more active use that made a greater contribution to the streetscape. However, most alternative uses would require seismic upgrades to meet current building code at a significant out-of-pocket cost. It is reasonable to assume that if the current property owners had the means or desire to make those upgrades, they would have done so. The office uses occupying these buildings are low-intensity and do not attract foot traffic. Typically, people visit offices to work or by appointment to meet with those working within. Though office employees will eat at nearby restaurants and coffee shops, many downtowns prefer to have office uses located on upper floors to allow more active uses at the street level.

The economic consequences of removing the structures are largely positive. Approximately 20 people are employed in the existing buildings. The Gwendolyn Hotel is expected to employ approximately 60 people, in addition to employees of the ground floor restaurant and retail uses. These employees will also eat at nearby restaurants and shop at nearby stores, while the street level will be activated.

In addition, the new hotel will pay the City's lodging tax and the value of the development will be much greater than the existing development, which will result in increased property tax revenue to support urban renewal area activities. There will be new lodging options in downtown McMinnville that are expected to draw visitors from the Portland metro region and beyond. These visitors will contribute to the economic vitality of downtown McMinnville and nearby areas.

CITY RESPONSE: The replacement plan for a multi-story hotel and ground floor retail would benefit McMinnville economically. McMinnville needs more Class A office space, especially in its city center. However, due to long-term disinvestment in the second story of this building the costs of stabilizing the building and providing Class A office space is more than the market will bear which would lead to continued disinvestment in the second story and no office vitality outside of the ground floor. A hotel and ground floor commercial space would not be detrimental to McMinnville economically, as the downtown economy is emerging as a tourism destination, with tourists and local residents combining to support local food and beverage establishments and retail boutiques.

Attachments: (Located at <u>Gwendolyn Hotel (HL 6-22, HL 7-22, HL 8-22, and DDR 2-22) - 609, 611 and 619 NE Third Street</u> <u>McMinnville Oregon</u> and on file with the Planning Department)

In recent years, several lodging enterprises in downtown McMinnville have flourished and contributed positively to the overall economy of McMinnville.

OAR 660-023-0200(8)(a) Factors to Consider – Design or Construction Rarity

APPLICANT RESPONSE (Original Application): Each of the buildings is fairly utilitarian in design and are not identified as examples of rare design or construction in the HRI or the National Register nomination. They are modest, functional structures that have been significantly altered over the years.

According to the McMinnville Historic Preservation Plan (Ord. 5068), as of May 2018 there were 558 properties listed on the HRI at the top three levels (Distinctive, Significant, and Contributing). Sixty-nine (or 12 percent) were classified as Distinctive; 200^3 (or 36 percent) were listed as Significant and 289 (or 52 percent) were listed as Contributory. Therefore, as none of the buildings proposed for demolition are listed as Distinctive, they are not rare structures within the City.

APPLICANT SUPPLEMENTAL RESPONSE (December 15, 2022): The building is not identified as being rare at all in terms of design or construction.

CITY RESPONSE: 609 NE Third Street does not possess any specific design or construction standard that would be described as rare or significant for McMinnville, except for the interior structural design to allow for a large car dealer showroom.

<u>OAR 660-023-0200(8)(a) Factors to Consider – Consistency and Consideration of other Policy Objectives</u> in the Comprehensive Plan.U

APPLICANT RESPONSE: Other relevant policy objectives of the McMinnville Comprehensive Plan include cultural, historical, and educational resources; economic development policies; and energy policies. Each of these policies is addressed in more detail in Section 5 of this narrative.

The relevant cultural and historical resource policies of Comprehensive Plan Chapter II include:

Goal III 2: To preserve and protect sites, structures, areas, and Objects of historical, cultural, architectural, or Archaeological significance to the city of McMinnville.

The relevant economic development policies of Comprehensive Plan Chapter IV include:

Goal IV 1: To encourage the continued growth and diversification of McMinnville's economy in order to enhance the general well-being of the community and provide employment opportunities for its citizens.

Goal IV 2: To encourage the continued growth of McMinnville as the commercial center of Yamhill County in order to provide employment opportunities, goods, and services for the city and county residents.

Attachments: (Located at <u>Gwendolyn Hotel (HL 6-22, HL 7-22, HL 8-22, and DDR 2-22) - 609, 611 and 619 NE Third Street</u> <u>McMinnville Oregon</u> and on file with the Planning Department)

Goal IV 3: To ensure commercial development that maximizes efficiency of land use through utilization of existing commercially designated lands, through appropriately locating future neighborhood-serving and other commercial lands, and discouraging strip development.

Goal IV 4: To promote the downtown as a cultural, administrative, service, and retail center of McMinnville.

The relevant energy policies of Comprehensive Plan Chapter VIII include:

Goal VIII 2: To conserve all forms of energy through utilization of Land use planning tools.

178.00 The City of McMinnville shall encourage a compact urban development pattern to provide for conservation of all forms of energy.

179.00 The City of McMinnville shall amend pertinent ordinances to allow for design techniques which increase the efficient utilization of land and energy. Areas to examine shall include, but not be limited to:

- 1. The zoning ordinance requirements, including density, lot areas, and setbacks to increase utilizable space in lots, while maintaining health and safety standards.
- 2. The geographic placement of various uses (commercial, industrial, residential) on the Comprehensive Plan Map to encourage energy-efficient locations.

[…]

180.50 The City of McMinnville supports local sustainability and endorses the utilization of proven and innovative energy efficient design and construction technologies to reduce building heat-gain, lower energy consumption, and lessen pollutant output. (Ord. 4903, December 9, 2008)

Collectively, these policies call for balancing the protection of important historic and cultural resources with the efficient use of limited land within existing commercial centers, including downtown, and further establishing downtown as the cultural, employment, and retail center of McMinnville.

The subject site is currently occupied by three heavily altered low-rise buildings that are underutilized in terms of floor area, employment, and services. New construction on this site would advance all the City's Comprehensive Plan goals while avoiding negative impacts to "Distinctive" buildings elsewhere in the downtown.

CITY RESPONSE: Please see below for a discussion of compliance with the City o **McMinnville's Comprehensive Plan policies.** In summary, the proposed demolition of 609 NE Third Street does not meet the City's Comprehensive Plan goals for preservation of historic resources, however the demolition of the subject structure coupled with the redevelopment of the site does meet many of the City's economic development comprehensive plan policies.

Attachments: (Located at <u>Gwendolyn Hotel (HL 6-22, HL 7-22, HL 8-22, and DDR 2-22) - 609, 611 and 619 NE Third Street</u> <u>McMinnville Oregon</u> and on file with the Planning Department)

OAR 660-023-0200, Section 8(a):

OVERALL FINDING, SATISFIED WITH CONDITION OF APPROVAL #1: OAR 660-023-0200, Section 8(a) does apply to this land-use application. OAR 660-023-0200, Section 8(a) states that the following factors must be considered when making a decision to approve, approve with conditions or deny an application for a historic resource on the National Register of Historic Places: condition, historic integrity, age, historic significance, value to the community, economic consequences, design or construction rarity, and consistency with and consideration of other policy objectives in the acknowledged comprehensive plan. But OAR 660-023-0200, Section 8(a) does not provide clear and objective criteria as to how to consider the factors and how many factors need to support an approval, approval with conditions or denial. Per the analysis above, 609 NE Third Street does not appear to be in bad structural condition, but does appear to have some historic integrity, components that are still extant from its original condition or historic significance. The question is what factors matter the most to the community – limited historic integrity or the economic vitality of the property.

The value to the community could be described in two ways – historic value and overall value – but the historic value has been shown to be compromised as an individual structure and is considered emotionally valuable based on its perceived contribution to the overall McMinnville downtown historic district and building fabric. Based on the assumption that the historic value is over calculated for 609 NE Third Street, the condition of the building should not be a significant factor of consideration.

However, some of the factors are dependent upon a redevelopment plan that fits within the existing Third Street built environment as a complimentary attraction and asset and not a disrupter. The City of McMinnville has adopted Design Guidelines and Standards for New Construction in the Downtown Overlay District (Section 17.59 of the McMinnville Municipal Code), as a means to ensure that new development will build upon the overall sense of place on Third Street. A condition of approval needs to be established that the demolition of 609 NE Third Street will not be approved without the successful approval of a replacement plan for the site that meets all of the city's local regulations, state regulations and federal regulations.

CONDITION OF APPROVAL #1: The Certificate of Approval for Demolition of 609 NE Third Street is contingent upon a replacement project that meets all of the city's local regulations, state regulations, and federal regulations, including DEQ requirements, directions and guidance related to any DEQ LUST case contained in a Contaminated Media Management Plan (CMMP) or instrument such as an Easement and Equitable Servitudes. A demolition permit will not be issued until that has been established. The penalty for demolition without a permit will be equal to the real market value of the most recent assessor's statement for both the structure and the land paid to the City's Historic Preservation Fund. This will be assessed annually until the property is successfully redeveloped.

Attachments: (Located at <u>Gwendolyn Hotel (HL 6-22, HL 7-22, HL 8-22, and DDR 2-22) - 609, 611 and 619 NE Third Street</u> <u>McMinnville Oregon</u> and on file with the Planning Department)

OAR 660-023-0200, Section 8

(b) May apply additional protection measures. for a National Register Resource listed in the National Register of Historic Places after the effective date of this rule, additional protection measures may be applied only upon considering, at a public hearing, the historic characteristics identified in the National Register nomination; the historic significance of the resource; the relationship to the historic context statement and historic preservation plan contained in the comprehensive plan, if they exist; the goals and policies in the comprehensive plan; and the effects of the additional protection measures on the ability of property owners to maintain and modify features of their property. Protection measures applied by a local government to a National Register resource listed before the effective date of this rule continue to apply until the local government amends or removes them; and

APPLICANT'S RESPONSE: None.

FINDING: NOT APPLICABLE. The analysis above demonstrates that the structure at 609 NE Third Street does not have significant historic integrity or a relationship to the historic context statement of the National Register of Historic Places nomination outside of the year in which it was originally built, that would merit a need for additional protection measures outside of the City of McMinnville's Historic Preservation Code, Chapter 17.65 of the McMinnville Municipal Code.

OAR 660-023-0200, Section 8

(c) Must amend its land use regulations to protect National Register Resources in conformity with subsections (a) and (b). Until such regulations are adopted, subsections (a) and (b) shall apply directly to National Register Resources.

APPLICANT'S RESPONSE: The City of McMinnville is in the process of amending its zoning code to comply with these provisions. Until those amendments are effective (anticipated in Summer/Fall 2022) the provisions of this section are applicable.

FINDING: SATISFIED. The City concurs with the applicant's response.

- (9) Removal of a historic resource from a resource list by a local government is a land use decision and is subject to this section.
 - (a) A local government must remove a property from the resource list if the designation was imposed on the property by the local government and the owner at the time of designation:
 - (A) Has retained ownership since the time of the designation, and
 - (B) Can demonstrate that the owner objected to the designation on the public record, or
 - (C) Was not provided an opportunity to object to the designation, and
 - (D) Requests that the local government remove the property from the resource list.
 - (b) Except as provided in subsection (a), a local government may only remove a resource from the resource list if the circumstances in paragraphs (A), (B), or (C) exist.
 - (A) The resource has lost the qualities for which it was originally recognized;
 - (B) Additional information shows that the resource no longer satisfies the criteria for recognition as a historic resource or did not satisfy the criteria for recognition as a historic resource at time of listing;
 - (C) The local building official declares that the resource poses a clear and immediate hazard to public safety and must be demolished to abate the unsafe condition.

Attachment 1:Application and Attachments (Provided August 9, 2022)
Supplemental Materials (Provided November 4, 2022)
Supplemental Materials (Provided December 15, 2022, and December 19, 2022)Attachment 2:Department/Agency Comments
Attachment 3:Public Testimony

Attachments: (Located at <u>Gwendolyn Hotel (HL 6-22, HL 7-22, HL 8-22, and DDR 2-22) - 609, 611 and 619 NE Third Street</u> <u>McMinnville Oregon</u> and on file with the Planning Department)

APPLICANT'S RESPONSE: None.

FINDING: SATISFIED WITH CONDITON OF APPROVAL #2. If the structure at 609 NE Third Street is demolished it will automatically be removed from the McMinnville Historic Resources Inventory.

CONDITION OF APPROVAL #2: 609 NE Third Street, McMinnville Historic Resource Inventory B865 will be automatically removed from the McMinnville Historic Resource Inventory when the extant structure on the subject property is demolished.

- (10) A local government shall not issue a permit for demolition or modification of a locally significant historic resource during the 120-day period following:
 - (a) The date of the property owner's refusal to consent to the historic resource designation, or
 - (b) The date of an application to demolish or modify the resource if the local government has not designated the locally significant resource under section (6).

APPLICANT'S RESPONSE: None.

FINDING: NOT APPLICABLE. The structure at 609 NE Third Street has already been designated a McMinnville Historic Resource.

Comprehensive Plan Volume II:

The following Goals, Policies, and Proposals from Volume II of the Comprehensive Plan provide criteria applicable to this request:

The implementation of most goals, policies, and proposals as they apply to this application are accomplished through the provisions, procedures, and standards in the city codes and master plans, which are sufficient to adequately address applicable goals, polices, and proposals as they apply to this application.

The following additional findings are made relating to specific Goals and Policies:

GOAL II 1: TO PRESERVE THE QUALITY OF THE AIR, WATER, AND LAND RESOURCES WITHIN THE PLANNING AREA.

2.00 The City of McMinnville shall continue to enforce appropriate development controls on lands with identified building constraints, including, but not limited to, excessive slope, limiting soil characteristics, and natural hazards.

APPLICANT RESPONSE (Original Application): None

APPLICANT RESPONSE (December 15, 2022): A draft Contaminated Media Management Plan (CMMP) that addresses all three properties has been included (Contaminated Media Management Plan, October 13, 2022). The CMMP is a requirement of the Prospective Purchaser Agreement between the Applicant and Oregon Department of Environmental Quality ("DEQ"). As a practical matter, former automotive shops and

Attachments: (Located at <u>Gwendolyn Hotel (HL 6-22, HL 7-22, HL 8-22, and DDR 2-22) - 609, 611 and 619 NE Third Street</u> <u>McMinnville Oregon</u> and on file with the Planning Department)

Attachment 1:
 Application and Attachments (Provided August 9, 2022)

 Supplemental Materials (Provided November 4, 2022)

 Supplemental Materials (Provided December 15, 2022, and December 19, 2022)

 Attachment 2:
 Department/Agency Comments

fuel stations are routinely redeveloped and there is nothing about these buildings that presents a unique risk. The draft CMMP requires removal and safe disposal of any contaminated media (i.e. soil or ground water), and recommends only standard protective measures to mitigate the limited identified risk of petroleum contamination.

This is sufficient to satisfy Goal II of the City's Comprehensive Plan, which implements Statewide Planning Goal 6. Goal 6 requires that the local government establish that there is a reasonable expectation that the use for which land use approval is requested will also be able to comply with the state and federal environmental quality standards that it must satisfy to be built. Hess v. City of Corvallis, 70 Or LUBA 283 (2014). The City's comprehensive plan does not address soil contamination, and with respect to water, Policy 10.00 of the Comprehensive Plan provides that "The City of McMinnville shall cooperate with the Oregon Department of Environmental Quality, the Mid-Willamette Valley Council of Governments, and other appropriate agencies and interests to maintain water quality and lo implement agreed upon programs for management of the water resources within the planning area." The Applicant's ongoing work with DEQ through the PPA process is evidence not only that DEQ will provide sufficient oversight to ensure the safety of workers and the public, but also demonstrates that the Application will be able to comply with DEQ's standards.

CITY RESPONSE. A Contaminated Media Management Plan (CMMP) was prepared for Oregon Lithoprint, Inc. on July 20, 2022, to address residual petroleum contamination that may be encountered in soil and groundwater in the vicinity of the Oregon Lithoprint site located at 609 NE Third Street due to a former Leaking Underground Storage Tank (LUST). The Lithoprint LUST site involves underground gasoline storage tanks that were removed in the mid-1980s. The tanks were located beneath the sidewalk on the east side of NE Ford Street, just north of NE Third Street. Some gasoline-contaminated soil was excavated during the tank removal, but further investigation indicated that soil contamination extended beneath the O'Dell Building, which is owned by Lithoprint and is adjacent on the east of the former tanks. Groundwater contamination originating at the former tanks' location extends to the southwest beneath NE Ford Street, the Oddfellows Building across NE Ford Street on the west, and into NE Third Street. Soil and groundwater conditions associated with the LUST site have been monitored for the past 30+ years and contamination persists in both soil and groundwater at concentrations exceeding Oregon's cleanup requirements. Lithoprint's consultant produced a Supplemental Site Investigation Summary Report in June 2022 that does not contemplate redevelopment of the O'Dell Building and states:

"Based on the current Site use, the primary potential risk exposure that was identified as being of potential concern is limited to construction worker exposure beneath the southwest corner of the O'Dell Building and in the vicinity of MW-4. This exposure would only present a potential risk if construction or excavation activities were undertaken without appropriate precautions. The potential for unacceptable risk to construction workers beneath the O'Dell Building is further limited by the fact that the building would need to be razed or excavation activities would need to be conducted within the existing building footprint for potential exposures to occur."

This implies that if the building is razed and excavation occurs, there is a potential exposure that should be considered. The Supplemental Site Investigation Summary Report does not recommend whether additional remedial activities should occur if the O'Dell Building is demolished and allows access to contaminated soil. The Supplemental Site Investigation Summary Report should be expanded to consider the demolition of the O'Dell building.

Attachments: (Located at <u>Gwendolyn Hotel (HL 6-22, HL 7-22, HL 8-22, and DDR 2-22) - 609, 611 and 619 NE Third Street</u> <u>McMinnville Oregon</u> and on file with the Planning Department)

FINDING: SATISFIED WITH CONDITION OF APPROVAL #3

CONDITION OF APPROVAL #3: The applicant must demonstrate how construction activities regarding known pollutants residing under the structures onsite will not negatively affect development onsite, and not negatively affect the adjoining properties, including the city's right of ways.

8.00 The City of McMinnville shall continue to seek the retention of high water quality standards as defined by federal, state, and local water quality codes, for all the water resources within the planning area.

APPLICANT RESPONSE: None

FINDING: SATISFIED WITH CONDITION OF APPROVAL #4. A Contaminated Media Management Plan (CMMP) was prepared for Oregon Lithoprint, Inc. on July 20, 2022, to address residual petroleum contamination that may be encountered in soil and groundwater in the vicinity of the Oregon Lithoprint site located at 609 NE Third Street due to a former Leaking Underground Storage Tank (LUST).

CONDITION OF APPROVAL #4: The Applicant must demonstrate that its onsite excavation and building demolition activities do not degrade water quality in the area of the site, adjoining properties, the LUST site, the City's Right of Way and downstream users and properties.

10.00 The City of McMinnville shall cooperate with the Oregon Department of Environmental Quality, the Mid-Willamette Valley Council of Governments, and other appropriate agencies and interests to maintain water quality and to implement agreed upon programs for management of the water resources within the planning area.

APPLICANT RESPONSE: None

FINDING: SATISFIED WITH CONDITION OF APPROVAL #5. A Contaminated Media Management Plan (CMMP) was prepared for Oregon Lithoprint, Inc. on July 20, 2022, to address residual petroleum contamination that may be encountered in soil and groundwater in the vicinity of the Oregon Lithoprint site located at 609 NE Third Street due to a former Leaking Underground Storage Tank (LUST).

CONDITION OF APPROVAL #5: The Applicant must demonstrate compliance with the Department of Environmental Quality and other appropriate agencies that its onsite excavation and building demolition activities do not degrade water quality in the area of the site, adjoining properties, the LUST site, the City's Right of Way and downstream users and properties.

GOAL III 2: TO PRESERVE AND PROTECT SITES, STRUCTURES, AREAS, AND OBJECTS OF HISTORICAL, CULTURAL, ARCHITECTURAL, OR ARCHAEOLOGICAL SIGNIFICANCE TO THE CITY OF McMINNVILLE.

APPLICANT RESPONSE: The proposed development will provide short-term lodging and retail services for the downtown McMinnville community. These services will both meet an identified demand and provide employment to local residents. The current businesses on the site employ approximately 20 people; the proposed development is expected to employ approximately 60 people. These employment opportunities will include hospitality, service industry, and management positions.

Attachments: (Located at <u>Gwendolyn Hotel (HL 6-22, HL 7-22, HL 8-22, and DDR 2-22) - 609, 611 and 619 NE Third Street |</u> <u>McMinnville Oregon</u> and on file with the Planning Department)

The subject site is currently occupied by three heavily altered low-rise buildings that are underutilized in terms of floor area, employment, and services. New construction on this site would advance all the City's Comprehensive Plan goals while avoiding negative impacts to "Distinctive" buildings elsewhere in the downtown.

FINDING: NOT SATISFIED. The focus of this comprehensive plan goal is to preserve and protect structures that have special historical or architectural significance. A demolition clearly does not meet that intent. The Historic Landmarks Committee, after reviewing the application materials and receiving testimony, decided that other applicable criteria for the consideration of the demolition were met and therefore the demolition was approved. Findings for those other applicable review criteria are provided below.

16.00 The City of McMinnville shall support special assessment programs as well as federal grants-in-aid programs and other similar legislation in an effort to preserve structures, sites, objects, or areas of significance to the City.

FINDING: SATISFIED. The City is supportive of all of these programs to aid historic preservation. The property owner, Oregon Lithoprint, Inc., participated in the 20% Federal Tax Credit Program in 2000 on 609 NE Third Street. With a rehabilitation expense of \$390,915, the property owner was able to access approximately \$78,000 of tax credits. The payback period for the Federal Tax Credit Program is five years if the property is demolished. That payback period has since expired. The property owner also completed the State Special Assessment program at 609 NE Third Street and met all of the requirements for participation so there is no payback provision on this program either if the property is demolished.

17.00 The City of McMinnville shall enact interim measures for protection of historic sites and structures. Those measures are identified in the McMinnville Comprehensive Plan, Volume I, Chapter III.

FINDING: SATISFIED. Chapter III of Volume 1 of the McMinnville Comprehensive Plan states the following:

A viable preservation program for the city will involve four steps: (1) the adoption of goals and policies in the Comprehensive Plan supporting the preservation of historic resources and establishing a process to achieve stated objectives; (2) the formation of a historic preservation/landmarks committee; (3) the completion of a comprehensive inventory of the historic resources in the planning area; and (4) the implementation of preservation techniques, possibly through an historic preservation ordinance, to protect and conserve the identified resources.

Based on the information contained herein, and the work of the Citizens' Advisory Committee Community Needs Subcommittee, the City finds that:

- There are sites, structures, objects, and areas that are of importance to McMinnville because of their historical, cultural, architectural archeological significance at the local, state, or national level. Some of the sites and structures are (or are in the process of being) designated to state and national historical lists.
- 2. There may be pressure to destroy or alter historically significant sites and structures in the future. There is no active historical, or preservation program in McMinnville at this time to resolve conflicts between historical resources and developmental proposals.
- 3. Completion of Phase I of the inventory of the historic resources in McMinnville has been completed. Approximately 0.9 of a square mile of the McMinnville core (the area bounded by Fifteenth Street on the north, Fellows Street on the south, Elmwood Avenue on the west, and Kirby Street on the east) has been surveyed and some 500 potential historic resources have been identified. The survey, under the direction of Janice Rutherford, involved the efforts of some 30 volunteers, who, after attending training sessions by professional preservationists, conducted the field work and research necessary to identify the resources. Completion of this survey for the remainder of the city should be a priority concern in the historic preservation program established by the City.
- 4. Historical structures should be recognized as underutilized resources that could potentially be restored and/or adapted for beneficial urban uses. Preservation techniques applicable to the historical structures identified in the core area of the city could assist in the continued redevelopment of the central business district.
- 5. The historical designation of sites and structures within the core business area could involve large economic ramifications for the city and property owners. A variety of incentives for rehabilitiation of

historically designated properties does exist. A feasibility analysis of the economic advantages and disadvantages of establishing historical sites and/or districts downtown needs to be made.

- 6. Preservation of historical sites and structures will necessarily involve procedures that regulate the alteration, and/or demolition of historically designated properties. The cooperation of owners of potential historical sites and structures will, therefore, be necessary for a viable preservation program.
- 7. A number of local groups and citizens, including the Chamber of Commerce, Committee on Redevelopment, various civic and social groups, and local historical groups, have expressed interest in an historical preservation program. Enlistment of volunteers for the completion of the comprehensive inventory of historical resources and other preservation projects should be explored.

- 8. There are a number of state and federal antiquity codes that may assist in the preservation of the historical resources in our city, and provide some financial incentives for preserving our heritage. Those codes are noted in the background information for the comprehensive plan.
- 9. The involvement of the private sector of the city is of paramount importance to the development of a preservation program. The primary initiative for setting up such a program will come from the governmental sector. However, it is only through the cooperation of property owners, volunteer workers, knowledgeable citizens, and governmental leaders that such a program will be made workable.
- 10. A program involving creation of an Historical Landmark Committee, a local Historical Landmarks Register, and an Historical Ordinance is being proposed by the City to establish a historical presentation program. Implementation of the program is expected to take a considerable amount of study, discussion, and therefore, time. Interim preservation measures shall be enforced until formal adoption and implementation of a preservation program.

The City of McMinnville has implemented most of the programs outlined above.

GOAL IV 1: TO ENCOURAGE THE CONTINUED GROWTH AND DIVERSIFICATION OF McMINNVILLE'S ECONOMY IN ORDER TO ENHANCE THE GENERAL WELL-BEING OF THE COMMUNITY AND PROVIDE EMPLOYMENT OPPORTUNITIES FOR ITS CITIZENS.

APPLICANT RESPONSE: The proposed development will provide short-term lodging and retail services for the downtown McMinnville community. These services will both meet an identified demand and provide employment to local residents. The current businesses on the site employ approximately 20 people; the proposed development is expected to employ approximately 60 people. These employment opportunities will include hospitality, service industry, and management positions

COMMERCIAL DEVELOPMENT

GOAL IV 2: TO ENCOURAGE THE CONTINUED GROWTH OF McMINNVILLE AS THE COMMERCIAL CENTER OF YAMHILL COUNTY IN ORDER TO PROVIDE EMPLOYMENT OPPORTUNITIES, GOODS. AND SERVICES FOR THE CITY AND COUNTY RESIDENTS.

APPLICANT RESPONSE: This Comprehensive Plan policy is supplemented by several documents including the 2013 Urban Renewal Area Plan⁶ (Area Plan), the 2013 Economic Opportunities Analysis (EOA), the 2019 MAC-Town 2032 Economic Development Strategic Plan⁷ (MAC-Town 2032), and the 2020 McMinnville Growth Management and Urbanization Plan (MGMUP). The site is within the McMinnville Urban Renewal Area and downtown McMinnville is the focus of MAC-Town 2032.

Infrastructure Improvements

The Area Plan includes reconstruction of the 3rd Street Streetscape, which is currently in the conceptual design phase. Depending on the timing of the development, the project may be able to participate in construction of the streetscape improvements.

Attachment 1: Application and Attachments (Provided August 9, 2022) Supplemental Materials (Provided November 4, 2022) Supplemental Materials (Provided December 15, 2022, and December 19, 2022) Attachment 2: Department/Agency Comments

Attachments: (Located at Gwendolyn Hotel (HL 6-22, HL 7-22, HL 8-22, and DDR 2-22) - 609, 611 and 619 NE Third Street <u>McMinnville Oregon</u> and on file with the Planning Department)

Economic Opportunities

The EOA identifies limited durations of tourism visitation as a factor affecting community economic development. The analysis found that visitors tend not to stay overnight, but rather are often day visitors, and do not appear to be making substantial expenditures while in the area. A key challenge for the future, as identified in this analysis, is to provide more and better value-added opportunities for visitors to spend more time and money while visiting the McMinnville area.

Hospitality and Tourism

As noted above, the application is consistent with the 2019 MAC-Town 2032 Economic Development Strategic Plan. Goal 6 of MAC-Town 2032 particularly encourages downtown McMinnville to "Be a leader in Hospitality and Place-Based Tourism" and identifies hotel stays and retail sales as performance measures. Action items within that goal identify additional high-quality hospitality offerings and additional conference space. Focus groups participating in MAC Town

GOAL IV 3: TO ENSURE COMMERCIAL DEVELOPMENT THAT MAXIMIZES EFFICIENCY OF LAND USE THROUGH UTILIZATION OF EXISTING COMMERCIALLY DESIGNATED LANDS, THROUGH APPROPRIATELY LOCATING FUTURE NEIGHBORHOOD-SERVING AND OTHER COMMERCIAL LANDS, AND DISCOURAGING STRIP DEVELOPMENT.

22.00 The maximum and most efficient use of existing commercially designated lands will be encouraged as will the revitalization and reuse of existing commercial properties.

APPLICANT RESPONSE: The proposed development is a commercial development on properties zoned C-3 and designated for commercial uses and development. The building meets the applicable development standards for the zone and site will intensify the uses on the site and maximize the efficiency of a key site within downtown McMinnville.

The site is located within the McMinnville Urban Renewal Area (Area). The City's Urban Renewal Plan notes that the programs and infrastructure improvements proposed within the Area will "maximize the efficient use of land by encouraging more intense uses on lands already developed or designated for urban development, will help keep the urban pattern compact, and will prevent sprawl and strip development."⁸ The Gwendolyn Hotel, along with its associated retail and restaurant spaces, will redevelop three, one- to two-story buildings, while enhancing the adjacent pedestrian environment. This aids in achieving Goal III of the Area which is to encourage a unique district identity through enhancing the physical appearance of the district and providing active use opportunities within the Area. The redevelopment of the site will intensify the use of a key site within the downtown McMinnville commercial area and enhance its status as the retail center of McMinnville.

In addition to urban renewal policies, Principle #5 of the Growth Management and Urbanization Plan calls for "Density. Adopt policies that allow the market to increase densities, and push it to do so in some instances." The plan notes that "activity centers" are the appropriate locations for these increases in density, and the Framework Plan identifies downtown McMinnville as one of four "activity centers," and the largest. Though this Framework Plan is not an adopted Comprehensive Plan map, it does illustrate the City's plans to meet its housing and employment needs during the planning horizon.

FINDING: SATISFIED. The proposed project maximizes the existing commercially designated lands by building a higher density commercial program on the site, which will also serve to revitalize the east side

Attachments: (Located at <u>Gwendolyn Hotel (HL 6-22, HL 7-22, HL 8-22, and DDR 2-22) - 609, 611 and 619 NE Third Street |</u> <u>McMinnville Oregon</u> and on file with the Planning Department)

of Third Street that was identified as a redevelopment area in the adopted 2000 Downtown Improvement Plan.

25.00 Commercial uses will be located in areas where conflicts with adjacent land uses can be minimized and where city services commensurate with the scale of development are or can be made available prior to development.

FINDING: SATISFIED WITH CONDITIONS OF APPROVAL #6 and #7. Higher density commercial development in the city center utilizes existing infrastructure efficiencies. The following conditions of approval will need to be met to ensure that the existing infrastructure will support the development.

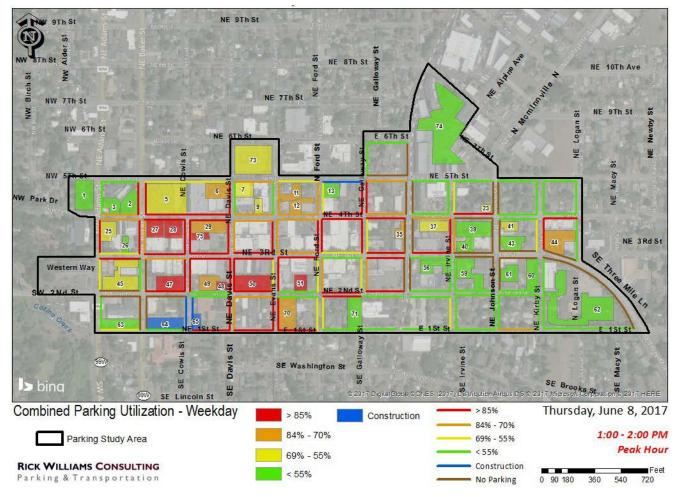
CONDITION OF APPROVAL #6: The applicant shall evaluate the existing sanitary sewer system onsite for defects that allow inflow and infiltration (I&I) of rain water into the sanitary sewer system. The city has an aggressive I&I program that specifically targets aging sewer laterals. Prior to the issuance of a building permit, the applicant shall revise the plans to show that the existing sewer laterals that serve the buildings, will be video inspected and any defects found in the lateral, will be repaired or replaced. Contact the City Engineering Department for further information and assistance.

CONDITION OF APPROVAL #7: Prior to submittal for building demo permit provide Engineering wit detailed demolition plans for review and approval.

26.00 The size of, scale of, and market for commercial uses shall guide their locations. Large-scale, regional shopping facilities, and heavy traffic-generating uses shall be located on arterials or in the central business district, and shall be located where sufficient land for internal traffic circulation systems is available (if warranted) and where adequate parking and service areas can be constructed.

FINDING: SATISFIED. The replacement plan project will be located in the Central Business District. The Transportation Impact Analysis provided as part of the application indicates that all intersections studied perform within mobility standards with the project as developed. No mitigation measures were identified.

Parking in the core downtown area is limited. However, a utilization study conducted in 2017 identified that parking on Ford Street between 3rd and 4th Streets was maximized at the peak hour of a weekday. Although the McMinnville Municipal Code does not require the provision of off-street parking for new developments on this site, the replacement project is providing 67 off-street parking stalls in an underground parking structure.



(City of McMinnville, Oregon, Downtown Strategic Parking Management Plan, March 27, 2018, page 17)

GOAL IV 4: TO PROMOTE THE DOWNTOWN AS A CULTURAL, ADMINISTRATIVE, SERVICE, AND **RETAIL CENTER OF McMINNVILLE.**

Downtown Development Policies:

- 36.00 The City of McMinnville shall encourage a land use pattern that:
 - 1. Integrates residential, commercial, and governmental activities in and around the core of the city;
 - 2. Provides expansion room for commercial establishments and allows dense residential development;
 - З. Provides efficient use of land for adequate parking areas;
 - 4. Encourages vertical mixed commercial and residential uses; and,

Attachment 3: Public Testimony

Attachments: (Located at Gwendolyn Hotel (HL 6-22, HL 7-22, HL 8-22, and DDR 2-22) - 609, 611 and 619 NE Third Street McMinnville Oregon and on file with the Planning Department)

Application and Attachments (Provided August 9, 2022) Attachment 1: Supplemental Materials (Provided November 4, 2022) Supplemental Materials (Provided December 15, 2022, and December 19, 2022) Attachment 2: Department/Agency Comments

5. Provides for a safe and convenient auto-pedestrian traffic circulation pattern. (Ord.4796, October 14, 2003)

FINDING: SATISFIED.

37.00 The City of McMinnville shall strongly support, through technical and financial assistance, the efforts of the McMinnville Downtown Steering Committee to implement those elements of Phase II of the "Downtown Improvement Plan" that are found proper, necessary, and feasible by the City. (Ord.4796, October 14, 2003)

FINDING: NOT APPLICABLE. Phase II of the Downtown Improvement Plan is a list of public improvement projects that are not associated with this application.

38.00 The City of McMinnville shall encourage the renovation and rehabilitation of buildings in the downtown area, especially those of historical significance or unique design.

FINDING: SATISFIED. The City provides grants and loans to encourage the renovation and rehabilitation of buildings in the downtown area.

44.00 The City of McMinnville shall encourage, but not require, private businesses downtown to provide offstreet parking and on-site traffic circulation for their employees and customers.

FINDING: SATISFIED. The replacement plan project is providing an off-street underground parking structure with 67 parking stalls.

GOAL VI 1: TO ENCOURAGE DEVELOPMENT OF A TRANSPORTATION SYSTEM THAT PROVIDES FOR THE COORDINATED MOVEMENT OF PEOPLE AND FREIGHT IN A SAFE AND EFFICIENT MANNER.

127.00 The City of McMinnville shall encourage the provision of off-street parking where possible, to better utilize existing and future roadways and rights-of-way as transportation routes.

FINDING: SATISFIED. The replacement plan project is providing an off-street underground parking structure with 67 parking stalls.

- 132.40.05 Conditions of Approval–In accordance with the City's TSP and capital improvements plan (CIP), and based on the level of impact generated by a proposed development, conditions of approval applicable to a development application should include:
 - 1. Improvement of on-site transportation facilities,
 - 2. Improvement of off-site transportation facilities (as conditions of development approval), including those that create safety concerns, or those that increase a facility's operations beyond the City's mobility standards; and
 - 3. Transportation Demand Management strategies. (Ord. 4922, February 23, 2010)

Attachments: (Located at <u>Gwendolyn Hotel (HL 6-22, HL 7-22, HL 8-22, and DDR 2-22) - 609, 611 and 619 NE Third Street</u> <u>McMinnville Oregon</u> and on file with the Planning Department)

FINDING: SATISFIED. Due to the size of the replacement plan project, the City required the applicant to provide a Transportation Impact Analysis that identified no need for mitigating measures with the development of the project.

132.46.00 Low impact street design, construction, and maintenance methods should be used first to avoid, and second to minimize, negative impacts related to water quality, air quality, and noise in neighborhoods. (Ord. 4922, February 23, 2010)

FINDING: SATISFIED WITH CONDITION OF APPROVAL #8:

CONDITION OF APPROVAL #8: The Applicant shall demonstrate its design and construction methods will avoid, and then minimize negative impacts related to water and air quality given the onsite and off-site hazards caused by the known hazardous spills associated with the site.

142.00 The City of McMinnville shall insure that adequate storm water drainage is provided in urban developments through review and approval of storm drainage systems, and through requirements for connection to the municipal storm drainage system, or to natural drainage ways, where required.

FINDING: SATISFIED WITH CONDITION OF APPROVAL #9:

CONDITION OF APPROVAL #9: The Applicant shall demonstrate that storm water collection, detention, and drainage is constructed and maintained to restrict negative consequences and minimize adverse effects from the known underground pollution onsite and off-site areas caused by the owner of the site.

- 151.00 The City of McMinnville shall evaluate major land use decisions, including but not limited to urban growth boundary, comprehensive plan amendment, zone changes, and subdivisions using the criteria outlined below:
 - 1. Sufficient municipal water system supply, storage and distribution facilities, as determined by McMinnville Water and Light, are available or can be made available, to fulfill peak demands and insure fire flow requirements and to meet emergency situation needs.
 - 2. Sufficient municipal sewage system facilities, as determined by the City Public Works Department, are available, or can be made available, to collect, treat, and dispose of maximum flows of effluents.
 - 3. Sufficient water and sewer system personnel and resources, as determined by McMinnville Water and Light and the City, respectively, are available, or can be made available, for the maintenance and operation of the water and sewer systems.
 - 4. Federal, state, and local water and waste water quality standards can be adhered to.
 - 5. Applicable policies of McMinnville Water and Light and the City relating to water and sewer systems, respectively, are adhered to.

FINDING: SATISFIED WITH CONDITION OF APPROVAL #10:

CONDITION OF APPROVAL #10: The Applicant shall demonstrate how it will comply with all federal, state and local water and wastewater quality standards, given the DEQ LUST case regarding a hazardous gasoline spill on the site and the deficiencies noted in the Record.

GOAL X 1: TO PROVIDE OPPORTUNITIES FOR CITIZEN INVOLVEMENT IN THE LAND USE DECISION MAKING PROCESS ESTABLISHED BY THE CITY OF McMINNVILLE.

- GOAL X 2: TO MAKE EVERY EFFORT TO ENGAGE AND INCLUDE A BROAD CROSS SECTION OF THE COMMUNITY BY MAINTAINING AN ACTIVE AND OPEN CITIZEN INVOLVEMENT PROGRAM THAT IS ACCESSIBLE TO ALL MEMBERS OF THE COMMUNITY AND ENGAGES THE COMMUNITY DURING DEVELOPMENT AND IMPLEMENTATION OF LAND USE POLICIES AND CODES.
- Policy 188.00 The City of McMinnville shall continue to provide opportunities for citizen involvement in all phases of the planning process. The opportunities will allow for review and comment by community residents and will be supplemented by the availability of information on planning requests and the provision of feedback mechanisms to evaluate decisions and keep citizens informed.

APPLICANT'S RESPONSE: None.

FINDING: SATISFIED. The process for a Certificate of Approval for Demolition provides an opportunity for citizen involvement throughout the process through the public notice and the public hearing process. Throughout the process, there are opportunities for the public to review and obtain copies of the application materials and the completed staff report prior to the advertised public meeting(s). All members of the public have access to provide testimony and ask questions during the public review and meeting process.

McMinnville Municipal Code

The following Sections of the McMinnville Municipal Code (MMC) provide criteria applicable to the request:

Chapter 17.03. General Provisions

17.03.020 Purpose. The purpose of this ordinance is to encourage appropriate and orderly physical development in the City through standards designed to protect residential, commercial, industrial, and civic areas from the intrusions of incompatible uses; to provide opportunities for establishments to concentrate for efficient operation in mutually beneficial relationship to each other and to shared services; to provide adequate open space, desired levels of population densities, workable relationships between land uses and the transportation system, and adequate community facilities; to provide assurance of opportunities for effective utilization of the land resource; and to promote in other ways public health, safety, convenience, and general welfare.

APPLICANT'S RESPONSE: None.

FINDING: SATISFIED. The purpose of the Zoning Ordinance is met by the proposal as described in the Conclusionary Findings contained in this Decision Document.

Page 64

<u>17.65.010</u> Purpose. Districts, buildings, objects, structures, and sites in the City having special historical, architectural, or cultural significance should be preserved as a part of the City's heritage. To this end, regulatory controls and administrative procedures are necessary for the following reasons:

A. Stabilize and improve property values through restoration efforts;

APPLICANT RESPONSE: The applicant proposes to make a substantial investment in downtown McMinnville through the development of a new luxury lodging option. See Table 2 for current assessed value and market value of the buildings. Note that Assessed Value is lower than Real Market Value due to Measures 5 and 50, which limit the increase in assessed value to 3 percent per year. As a result, there is a difference of almost \$500,000 between the assessed value and the real market value of these buildings. See Table 2.

Site	2021 Assessed Value	2021 Real Market Value
609 NE 3 rd Street	\$515,480	\$664,643
611 NE 3 rd Street	\$742,760	\$1,010,601
611 NE 3 rd Street BPP	\$41,333	\$41,333
619 NE 3 rd Street	\$482,993	\$556,964
Total	\$1,782,566	\$2,273,541

Table 2 2	2021 Assessed	and Market Value	e of Buildings
-----------	---------------	------------------	----------------

Source: Yamhill County Assessor

The assessed value "resets" at the time of redevelopment. The applicant estimates that the new development will have a real market value of approximately \$60,000,000, which would result in a significant increase in taxes paid to the City and funding for urban renewal area projects. In addition, the hotel would increase the lodging taxes collected by the City.

The proposed development will increase the value of the subject properties; it is reasonable to assume that nearby properties will also see an increase in value.

FINDING: NOT SATISFIED. This application is for a demolition permit and not a restoration project.

B. Promote the education of local citizens on the benefits associated with an active historic preservation program;

APPLICANT RESPONSE: The proposed development will attempt to incorporate significant components of the existing building at 609 NE 3rd Street. The applicant team intends to promote the history of the site and its importance to the development of McMinnville. The specific approach is to be determined and will be defined in coordination with community members and groups.

FINDING: SATISFIED WITH CONDITION OF APPROVAL #11. One of the challenges of restoring historic properties in downtown McMinnville is the differential between the market value of the land/property and the costs of rehabilitating a historic structure that has experienced minimal code upgrades over its lifetime with the community value of maintaining low lease rates to support local businesses. In many cases, the proforma is not yielding the necessary returns for a successful project.

CONDITION OF APPROVAL #11: Prior to the approval of a demolition permit, the applicant will commission a study on what needs to happen in McMinnville relative to market costs to achieve the community value of historic property rehabilitation/restoration with low lease rates to support local businesses.

C. Foster civic pride in the beauty and noble accomplishments of the past;

APPLICANT RESPONSE: The existing buildings are utilitarian and were originally developed as functional structures. The applicant intends to incorporate components of the original buildings into the new building as appropriate and as determined through coordination with community members and groups. Examples of information that could be incorporated into the new development include plaques or other historic markers with information about the builders of the structures.

FINDING: SATISFIED.

D. Protect and enhance the City's attractions for tourists and visitors; and

APPLICANT RESPONSE: As noted elsewhere in this narrative, The Gwendolyn is intended to advance the City's economic development goals by expanding the lodging options in downtown McMinnville. A signature restaurant is planned for the ground floor, which may be an additional draw for visitors who are not spending the night. The proposed building will establish a gateway effect at NE 3rd and Ford streets and complement the three-story buildings on each corner.

FINDING: SATISFIED WITH CONDITION OF APPROVAL #12.

CONDITION OF APPROVAL #12: The replacement plan project must not only meet the minimum standards of Section 17.59, Downtown Design Guidelines, McMinnville Municipal Code, but it must enhance the overall historic sense of place of downtown McMinnville by replicating the form and design of the building stock on Third Street.

E. Strengthen the economy of the City.

APPLICANT RESPONSE: The proposed development is intended to enhance the City's attractions for tourists and visitors by providing space for new specialty retail and commercial services, creating a destination for visitors to nearby wineries, and providing employment opportunities for up to 60 employees. The proposed hotel will provide a luxury boutique lodging option along with a meeting/conference room that will serve guests and community members.

FINDING: SATISFIED

<u>**17.65.040**</u> Certificate of Approval Process. A property owner shall obtain a Certificate of Approval from the Historic Landmarks Committee, subject to the procedures listed in Section 17.65.050 and Section 17.65.060 of this chapter, prior to any of the following activities:

A. The alteration, demolition, or moving of any historic landmark, or any resource that is listed on the

Attachments: (Located at <u>Gwendolyn Hotel (HL 6-22, HL 7-22, HL 8-22, and DDR 2-22) - 609, 611 and 619 NE Third Street |</u> <u>McMinnville Oregon</u> and on file with the Planning Department)

National Register for Historic Places;

- 1. Accessory structures and non-contributing resources within a National Register for Historic Places nomination are excluded from the Certificate of Approval process.
- B. New construction on historical sites on which no structure exists;
- C. The demolition or moving of any historic resource.

APPLICANT RESPONSE: The proposal includes the demolition of a historic landmark (609 NE 3rd Street) and two contributing buildings within the McMinnville Downtown Historic District, and replacement of all three structures with a new building. As such, the provisions of this section are applicable.

FINDING: SATISFIED. The proposal includes the demolition of a resource on the National Register of Historic Places that is considered a Primary Significant Contributing Resource. Per 17.65.040(A), section 17.65.050 of the McMinnville Municipal Code applies. The applicant has applied for a Certificate of Demolition.

17.65.050 Demolition, Moving, or New Construction. The property owner shall submit an application for a Certificate of Approval for the demolition or moving of a historic resource, or any resource that is listed on the National Register for Historic Places, or for new construction on historical sites on which no structure exists. Applications shall be submitted to the Planning Department for initial review for completeness as stated in Section 17.72.040 of the McMinnville Zoning Ordinance. The Historic Landmarks Committee shall meet within thirty (30) days of the date the application was deemed complete by the Planning Department to review the request. A failure to review within thirty (30) days shall be considered as an approval of the application.

APPLICANT'S RESPONSE: None.

FINDING: SATISFIED. The applicant filed an application and request to demolish 609 NE Third Street that is designated as a Significant resource on the Historic Resources Inventory. The application was reviewed by the Historic Landmarks Committee within 30 days of the application being deemed complete.

17.65.050 Demolition, Moving, or New Construction.

A. The Historic Landmarks Committee may approve, approve with conditions, or deny the application.

APPLICANT'S RESPONSE: None.

FINDING: SATISFIED. The Historic Landmarks Committee issued a decision that approved, approved with conditions or denied the application.

B. The Historic Landmarks Committee shall base its decision on the following criteria:

17.65.050(B)(1). The City's historic policies set forth in the comprehensive plan and the purpose of this ordinance;

APPLICANT'S RESPONSE: The purpose of this ordinance is addressed in the responses to subsection 17.65.010 (in the narrative). The relevant Comprehensive Plan policies are addressed in Section 5 of the narrative. The applicant has demonstrated that the proposed development meets this criterion.

Attachments: (Located at <u>Gwendolyn Hotel (HL 6-22, HL 7-22, HL 8-22, and DDR 2-22) - 609, 611 and 619 NE Third Street |</u> <u>McMinnville Oregon</u> and on file with the Planning Department)

FINDING: NOT SATISFIED. Most of the City's historic policies in the comprehensive plan focus on the establishment of the Historic Landmarks Committee, public awareness of historic preservation, and other activities for the City to pursue to increase documentation of historic resources. However, the goal most specifically related to historic preservation is as follows:

Goal III 2: To preserve and protect sites, structures, areas, and objects of historical, cultural, architectural, or archaeological significance to the City of McMinnville.

Per the analysis above, this application achieves some of the purpose statements but not all due to the fact that it is a demolition project and not a preservation/rehabilitation/restoration project.

The focus of the comprehensive plan goal and the purpose of the Historic Preservation chapter are to preserve structures that have special historical or architectural significance through restoration efforts. A demolition clearly does not meet that intent. The Historic Landmarks Committee, after reviewing the evidence and hearing the public testimony, decided that other criteria for the consideration of the demolition were satisfied and therefore the demolition was approved with conditions.

17.65.050(B)(2). The economic use of the historic resource and the reasonableness of the proposed action and their relationship to the historic resource preservation or renovation;

APPLICANT'S RESPONSE (Original Application): There are three potential approaches to using or repurposing the site:

- Do nothing: continue to operate the buildings as currently operated
- Renovation/Change of use: upgrade the buildings to accommodate a change of use to commercial or retail uses
- Redevelop: Replace the existing buildings with a new development.

Each approach is described in more detail below.

Do Nothing

The current amount of income from the tenants is unknown, but it is assumed that the owners' land costs are lower than the eventual purchase price, as they have owned the properties for many years.

If a buyer were to purchase the properties and retain the current tenants at the current rents, it is likely that the new owner would face challenges keeping up with the maintenance needs of these buildings. As noted in the structural report included as Appendix C, there are areas of damage that have not been repaired to date, presumably due to cost and availability of financial resources.

Renovation/Change of Use

The applicant has indicated that this cost to fully renovate the buildings would be approximately \$12,025,000 inclusive of land cost, soft costs, and hard costs. Tenant improvements would cost an additional \$35 per sq. ft, for a total project cost of \$12,806,200. The achievable rents would be \$25 per sq. ft., with approximately 22,320 sq. ft. of rentable area, or \$558,000 effective gross income per year. Operating expenses are assumed at 38 percent of gross income, along with mortgage loan interest. The net operating income (NOI) including debt service would be (\$111,861) a year, or a loss of \$111,861 each year.

Attachments: (Located at <u>Gwendolyn Hotel (HL 6-22, HL 7-22, HL 8-22, and DDR 2-22) - 609, 611 and 619 NE Third Street</u> <u>McMinnville Oregon</u> and on file with the Planning Department)

In this scenario, it would take the project approximately 40 years to recoup the initial rehabilitation cost and start making a profit. This would be unable to receive funding from a bank or investor and therefore is highly unlikely, if not impossible.

Redevelopment

The applicant proposes redevelopment of the site with a mixed-use commercial building. This cost is estimated at approximately \$60,000,000 including land cost, soft costs, hard costs, finance fees, broker fees, pre-opening costs, marketing, etc. Lease rates are estimated at \$25 per sq. ft. triple-net/NNN, the same as in the renovation/change of use scenario, but most of the income would be generated by the hotel uses on upper floors

APPLICANT SUPPLEMENTAL RESPONSE (November 4, 20220: The applicant has provided the following additional information as described in Attachments 4-8:

- Phillip Higgins, a licensed commercial real estate broker, has provided a memo addressing existing net income, net income of a fully-leased building at market rate, and an evaluation of the existing rental/lease market. This memo includes high-level profit and loss information. See Attachment 4.
- 2022 Yamhill County Tax Assessor data including Assessed Value, Taxable Value, and Real Market Value and property taxes paid between 2018 and 2022 has been provided. See Attachment 5.
- An estimate of the cost of rehabilitation of the property from Hugh Construction, which is an
 entity separate from Hugh Development, provided the enclosed pro-forma showing the costs
 and likely returns from rehabilitation of the three structures. While no other contractors could
 provide an estimate without a more developed renovation plan set, the contractors Hugh
 consulted confirmed that Hugh Construction's estimate was reasonable. See Attachment 6.
- A report of available economic incentives for rehabilitation of the existing buildings is included as Attachment 7.
- A report by Johnson Economics comparing the economic value of the project vs. preservation of the buildings is enclosed as Attachment 8.

The following table, provided by Hugh Construction, further defines the findings included in Attachment 6:

	Current Results	ldeal Results (Gwendolyn Hotel)
Cash on Cash return	3%	23%
Unlevered IRR	-9.10%	13%
Levered IRR	0%	26.80%
Equity Multiple	0.82x	4.11x

Attachments: (Located at <u>Gwendolyn Hotel (HL 6-22, HL 7-22, HL 8-22, and DDR 2-22) - 609, 611 and 619 NE Third Street</u> <u>McMinnville Oregon</u> and on file with the Planning Department)

APPLICANT'S RESPONSE (December 15, 2022): The Application proposes demolition of the three structures discussed above in order to allow it to construct the Gwendolyn Hotel. The economic value of the three buildings and their future use case are substantially limited. When compared to the potential economic value of the proposed hotel, the economic factors weight in favor of demolition for all three buildings.

While certainly not a model of linguistic clarity, 17.65.050(8)(2) appears to get at the comparative economic value when compared to the historic value of the buildings proposed for demolition. It appears to also evaluate the comparative economic value of the buildings if preserved or renovated.

The potential economic value of the Gwendolyn Hotel is addressed in Exhibit 5 (Economic Value of Structures in Downtown McMinnville, Oregon, Johnson Economics, November 2, 2022), and can be summarized as follows:

- Total project value: \$59,735,000
- Construction cost: \$36,500,000
- Annualized property tax project: \$576,197 (2026), \$590,602 (2027), \$605,367 (2028).

In comparison, a preservation use case (with similar occupancies and no renovation) are of very limited future value. Phillip Higgins, a licensed commercial real estate broker, has provided a memo addressing existing net income, net income of a fully-leased building at market rate, and an evaluation of the existing rental/lease market. This memorandum includes projected profit and loss information. Exhibit 7 (McMinnville Lease rates, 609, 611 and 619 NE Third, McMinnville, Phillip Higgins, November 2, 2022). Mr. Higgins findings are summarized below:

"Combined rents across all 3 properties are \$11,365 (assuming fully occupied) or \$136,380 annual gross. The owners did not report taxes, insurance, utility costs, but an easy assumption is that a buildings operating costs are 45-55% of the gross revenue. Using the lower ratio: \$243,280 -45% = \$75,009 Net operating income. At a 6% CAP rate this would result in a [current] Market Value of \$1,250,150."

Mr. Higgins notes that the lease rates result in a net operating income is roughly \$75,000 annually, before any loan service, tenant improvements, or major repairs:

"The Current Market Valuation excludes any debt service, excludes tenant improvements, excludes any cost to bring the buildings up to current occupancy standards/ code compliance, with the addition of these line items the [net operating income] would shrink significantly below lender underwriting standards for OCR/ Debt Coverage Ratios for income to payments."

Based on this analysis, the buildings in their current form are of little or no net economic value to a new owner, given the need to service acquisition debt at their current value. Stated simply, the cost of debt and tenant improvements is likely so near the net operating income that a sound financial institution is unlikely to lend on such an acquisition with an as-is use case.

Even so, the July 29, 2022 HHPR Report (Exhibit 3) demonstrates that significant work must be done on these buildings in order for them to remain viable even for this use case. Necessary repairs would include the following:

- "The 2nd level of the 609 Building would require repair and remediation should that space be occupied.
- The 2nd level of the 611 Building would require repair and remediation should that space be occupied.
- As noted in the General Conditions section, each of the three buildings have structural conditions that we recommend be further analyzed for possible remedial actions should they remain.

o This includes the roof truss node that is out of plane in the 609 Building, the removed built up floor beam in the 611 Building, and the rotten truss bearing in the 619 Building.

• Additionally, all three buildings have sections of the roof framing that is deteriorated and requires repair."

While there are some grants and historic preservation tax credits that may be available, work to bring the buildings back into a sound condition is likely in the hundreds of thousands of dollars. The primary historic tax benefit, the "Special Assessment of Historic Property Program" is no longer available for the 609 and 611 Buildings. The most beneficial available federal program, the Federal Historic Tax Preservation Tax Incentive Program, provides a 20% income tax credit. With a current federal income tax rate of 21%, this would yield only about \$5,700 per year for all three buildings collectively, and this assumes that the gross income from these properties would otherwise be fully taxable. State grants for particular historic buildings generally yield a maximum \$20,000. Exhibit 8 (Memorandum Regarding Historic Preservation Incentives, Otak, October 31, 2022.) All of this assumes successful competition for such grants, which is certainly not a guarantee given the diminished historic character of these buildings. In summary, there is no reason to believe that historic grant programs and tax credits will be even close to sufficient to provide the repairs identified in the HHPR report.

Upgrading the buildings to a different use would almost certainly require seismic upgrades. To explore an alternative use case that would preserve but reuse the buildings for a hotel, the Applicant engaged its subsidiary Hugh Construction Company to prepare a financial pro-forma for re-use of the buildings as a hotel with ground-floor retail.⁴ This is enclosed as Exhibit 6 (Construction Cost Estimate and Financial Model for Re-Use of Historic Buildings, Hugh Construction, November 2022). The key findings are as follows:

- The base construction costs are anticipated to be \$11,430,000, with a total project cost of roughly \$20,000,000, excluding land acquisition.
- The total construction costs, along with soft costs and land acquisition costs are anticipated to be \$24,994,838.

- Attachment 1:
 Application and Attachments (Provided August 9, 2022)

 Supplemental Materials (Provided November 4, 2022)

 Supplemental Materials (Provided December 15, 2022, and December 19, 2022)

 Attachment 2:
 Department/Agency Comments
- Attachment 3: Public Testimony

⁴ While no other contractors could provide an estimate without a more developed renovation plan set, the contractors Hugh consulted confirmed that Hugh Construction's estimate was reasonable.

Attachments: (Located at <u>Gwendolyn Hotel (HL 6-22, HL 7-22, HL 8-22, and DDR 2-22) - 609, 611 and 619 NE Third Street |</u> <u>McMinnville Oregon</u> and on file with the Planning Department)

• Due to the limited number of rooms, high cost of historic rehabilitation and retrofit, and debt service, the total net operating income from the project will be approximately \$813,419, with an annual cash flow of only \$516,922. Note that this is before debt service. Net cash flow from the property as a whole is negative, with cash investments in the negative throughout the period to fiscal year 2032, as demonstrated by the cash income statement on pg. 8 of Exhibit 6 (Construction Cost Estimate and Financial Model for Re-Use of Historic Buildings, Hugh Construction, November 2022).

Considering this alternative program, the Johnson Economic Study dated Nov. 2, 2022 analyzed the potential returns as follows:

"Renovation of the site for lodging uses would require a significant investment in restoration to bring the structure into conformance with current code. The estimated current costs to develop this program is just under \$20 million in current dollars (excluding acquisition), with an overall cost of roughly \$25 million. The projected net operating income at stabilization is estimated at \$580,500, representing a 2.3% return on cost."

"The estimated capitalization rate for this type of project is likely in the 6.5% to 7 .5% range. Assuming a 7 .0% cap rate, the estimated value of the project would only be \$8.3 million in this configuration, roughly a third of estimated costs.

While the assumptions may shift, renovation of the current structure for retail and hotel space is highly unfeasible."

"Renovation of the structure does not provide the owner with a "reasonable economic use". There would be no expectation that the property owner or a rational developer would pursue this project as a renovation."

The upshot of the above discussions is that there is no rational economic value to a rehabilitation and reuse case for the buildings.

CITY RESPONSE: The applicant has provided the requested information to determine if rehabilitation of the structure is financially feasible within the existing McMinnville market. Based on the structure's construction needs (not just to meet existing building codes but to structurally maintain the existing uses within the building), the amount of leasable space within the existing McMinnville market does not support the acquisition and rehabilitation of the property.

17.65.050(B)(3). The value and significance of the historic resource;

APPLICANT'S RESPONSE: An evaluation of the significance of the buildings is provided in Section 3 of this narrative. This section provides additional information.

The McMinnville Downtown Historic District was evaluated in 1983/1984 and was listed on the National Register of Historic Places in 1987. The Historic District nomination included a description of each property including its date of construction, initial use, changes (alterations) over time, and mention of multiple owners up to the time of nomination. Each building was deemed to be distinctive, significant, contributing, or noncontributing to the historic significance of the District. The individual building

Attachments: (Located at <u>Gwendolyn Hotel (HL 6-22, HL 7-22, HL 8-22, and DDR 2-22) - 609, 611 and 619 NE Third Street</u> <u>McMinnville Oregon</u> and on file with the Planning Department)

descriptions describe the significance of the historic resource and the role of each building in the larger context of specific timeframes.

As described in the McMinnville HRI and the Historic District nomination, the greatest period of downtown development occurred from approximately 1884-1905. The buildings from this period are still easy to identify to this day. Their size, style (often Italianate), quality of materials, and intricate detailing set them apart from buildings that came later. The second period of downtown development occurred between 1904-1928. Many buildings constructed during this time were functional, pragmatic buildings that were intended to serve the automobile. Many of the buildings in the eastern part of downtown, including the three buildings proposed for demolition, were initially constructed as automobile garages or service shops.

The proposal requests demolition of 3 buildings within the McMinnville Downtown Historic District. The building at 609 NE 3rd Street is listed as a Primary Significant Contributing resource on the City's HRI, and is defined by that designation as a Historic Landmark. The applicant is requesting the demolition of these 3 buildings for a replacement building that will implement and advance the future vision for Downtown McMinnville.

Building Descriptions

609 NE 3rd Street

The building at 609 NE 3rd Street (609 East Third Street at the time of the HRI) is commonly known as O'Dell's and is identified by its Special Assessment Program number, B865 (a Primary Contributing Resource), in the City's HRI. The HRI does not identify the architectural style, but the 1987 National Historic District nomination describes the architecture as Commercial. The year of construction is noted as 1904 with alterations in 1933 and 1955.

After the HRI and Historic District listing, the building was further renovated.

According to the HRI, its original use was as a garage and the architect is unknown. This original use explains the large series of 8-ft. deep wooden trusses spanning east/west for the 60 ft. width of the building. A small 35-inch width mezzanine was constructed at the south end of the 100-ft. long structure at some point. As noted in the structural report included as Appendix C, this mezzanine is structurally compromised and is not in use today. Today, the building houses ground floor only offices. The HRI notes:

"This is a stucco-covered square brick building of two stories facing south and situated on a corner. The entire southwest portion of the ground floor is cut-away to accommodate automobiles and gasoline pumps. The roof is flat and only a simple ledge articulates the cornice line. Fixed inset windows of three vertical lights andset-in panels course the second story. Windows on the ground level are large, fixed triple lights with multi-lighted transoms.

The building was erected by prominent lawyer Frank W. Fenton whose name still appears on the door upstairs [as of 1984]. A photograph from 1904 shows the building's exposed brickwork and double row of dentils above the windows. The present cutaway portion was an enclosed storefront.

Attachments: (Located at <u>Gwendolyn Hotel (HL 6-22, HL 7-22, HL 8-22, and DDR 2-22) - 609, 611 and 619 NE Third Street</u> <u>McMinnville Oregon</u> and on file with the Planning Department)

Tony Christianson and Russell Turner had a battery shop in the building prior to the 1920's [sic]; during the 1920's Dick Wilson and Charles Newman ran a Plymouth agency in the building. Odell's who had been in business across the street since 1924, moved to this location in 1933."

The Historic District nomination provides a more detailed description and additional information about the historic occupants:

"This rectangular two-story stuccoed corner building has a flat roof with a raised stucco cornice line. The second floor consists of three bays on Third Street. The two eastern bays contain paired wood sash windows each with three vertical lights. The bay at the western end contains a series of three wooden windows with three vertical lights. Each bay is recessed approximately four inches and each window is recessed another four inches and has a projecting stuccoed sill. The second-floor windows on the west facade are identical in type to those on the Third Street facade but occur in a different configuration. This façade has four bays and the window series from north to south is three, two, one, one. A stuccoed belt course divides the stories. Two piers on the Third Street façade remain intact (one has been removed). The east end of the Third Street ground floor facade contains an intact storefront one bay wide with an original wood frame plat glass window with a six light transom and stuccoed sill and bulkhead. The west end of the Third Street facade has been cut away across two bays and the entrance recessed two bays towards the north. An entrance was installed which faces west and has a wood sash glass and transomed entrance and storefront window. A wood storefront was also installed facing south which has several openings. The south end of the west facade is also cut away and the bay is divided by the addition of a new pier. The three remaining bays on this façade are divided by piers which extend from the cornice through to the ground. Next to the cut away bay (north) is an original wooden storefront window with a four-light transom and stucco bulkheads and sills. The next bay to the north contains a five-light transom and plate glass window divided into three vertical lights. The far north bay contains a wooden garage door.

This building was constructed for Frank W. Fenton, a prominent McMinnville attorney, whose photograph still appears upstairs. A photograph dating from 1904 shows the building has exposed brickwork and a double row of dentils above the windows. The present-day cutaway portion was an enclosed storefront. Prior to the 1920's [sic], Tony Christianson and Russell Turner had a battery shop in the building. Dick Wilson and Charles Newman ran a Plymouth agency in the building in the 1920's [sic]. Odell's Garage moved to this location in 1933."

At the time of the HRI, according to the accompanying photo, the building was still occupied by O'Dell's. According to historicmac.com, the News-Register moved into the adjacent property in 1976 and the O'Dell Building in 1981, and remodeled the O'Dell Building in 2001 through the SHPO Special Assessment Program. This remodel appears to have enclosed the previous cut-away at the southwest corner of the building and added fabric awnings above the transom windows. The upper level of the building appears to be relatively unchanged.

FINDING: The historic significance of the property is questionable due to the amount of modifications that have occurred. The City concurs that the attributed historic significance identified in the McMinnville Downtown Historic District National Register of Historic Places nomination for 609 NE Third Street as a Primary Significant Contributing resource in the district is misrepresented due to the amount of modifications that have occurred on the property.

Attachments: (Located at <u>Gwendolyn Hotel (HL 6-22, HL 7-22, HL 8-22, and DDR 2-22) - 609, 611 and 619 NE Third Street</u> <u>McMinnville Oregon</u> and on file with the Planning Department)

17.65.050(B)(4). The physical condition of the historic resource;

APPLICANT'S RESPONSE (Original Application): As described in the structural evaluation included as Appendix C, existing buildings are in adequate physical condition for their existing uses as offices. However, a change of occupancy of these buildings from office to commercial and/or lodging uses would likely require costly seismic updates to each of these buildings.

APPLICANT'S RESPONSE (December 15, 2022): HHPR 's Existing Building Summary identified a number of structural issues with these buildings, which are explained in detail below. Its general conclusions are that the buildings need significant work soon: "If we were in a position to advise the building owner, we would recommend that these items be addressed in the very near future." Exhibit 2 (Existing Building Structural Summary, HHPR, November 6, 2022). This is just to get the building back to something resembling their original design structural capacity. All have significant structural issues. For example, the 609 Building has a major truss that must be replaced. The 611 Building has load-bearing laminated beams that have been cut. Most of the roof trusses in the 619 Building are rotten where they intersect the party wall along the 611 Building. All of these conditions must be addressed.

The buildings are also all constructed of unreinforced masonry. Exhibit 2 (Existing Building Structural Summary, HHPR, November 6, 2022) provides a detailed literature review explaining why seismic reinforcement of these buildings is advisable, and concludes as follows:

"Like other similar URM buildings, the three buildings under review in this repo1t would have the potential for similar failure points. Generally, these failure points could be attributed to the lack of ductility associated with URM construction and the lack of positive connections between the floor and roof framing and the walls of the structure. The anticipated failure points could be:

- · In plane shear failure of the URM walls
- Out of plane bending failure of the URM walls
- · URM walls pulling away from the roof or floor framing resulting in roof or floor collapse

Given their higher risk profile, URM buildings represent a unique and complicated challenge to the structural engineering community, to the building owners and to the community at large."

It is important to recognize that any significant changes to these buildings (such as significant tenant improvement) would likely trigger seismic retrofit to some degree. This is a likely scenario, for example, if the upper floors of the 609 and 611 Buildings are put back into use and qualify as an "alteration." Also, changes in occupancy and structural alterations (such as those required to address the buildings' identified structural problems) would likely trigger additional upgrades under the Existing Building Structural Code, as adopted by the State Building Codes division.

The costs of such upgrades are likely infeasible for these buildings in their current occupancy; as explained by the Western States Seismic Policy Council, "upgrading existing buildings to resist earthquake forces is more expensive than meeting code requirements for new construction."

Attachments: (Located at <u>Gwendolyn Hotel (HL 6-22, HL 7-22, HL 8-22, and DDR 2-22) - 609, 611 and 619 NE Third Street |</u> <u>McMinnville Oregon</u> and on file with the Planning Department)

https://www.wsspc.org/public-policv/legislation/oregon//. This is also demonstrated by the memorandum provided by Mr. Higgins (Exhibit 7, McMinnville Lease rates, 609, 611 and 619 NE Third, McMinnville, Phillip Higgins, November 2, 2022), which demonstrates that such improvements are not financially feasible.

The physical condition of certain building elements-particularly those from the historic period of significance-is provided in the HRA. Exhibit 1 (Historic Resources Assessment, Architectural Resource Group, November 2022). However, the HRA does not characterize the general condition of the buildings as a whole. The physical condition of the buildings is explained below:

609 E 3rd Street. The condition of the building in general was not characterized by the HRA. Condition of the original features of the building are described as follows:

- o "The three original wood storefront windows and transoms, and south, west, and north elevation second-floor windows, are in fair to good condition.
- o The second-floor interior, at the south side of the building, is vacant and has been unused for a significant time period. As noted previously, the windows are in fair to good condition, including original mill work surrounds. Where plaster remains, it is in poor condition.
- o Original wood trusses at the interior appear to be in good condition."

It is notable, however, that a return of the ground-floor facade to its historic character is likely very difficult:

"The brick may have been scarified for application of the stucco, and there may also be areas of wire mesh, wood blocking or other materials added to infill the original corbelled brick configuration. If a return to the original brick appearance were desired, the removal of the stucco would likely require substantial if not full replacement of the underlying brick."

The HHPR Existing Building Summary (Exhibit 2, Existing Building Structural Summary, HHPR, November 6, 2022) identifies the following structural deficiency in the building:

"The most southern roof truss in the building has a top chord node that is out of plane by over 6 inches. This represents a significant structural concern and should be evaluated further with possible remedial actions should the building remain. The remedial action includes installing a new girder and columns to support the truss thereby removing mezzanine and roof loading from the truss."

HHPR's initial structural review of the building, dated July 29, 2022 (Exhibit 3), identified the following identified the following issues:

o "The roof framing over the original 2nd level offices is significantly deteriorated in several locations.

Attachments: (Located at <u>Gwendolyn Hotel (HL 6-22, HL 7-22, HL 8-22, and DDR 2-22) - 609, 611 and 619 NE Third Street</u> <u>McMinnville Oregon</u> and on file with the Planning Department)

- o The south brick wall at the 2nd level offices is deteriorating and the mortar is no longer sound.
- o There are multiple diagonal cracks following the mortar lines at the 2nd level offices.
- o The 1st truss from the south elevation is displaced over 6 inches horizontally at the top which represents a significant structural concern."

The July 29, 2022 HHPR report describes the general condition of the buildings as follows:

- o "Each of the three buildings has portions of brick wall that are in poor condition that would require significant work to remediate including new mortar and the replacement of bricks.
- Each of the three buildings has portions of the roof structure that are rotting and are in poor condition. While it may be that the roofing has been repaired, it does not appear that in certain areas the supporting structure has been repaired. These areas also coincide with areas of the brick wall that are in poor condition
- o The most southern roof truss in the 609 Building has a top chord node that is out of plane by over 6 inches. This represents a significant structural concern and should be evaluated further with possible remedial actions should the building remain. The remedial action includes installing a new girder and columns to support the truss thereby removing mezzanine and roof loading from the truss
- o The removed floor beams distributing roof load in the 611 Building represent a significant structural concern and should be evaluated further with possible remedial actions should the building remain.
- o The rotting bearing points of the roof trusses in the 619 Building represent a significant structural concern and should be evaluated further with possible remedial actions should the building remain."

Based on the information provided in Exhibits 1 (Historic Resources Assessment, Architectural Resource Group, November 2022), 2 (Existing Building Structural Summary, HHPR, November 6, 2022), and 3 (Documentation of Existing Building Structures, HHPR, July 29, 2022), the general condition of the buildings is best characterized as poor or marginal at best, depending on the proposed use case. While the buildings are not "dangerous" (which condition would require removal of the existing tenants), it is clear that significant work must be undertaken to ensure these buildings' future preservation, even if they are not seismically upgraded. Bear in mind that this is the requirement for continued use of the buildings for ground-floor retail or limited-occupancy offices; any more intensive uses will require substantially more structural upgrades. It is also important to note that, under both state and local criteria, the buildings need not be considered "dangerous" in order for their condition to be a major factor in allowing their demolition.

CITY RESPONSE: The applicant argues that the combination of structural issues associated with a lack of building maintenance and investment and the structural costs of reinforcing unreinforced masonry buildings is a significant cost burden for a one or two-story building to overcome. And the city concurs. However, unreinforced masonry buildings are rehabilitated all of the time and lack of maintenance should not be justification for demolition of a historic resource.

FINDING: The physical condition of the building is not a stand-alone reason to allow demolition of the property but however it is part of a collective consideration.

17.65.050(B)(5). Whether the historic resource constitutes a hazard to the safety of the public or its occupants;

APPLICANT'S RESPONSE: Each of the buildings are currently occupied and is assumed to not constitute a hazard to the safety of the public or its occupants.

FINDING: The historic resource is not a hazard to the safety of the public.

17.65.050(B)(6). Whether the historic resource is a deterrent to an improvement program of substantial benefit to the City which overrides the public interest in its preservation;

APPLICANT'S RESPONSE: The current structures are 1- and 2-stories in height and are occupied by office uses. The Gwendolyn Hotel development addresses many of the City's identified economic development needs. The applicant proposes a development program that includes numerous benefits to the City:

- 90-95 luxury hotel rooms designed to accommodate visitors to nearby wineries and tasting rooms
- A ground-floor restaurant
- Ground-floor commercial/retail spaces
- 67 vehicular parking spaces
- A ground-floor meeting room for use by guests and local groups
- A reservable rooftop bar and patio
- A luxury soaking pool on the level 6 roof terrace

On March 12, 2019, the Common Council of the City of McMinnville voted unanimously to adopt the MAC-Town 2032 Economic Development Strategic Plan. The plan established eight important goals. Goal 6 is "Be a leader in hospitality and place-based tourism," and includes a number of goals which are addressed below.

Goal 6.1: Make Downtown the best it can be.

Evaluate current zoning, historical districts and designations, and existing land use patterns, including
underutilized parcels, to ensure that key downtown parcels offer the highest and best use for their
location.

As noted in Section 5 below, the MAC-Town 2032 plan further implements the Comprehensive Plan policies related to the economy. Following adoption of this plan, City staff presented zoning amendments to remove minimum parking requirements from downtown properties to allow new development to

Attachments: (Located at <u>Gwendolyn Hotel (HL 6-22, HL 7-22, HL 8-22, and DDR 2-22) - 609, 611 and 619 NE Third Street</u> <u>McMinnville Oregon</u> and on file with the Planning Department)

maximize the use of downtown parcels. Though not explicitly stated in the plan, allowing redevelopment of the subject site would also allow a key downtown parcel to offer the highest and best use for its location. The permitted height is 80 ft. and a broad range of commercial and residential uses are allowed, which indicates that the subject site was anticipated to be used more intensively in the future.

Goal 6.2: Become the preferred destination for wine related tourism.

 Connect hoteliers and other hospitality professionals in Oregon and elsewhere to local opportunities for high quality additions to McMinnville's current hospitality offerings.

The applicant intends to develop a luxury hotel on this site, which expands McMinnville's current hospitality offerings and addresses this goal.

Goal 6.4: Market and promote McMinnville.

• Work with visit McMinnville and local hoteliers to identify gaps in available conference space and to establish a plan to expand McMinnville's offerings for small and large conferences.

Though the hotel is not intended to be a conference hotel, it will provide a meeting room on the ground floor for hotel guests and members of the community. This addresses a gap in the existing offerings in downtown McMinnville.

In addition to moving the MAC-Town 2032 goals forward, the proposed development will significantly expand the assessed value of the site, which will result in additional tax income for the community and additional funding for the urban renewal area.

The hotel and supportive commercial spaces are anticipated to employ 60 community members, and visitors to the hotel will eat in nearby restaurants and shop in nearby stores. Wine enthusiasts are expected to use the Gwendolyn Hotel as a home base for weekend wine tasting trips in the surrounding areas and for visiting local tasting rooms. Though not required, the proposed development includes below-grade vehicular parking spaces for use by hotel guests.

The corner of NE 3rd and Ford streets is a key corner of downtown McMinnville. The Gwendolyn will provide additional downtown lodging opportunities for people seeking an urban wine country experience.

APPLICANT SUPPLEMENTAL RESPONSE (November 4, 2022): As noted in the land use application narrative dated August 6, 2022, the MAC-Town 2032 Economic Development Strategic Plan includes several relevant goals. The application to these goals focused on the potential of the proposed new Gwendolyn Hotel to implement the MAC-Town 2032 Plan.

Per staff's request, these addition responses focus on how the existing buildings could, or could not, implement the Plan.

Goal 6 : Be a leader in hospitality and place-based tourism

Goal 6.1: Make downtown the best it can be.

Evaluate current zoning, historical districts and designations, and existing land use patterns, including underutilized parcels, to ensure that key downtown parcels offer the highest and best use for their location.

Attachments: (Located at <u>Gwendolyn Hotel (HL 6-22, HL 7-22, HL 8-22, and DDR 2-22) - 609, 611 and 619 NE Third Street |</u> <u>McMinnville Oregon</u> and on file with the Planning Department)

[...]

Following the adoption of the MAC-Town 2032 plan, the City revised its off-street parking and site landscaping requirements to exempt large portions of downtown, allowing more efficient use of the limited area in the downtown core.

Staff does not dispute that the current 1- and 2-story buildings do not represent the highest and best use of the site. The C-3 zone is applied to downtown McMinnville and other commercial areas, and includes a height allowance of 80 ft. The zero setback requirements, off-street parking exemptions, and landscaping exemptions encourage buildings that occupy the entire site. The proposed development will intensify the use of the corner of NE Third and Ford streets and will offer the highest and best use for the site under current zoning regulations.

Goal 6.2: Become the preferred destination for wine-related tourism.

[...]

Connect hoteliers and other hospitality professionals in Oregon and elsewhere to local opportunities for high-quality additions to McMinnville's current hospitality offerings.

"Hospitality" generally includes housing and entertaining visitors, including lodging, food and drink, and activities. Likewise, "local opportunities" typically refer to available properties with willing sellers.

The proposed development includes hotel, restaurant, and retail uses, as well as a rooftop deck and lap pool. The rooftop space will be available for rent for special events and gatherings, filling an identified need in downtown McMinnville.

The existing buildings are available for sale by willing sellers. They do not currently include hospitality uses and cannot be upgraded to accommodate them without triggering substantial seismic and building code upgrades.

As noted in Attachment 6, upgrading the buildings to add 13 hotel guestrooms would cost almost \$25 million, which is not financially feasible. The building could be converted to a wine tasting or food service use, which would trigger the same seismic and building code upgrades noted above and would provide even less income.

Goal 6.4: Market and promote McMinnville.

[...]

Work with Visit McMinnville and local hoteliers to identify gaps in available conference space and to establish a plan to expand McMinnville's offerings for small and large conferences.

The current buildings include small meeting areas to serve the tenants. They do not include conference space or lodging for conference attendees. In order to accommodate conference space, the existing uses would need to be removed or downsized.

Attachments: (Located at <u>Gwendolyn Hotel (HL 6-22, HL 7-22, HL 8-22, and DDR 2-22) - 609, 611 and 619 NE Third Street |</u> <u>McMinnville Oregon</u> and on file with the Planning Department)

Attachment 1:
 Application and Attachments (Provided August 9, 2022)

 Supplemental Materials (Provided November 4, 2022)

 Supplemental Materials (Provided December 15, 2022, and December 19, 2022)

 Attachment 2:
 Department/Agency Comments

 Attachment 3:
 Public Testimony

APPLICANT SUPPLEMENTAL RESPONSE (December 15, 2022): The HLC can find that this factor favors demolition for the following reasons.

As explained in detail in response to OAR 660-023-0200(8)(a), the buildings are listed as contributing to the district primarily due to their dates of construction. All appear to have been constructed (or at least re-constructed) for use as automobile garages and a car dealership and, in the case of the 609 Building, a gas station. The buildings were designed and adapted to this purpose. The buildings have each lost at least half of their historic facades (indeed, the 609 Building has lost its entire original facade), and the upper floors of the 609 and 6II Buildings are unoccupied and have few remaining interior historic finishes. Remaining historic features generally include some window casings on the 609 Building, the parapets on the 611 and 619 Buildings, and some interior features. Otherwise, their remaining characteristics are simply their masses and structural elements. For this reason, their historic value is low after having been substantially compromised prior to establishment of the Downtown Historic District.

There is no evidence that any of these buildings are connected with important historical events. While the 609 Building was built by McMinnville resident Frank W. Fenton, Mr. Fenton was a developer and built several buildings, and there is no evidence that he made personal use of the building for long, if at all. And, this building does not resemble at all its original exterior during the period in which Mr. Fenton might have made use of it. There is also no evidence that these buildings served as community gathering spaces during their periods of historic significance.

Based on the above, the public interest in preservation of these buildings is confined to the fact that they are listed as contributing structures within the Historic District. There are no other factors that reasonably weigh in favor of preservation. On the other hand, they are not remarkable in relation to the other contributing buildings within the Historic District and they retain very little of their respective historically-relevant features, most of which have been covered with stucco or removed. For all of the above reasons, the HLC can find that the public interest in their preservation is low.

- The buildings will require substantial structural repairs to continue to be used for the limited retail and office uses they have been used for since the establishment of the Historic District. Seismic retrofit of the buildings is unaffordable if their current configuration is maintained, and there is no positive return on investment if they were to be rehabilitated for use as a hotel.
- As explained in the HRA, the primary historical value of these buildings is their location, massing, and roof configuration. Assuming that the buildings' massing must be retained for that reason, no owner will be able to meaningfully intensify their uses. This is a further headwind against any substantial repair or seismic upgrade. Therefore, the economic value of the buildings to the City is represented by their current uses, with a Current Market Value of \$1,250,150 for all three buildings, collectively. Exhibit 7 (McMinnville Lease rates, 609, 611 and 619 NE Third, McMinnville, Phillip Higgins, November 2, 2022). This is less than the combined assessed value of the buildings, noted below. Even excluding debt service obligations and tenant improvements, the collective market value

Attachment 1: Application and Attachments (Provided August 9, 2022) Supplemental Materials (Provided November 4, 2022) Supplemental Materials (Provided December 15, 2022, and December 19, 2022) Department/Agency Comments Attachment 2:

Attachments: (Located at Gwendolyn Hotel (HL 6-22, HL 7-22, HL 8-22, and DDR 2-22) - 609, 611 and 619 NE Third Street McMinnville Oregon and on file with the Planning Department)

of the buildings is only \$2,230,066. On the other hand, the projected market value of the Gwendolyn after construction and occupancy in FY 2025 is roughly \$64M after an investment of approximately \$61 M. Exhibit 10 (The Gwendolyn Financial Pro-Forma, December 15, 2022).

The combined assessed value of all three buildings in 2022 is \$1,793,470; at a combined rate of 16.4925 these collectively generate roughly \$29,500 in annual property tax revenue, with roughly \$10,670 of that amount going to the City of McMinnville. Exhibit 9 (2022 Tax Statements). Assuming a standard rate (non-historic) of 16.5854, property taxes after completion and occupancy of the Gwendolyn in 2025 would be \$327,917. Exhibit 10 (The Gwendolyn Financial Pro-Forma, December 15, 2022).

Construction of the Gwendolyn will be a significant draw to McMinnville's downtown, increasing traffic to businesses within the Historic District. Given that this will increase the value of the other buildings in the Historic District, construction of the hotel is likely not only a benefit to the City from a financial perspective, but also a long-term benefit to the district itself. According to the Nov. 2, 2022 Johnson Economics Report, "[t]he proposed new hotel would provide significant economic value on the site, supporting the ongoing positive investment patterns in downtown McMinnville. Keeping the existing structures would effectively preclude new investment on the site, and result in underutilization of the parcels while yielding no economic return.'

• For the above reasons, the HLC can find that the proposed Gwendolyn Hotel is an "an improvement program of substantial benefit to the City." Preservation of these buildings presents a substantial barrier to this program because these buildings must be removed to allow for construction of the Gwendolyn, because they have little to no economic viability for adaptive re-use, and because their value under their current use case is miniscule compared to the proposed development. It is also worth considering that the value of the buildings is likely to decline even in their current or similar tenancies unless structural repairs are made; as explained above, such repairs are likely not financially rational without a more intensive use case for the buildings, which itself may trigger seismic upgrades.

FINDING: The preservation of the buildings would be a deterrent to advancing several goals of the MAC Town 2032 Economic Development Strategic Plan.

17.65.050(B)(7). Whether retention of the historic resource would cause financial hardship to the owner not outweighed by the public interest in the resource's preservation; and

APPLICANT'S RESPONSE (Original Application): As noted in the response to 17.65.050.B.2 above, the cost to retain and renovate the existing buildings to current building code, including seismic upgrades, is significant and unlikely to be undertaken by any purchaser of the property. Retention of the buildings as-is will be unsustainable given the asking sale price, and the cost of renovation of the properties for new or different uses will take 40 years to recoup.

APPLICANT'S RESPONSE (December 15 Application): The public interest in the resource's preservation is not clearly articulated in any adopted document. However, the HLC can find that the public interest in preservation of these buildings is related to their ability to reflect their historical period of

Attachments: (Located at <u>Gwendolyn Hotel (HL 6-22, HL 7-22, HL 8-22, and DDR 2-22) - 609, 611 and 619 NE Third Street |</u> <u>McMinnville Oregon</u> and on file with the Planning Department)

significance. As explained above, these buildings do so to only a limited degree because their facades have been largely replaced. Therefore, the public interest in their preservation should be viewed as reduced as compared to buildings that have not been substantially altered, and such interest is largely a factor of their year of construction.

The public interest in their preservation must necessarily include their ability to serve an economic function to McMinnville's historic Downtown. As explained above, the current economic viability of these buildings and their future prospects are poor. Adaptive re-use is not a realistic option because of the significant structural upgrades that would be required, and re-use of the buildings for the hotel use proposed by the Applicant is not economically feasible.

In view of both of these factors, the public's interest in these buildings' preservation seems limited at best, and low when compared to buildings in the District which have better future economic use prospects or better reflect their original appearance, or both.

The question posed by this criterion was directly evaluated in the Johnson Economics Report (Exhibit 5). This report concludes as follows:

"Keeping the buildings in their current use would negate the requirement to upgrade the structures but would also limit the amount of investment that could be made within triggering the requirement. The buildings have structural deficiencies and obvious deterioration that would need to be addressed prior to re-tenanting in any of the buildings.

Building the hotel above the existing structures would require a complete seismic upgrade of the structures, and new columns to support the hotel would need to penetrate the structures. The cost of this type of structure would be substantially higher than new construction and the resulting development would be significantly less efficient.

As a result of these myriad factors, the retention of the existing structures would cause substantial financial hardship to the owners. Based on our previous experience, the likely cost of the necessary improvements and upgrades would render the cost of space to likely be hundreds of dollars more per square foot than new construction. If the redevelopment was not done and the buildings were kept in their current use without significant upgrades, they would pose a life safety hazard and may not be insurable. The structures are depreciated to a point in which Investments in the structures would be unlikely over time as they would not yield an economic return. As a result the properties would be likely to face an extended period of declining condition and underutilization for the foreseeable future."

This conclusion is consistent with the other information discussed above, which generally demonstrates that the buildings are not likely to generate a meaningful return for Hugh Development with a current or similar tenant mix. This is reflected by the fact that the actual market value when accounting for debt service is actually less than the assessed value of the property. See Exhibits 7 (McMinnville Lease rates, 609, 611 and 619 NE Third, McMinnville, Phillip Higgins, November 2, 2022) and 9 (2022 Tax Statements).

For the above reasons, the HLC can find that retention of the buildings in their current configurations would not just be a financial hardship to the owner, but will likely result in the eventual degradation of the buildings to the point where demolition for safety reasons becomes increasingly likely. These practical

Attachments: (Located at <u>Gwendolyn Hotel (HL 6-22, HL 7-22, HL 8-22, and DDR 2-22) - 609, 611 and 619 NE Third Street |</u> <u>McMinnville Oregon</u> and on file with the Planning Department)

headwinds against continued use of the buildings in their current configurations far outweigh the buildings' relative contribution to the objectives of the Historic District, as discussed above, and therefore outweighs the public's interest in preservation.

FINDING. SATISFIED WITH CONDITION OF APPROVAL #13: Based on the data provided, the City concurs with the applicant, unless another solution can be provided..

CONDITION OF APPROVAL #13: The demolition of the historic resource will be delayed for one hundred twenty (120) days in the interest of exploring reasonable alternatives that include preservation of the buildings and a fair market sale for the property owner. The property will be posted with the pending demolition during the delay period to seek community engagement about reasonable alternatives.

17.65.050(B)(8). Whether retention of the historic resource would be in the best interests of a majority of the citizens of the City, as determined by the Historic Landmarks Committee, and, if not, whether the historic resource may be preserved by an alternative means such as through photography, item removal, written description, measured drawings, sound retention or other means of limited or special preservation.

APPLICANT'S RESPONSE (Original Application): Given the economic and physical benefits of the proposed development, as described elsewhere in this narrative, the HLC can find that the retention of the existing buildings is not in the best interests of a majority of community residents and that redevelopment of the site advances the goals of the community related to the economy, tourism, and energy efficiency. On balance, the proposed development meets or exceeds all relevant policies and regulations.

The architectural and structural team have examined the three buildings extensively, and have listed their deficiencies. See the structural report included as Appendix C. All the alternative means of preservation listed here are possible and acceptable, if directed by the HLC.

As noted previously in this narrative, retaining the buildings in their current state is likely to result in continuing decline in their condition, and renovation of the buildings is cost-prohibitive and will result in a substantial loss for the development team. As noted in the structural report, relocating one or more of these buildings, which technically possible, is extremely complicated and costly and has a high potential for failure due to their construction of unreinforced brick.

APPLICANT'S RESPONSE (December 15, 2022 Application). For the above reasons, the HLC can find that the retention of these three buildings would not be in the best interests of the citizens of the City. These reasons can be summarized as follows:

- The buildings do not reflect their appearance or use during their respective periods of significance.
- The building have few remaining residual historic features charactering the Historic District, aside from their masses, structural frames, and roof lines.
- The buildings have limited value under current uses.
- Current or similar uses are probably unable to generate sufficient value to repair the buildings.

Attachments: (Located at <u>Gwendolyn Hotel (HL 6-22, HL 7-22, HL 8-22, and DDR 2-22) - 609, 611 and 619 NE Third Street |</u> <u>McMinnville Oregon</u> and on file with the Planning Department)

• Adaptive re-use would require seismic upgrades and the buildings cannot be economically used for hospitality.

On the other hand, the economic opportunity for the Historic District presented by the proposed Gwendolyn Hotel far outweighs the limited benefits of building preservation, as discussed above.

Historic features identified by the HRA, such as belt courses and cornices, are emulated by the proposed architectural design of the Gwendolyn. Any moveable historic features of these buildings, such as windows, can be incorporated into the proposed building. The remaining characteristics of the buildings-their massing and roof line-can be easily documented with photographs.

For these reasons, the HLC can find that on balance, retention of these buildings would not be in the best interest of the City's citizens when weighed against the benefits of the proposed Gwendolyn Hotel.

FINDING. SATISFIED WITH CONDITIONS OF APPROVAL #14 and #15: The City concurs with the applicant's findings.

CONDITION OF APPROVAL #14: Prior to demolition the applicant will allow the Yamhill County Historical Society to photo document the building and scavenge any historical artifact associated with the building for preservation as part of their collection.

CONDITION OF APPROVAL #15: Prior to demolition the applicant will provide the City with an archaeological plan describing how the applicant will undertake demolition and excavation with a sensitivity to the potentiality of archaeological resources and if any archaeological resources are discovered how they will be documented and preserved. (Comprehensive Plan Goal III 2 – Historic Preservation)

17.65.070 Public Notice.

- A. After the adoption of the initial inventory, all new additions, deletions, or changes to the inventory shall comply with subsection (c) of this section.
- B. Any Historic Landmark Committee review of a Certificate of Approval application for a historic resource or landmark shall comply with subsection (c) of this section.
- C. Prior to the meeting, owners of property located within 300 feet of the historic resource under consideration shall be notified of the time and place of the Historic Landmarks Committee meeting and the purpose of the meeting. If reasonable effort has been made to notify an owner, failure of the owner to receive notice shall not impair the validity of the proceedings

APPLICANT'S RESPONSE: None.

FINDING: SATISFIED. Notice of the Historic Landmarks Committee's consideration of the Certificate of Approval application was mailed to property owners located within 300 feet of the historic resource. A copy of the written notice provided to property owners is on file with the Planning Department.

17.72.020 Application Submittal Requirements.

Applications shall be filed on forms provided by the Planning Department and shall be accompanied by the following;

Attachments: (Located at <u>Gwendolyn Hotel (HL 6-22, HL 7-22, HL 8-22, and DDR 2-22) - 609, 611 and 619 NE Third Street</u> <u>McMinnville Oregon</u> and on file with the Planning Department)

- A. A scalable site plan of the property for which action is requested. The site plan shall show existing and proposed features, such as access, lot and street lines with dimensions in feet, distances from property lines, existing and proposed buildings and significant features (slope, vegetation, adjacent development, drainage etc.)
- B. An explanation of intent, nature and proposed use of the development, and any pertinent background information.
- C. Property description and assessor map parcel numbers(s).
- D. A legal description of the property when necessary.
- E. Signed statement indicating that the property affected by the application is in the exclusive ownership or control of the applicant, or that the applicant has the consent of all partners in ownership of the affected property.
- *F.* Materials required by other sections of the McMinnville Zoning Ordinance specific to the land use application.
- G. Other materials deemed necessary by the Planning Director to illustrate compliance with applicable review criteria, or to explain the details of the requested land use action.

APPLICANT'S RESPONSE: This submittal includes the required materials.

FINDING: SATISFIED.

17.72.095 Neighborhood Meetings.

- A. A neighborhood meeting shall be required for:
 - 1. All applications that require a public hearing as described in Section 17.72.120, except that neighborhood meetings are not required for the following applications:
 - a. Comprehensive plan text amendment; or
 - b. Zoning ordinance text amendment; or
 - c. Appeal of a Planning Director's decision; or
 - d. Application with Director's decision for which a public hearing is requested.
 - 2. Tentative Subdivisions (up to 10 lots)
 - 3. Short Term Rental
- B. Schedule of Meeting.
 - 1. The applicant is required to hold one neighborhood meeting prior to submitting a land use application for a specific site. Additional meetings may be held at the applicant's discretion.
 - 2. Land use applications shall be submitted to the City within 180 calendar days of the neighborhood meeting. If an application is not submitted in this time frame, the applicant shall be required to hold a new neighborhood meeting.
- C. Meeting Location and Time.
 - 1. Neighborhood meetings shall be held at a location within the city limits of the City of McMinnville.
 - 2. The meeting shall be held at a location that is open to the public and must be ADA accessible.
 - 3. An 8 $\frac{1}{2} \times 11^{\circ}$ sign shall be posted at the entry of the building before the meeting. The sign will announce the meeting, state that the meeting is open to the public and that interested persons are invited to attend.
 - 4. The starting time for the meeting shall be limited to weekday evenings between the hours of 6 pm and 8 pm or Saturdays between the hours of 10 am and 4 pm. Neighborhood meetings shall not be held on national holidays. If no one arrives within 30 minutes after the scheduled starting time for the neighborhood meeting, the applicant may leave.
- D. Mailed Notice.

Attachments: (Located at <u>Gwendolyn Hotel (HL 6-22, HL 7-22, HL 8-22, and DDR 2-22) - 609, 611 and 619 NE Third Street</u> <u>McMinnville Oregon</u> and on file with the Planning Department)

- 1. The applicant shall mail written notice of the neighborhood meeting to surrounding property owners. The notices shall be mailed to property owners within certain distances of the exterior boundary of the subject property. The notification distances shall be the same as the distances used for the property owner notices for the specific land use application that will eventually be applied for, as described in Section 17.72.110 and Section 17.72.120.
- 2. Notice shall be mailed not fewer than 20 calendar days nor more than 30 calendar days prior to the date of the neighborhood meeting.
- 3. An official list for the mailed notice may be obtained from the City of McMinnville for an applicable fee and within 5 business days. A mailing list may also be obtained from other sources such as a title company, provided that the list shall be based on the most recent tax assessment rolls of the Yamhill County Department of Assessment and Taxation. A mailing list is valid for use up to 45 calendar days from the date the mailing list was generated.
- 4. The mailed notice shall:
 - a. State the date, time and location of the neighborhood meeting and invite people for a conversation on the proposal.
 - b. Briefly describe the nature of the proposal (i.e., approximate number of lots or units, housing types, approximate building dimensions and heights, and proposed land use request).
 - c. Include a copy of the tax map or a GIS map that clearly identifies the location of the proposed development.
 - d. Include a conceptual site plan.
- 5. The City of McMinnville Planning Department shall be included as a recipient of the mailed notice of the neighborhood meeting.
- 6. Failure of a property owner to receive mailed notice shall not invalidate the neighborhood meeting proceedings.
- E. Posted Notice.
 - 1. The applicant shall also provide notice of the meeting by posting one 18 x 24" waterproof sign on each frontage of the subject property not fewer than 20 calendar days nor more than 30 calendar days prior to the date of the neighborhood meeting.
 - 2. The sign(s) shall be posted within 20 feet of the adjacent right-of-way and must be easily viewable and readable from the right-of-way.
 - 3. It is the applicant's responsibility to post the sign, to ensure that the sign remains posted until the meeting, and to remove it following the meeting.
 - 4. If the posted sign is inadvertently removed (i.e., by weather, vandals, etc.), that shall not invalidate the neighborhood meeting proceedings.

F. Meeting Agenda.

- 1. The overall format of the neighborhood meeting shall be at the discretion of the applicant.
- 2. At a minimum, the applicant shall include the following components in the neighborhood meeting agenda:
 - a. An opportunity for attendees to view the conceptual site plan;
 - b. A description of the major elements of the proposal. Depending on the type and scale of the particular application, the applicant should be prepared to discuss proposed land uses and densities, proposed building size and height, proposed access and parking, and proposed landscaping, buffering, and/or protection of natural resources;
 - c. An opportunity for attendees to speak at the meeting and ask questions of the applicant. The applicant shall allow attendees to identify any issues that they believe should be addressed.

Attachments: (Located at <u>Gwendolyn Hotel (HL 6-22, HL 7-22, HL 8-22, and DDR 2-22) - 609, 611 and 619 NE Third Street</u> <u>McMinnville Oregon</u> and on file with the Planning Department)

- G. Evidence of Compliance. In order for a land use application that requires a neighborhood meeting to be deemed complete, the following evidence shall be submitted with the land use application:
 - 1. A copy of the meeting notice mailed to surrounding property owners;
 - 2. A copy of the mailing list used to send the meeting notices;
 - 3. One photograph for each waterproof sign posted on the subject site, taken from the adjacent right-of-way;
 - 4. One 8 $\frac{1}{2}$ x 11" copy of the materials presented by the applicant at the neighborhood meeting; and
 - 5. Notes of the meeting, which shall include:
 - a. Meeting date;
 - b. Meeting time and location;
 - c. The names and addresses of those attending;
 - d. A summary of oral and written comments received; and
 - e. A summary of any revisions made to the proposal based on comments received at the meeting. (Ord. 5047, §2, 2018, Ord. 5045 §2, 2017).

APPLICANT'S RESPONSE: A virtual neighborhood meeting was held on April 25, 2022. The appropriate procedures were followed and the materials detailed in G above are included as Appendix A.

FINDING: SATISFIED.

HR



www.mcminnvilleoregon.gov

DECISION, CONDITIONS, FINDINGS OF FACT AND CONCLUSIONARY FINDINGS OF THE MCMINNVILLE HISTORIC LANDMARKS COMMITTEE FOR THE APPROVAL OF A DEMOLITION OF THE HISTORIC LANDMARK LOCATED AT 611 NE THIRD STREET

- **DOCKET:** HL 7-22 (Certificate of Approval for Demolition)
- **REQUEST:** Approval of the demolition of an existing historic landmark and building that is listed on the McMinnville Historic Resources Inventory as a "Significant" historic resource (resource number B872). This building is also listed on the National Register of Historic Places as a Secondary Significant Contributing building in the McMinnville Downtown Historic District.
- **LOCATION:** 611 NE Third Street. The resource is located at the property that is identified as Tax Lot 4300, Section 21BC, T. 4 S., R. 4 W., W.M.
- **ZONING:** C-3 General Commercial (Downtown Overlay District)
- APPLICANT: Mark Vuong, HD McMinnville LLC
- **OWNER:** Jon Bladine, Bladine Family Limited Partnership.
- **STAFF:** Heather Richards, Community Development Director
- DATE DEEMED COMPLETE: Septe
 - September 7, 2022
- HEARINGS BODY & ACTION:

TON: McMinnville Historic Landmarks Committee

HEARING DATE

& LOCATION: September 29, 2022, 3:00 PM. In person at Kent Taylor Civic Hall 200 NE 2nd St and online via Zoom. Zoom Online Meeting ID: 859 9565 0539, Meeting Password: 661305

Hearing continued to December 8, 2022, 4;00 PM. In person at Kent Taylor Civic Hall 200 NE 2nd St and online via Zoom. Zoom Online Meeting ID: 892 5565 1124, Meeting Password: 257277

Attachments: (Located at <u>Gwendolyn Hotel (HL 6-22, HL 7-22, HL 8-22, and DDR 2-22) - 609, 611 and 619 NE Third Street</u> <u>McMinnville Oregon</u> and on file with the Planning Department)

Hearing continued to January 5, 2023, 4;00 PM. In person at Kent Taylor Civic Hall 200 NE 2nd St and online via Zoom. Zoom Online Meeting ID: 831 7965 5545, Meeting Password: 725658

- **PROCEDURE:** An application for a Certificate of Approval for Demolition is processed in accordance with the procedures in Section 17.65.040 17.65.050 of the McMinnville Municipal Code and Oregon Administrative Rule 660-203-0200 (8)(a).
- **CRITERIA:** The applicable criteria for a Certificate of Approval for Demolition are specified in Section 17.65.040 and 17.65.050 of the McMinnville Municipal Code. In addition, since this is a structure listed as part of a historic district on the National Register of Historic Places, Oregon Administrative Rule 660-203-0200(8)(a) is applicable. In addition, the goals, policies, and proposals in Volume II of the Comprehensive Plan are to be applied to all land use decisions as criteria for approval, denial, or modification of the proposed request. Goals and policies are mandated; all land use decisions must conform to the applicable goals and policies of Volume II. "Proposals" specified in Volume II are not mandated but are to be undertaken in relation to all applicable land use requests.
- APPEAL: As specified in Section 17.59.030(E) of the McMinnville Municipal Code, the Historic Landmarks Committee's decision may be appealed to the Planning Commission within fifteen (15) days of the date written notice of decision is mailed. The City's final decision is subject to a 120 day processing timeline, including resolution of any local appeal. The 120-day deadline is January 5, 2023. Per an email dated September 29, 2022 from Garrett H. Stephenson, the applicant requested a 70-day extension to the 120 day decision deadline. The 190-day deadline is March 16, 2023. Per an email dated December 1, 2022 from Garrett H. Stephenson, the applicant requested an additional 30-day extension for a total of 100 days added to the 120 day decision deadline. The 220 day deadline is April 15, 2023.
- **COMMENTS:** This matter was referred to the following public agencies for comment: McMinnville Fire Department, Police Department, Engineering Department, Building Department, Parks Department, City Manager, and City Attorney; McMinnville Water and Light; McMinnville School District No. 40; Yamhill County Public Works; Yamhill County Planning Department; Frontier Communications; Comcast; Northwest Natural Gas; Oregon Department of Transportation; and State Historic Preservation Office. Their comments are provided in this document.

Based on the findings and conclusionary findings, the Historic Landmarks Committee finds the applicable criteria are **SATISFIED / NOT SATISFIED** and **APPROVES / APPROVES WITH CONDITIONS / DENIES** the Certificate of Approval for the demolition of the structure at 611 NE Third Street (HL 7-22).

Attachments: (Located at <u>Gwendolyn Hotel (HL 6-22, HL 7-22, HL 8-22, and DDR 2-22) - 609, 611 and 619 NE Third Street |</u> <u>McMinnville Oregon</u> and on file with the Planning Department)

Historic Landmarks Committee: John Mead, Chair	Date:	
Planning Department: Heather Richards, Community Development Director	Date:	

Attachments: (Located at <u>Gwendolyn Hotel (HL 6-22, HL 7-22, HL 8-22, and DDR 2-22) - 609, 611 and 619 NE Third Street |</u> <u>McMinnville Oregon</u> and on file with the Planning Department)

Attachment 1:Application and Attachments (Provided August 9, 2022)
Supplemental Materials (Provided November 4, 2022)
Supplemental Materials (Provided December 15, 2022, and December 19, 2022)Attachment 2:Department/Agency Comments
Public Testimony

The applicant has provided information in their application narrative and findings regarding the history of the subject site(s) and the request(s) under consideration. Staff has found the information provided to accurately reflect the current land use request, and excerpted portions are provided below to give context to the request, in addition to the City's findings.

Proposed Project

Below is an excerpt from the application describing the proposed improvement program. The applicant would like to demolish the structures at 609, 611 and 619 NE Third Street and redevelop the property with a mixed-use hotel project that includes ground floor commercial amenities and dedicated underground parking for the project.

Within the last year, the properties at 609, 611, and 619 NE 3rd Street were listed for sale by the Bladine family and Wild Haven LLC. After analyzing the opportunity and studying both the history and potential of downtown McMinnville, the applicant saw an opportunity to greatly enhance both the economic and experiential vitality of 3rd Street.

McMinnville is in an early stage of responding to its goal of being the Willamette Valley's leader in hospitality and place-based tourism. The most recent renovation and redevelopment on the south side of 3rd Street, with new lodging, dining, and wine tasting, has been encouraging. However, the same opportunity for renovation for hospitality, commercial, and retail uses is not available to the subject buildings. As noted in the structural analysis included as Appendix C, changing the occupancy of these buildings from office to commercial, retail, or hospitality is likely to trigger significant seismic upgrades.

The applicant has indicated that this cost to fully renovate the buildings would be approximately \$12,025,000 inclusive of land cost, soft costs, and hard costs. Tenant improvements would cost an additional \$35 per sq. ft, for a total project cost of \$12,806,200. The achievable rents would be \$25 per sq. ft., with approximately 22,320 sq. ft. of rentable area, or \$558,000 effective gross income per year. Operating expenses are assumed at 38 percent of gross income, along with mortgage loan interest. The net operating income (NOI) including debt service would be (\$111,861) a year, or a loss of \$111,861 each year.

In this scenario, it would take the project approximately 40 years to recoup the initial rehabilitation cost and start making a profit. This would be unable to receive funding from a bank or investor and therefore is highly unlikely, if not impossible.

The proposal is to replace the three underutilized buildings at 609, 611, and 619 NE 3rd Street with a 90-95 room boutique hotel. The ground floor will include the hotel lobby, a signature restaurant at the corner of 3rd and Ford streets, with seasonal sidewalk dining, and small retail shop(s). The entire rooftop will be a mix of public uses, anchored by a small restaurant/bar opening onto a large terrace of seating and raised-bed landscaping. Though parking is not required in this location, a below-grade parking garage accommodating 68 (reduced to 67 parking spaces per supplemental materials provided on November 4, 2022) parking stalls is proposed. The garage ramp will be at the north end of the property, mid-block on Ford Street, to avoid interrupting the 3rd Street pedestrian experience.

(Application Narrative, page 3)

Attachments: (Located at <u>Gwendolyn Hotel (HL 6-22, HL 7-22, HL 8-22, and DDR 2-22) - 609, 611 and 619 NE Third Street |</u> <u>McMinnville Oregon</u> and on file with the Planning Department)

Subject Property & Request

The subject property is located at 611 NE Third Street. The property is identified as Tax Lot 4500, Section 21BC, T. 4 S., R. 4 W., W.M. See Vicinity Map (Figure 1) below, which identifies the approximate location of the building in question.

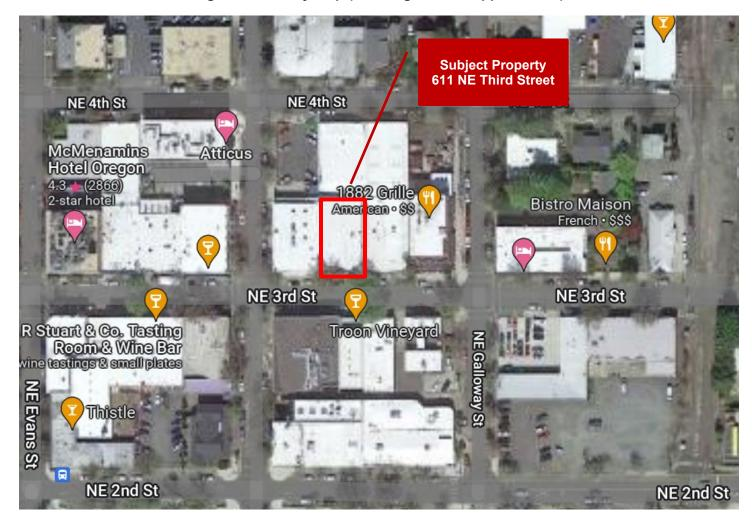


Figure 1. Vicinity Map (Building Outline Approximate)

The existing building on the subject property is listed as a Primary Significant Contributing property in the McMinnville Downtown Historic District on the National Register of Historic Places. See McMinnville Downtown Historic District Map (Figure 2) and Description of 611 NE Third Street in the McMinnville Downtown Historic District National Register of Historic Places Nomination (Figure 3) below.

Attachments: (Located at <u>Gwendolyn Hotel (HL 6-22, HL 7-22, HL 8-22, and DDR 2-22) - 609, 611 and 619 NE Third Street</u> <u>McMinnville Oregon</u> and on file with the Planning Department)

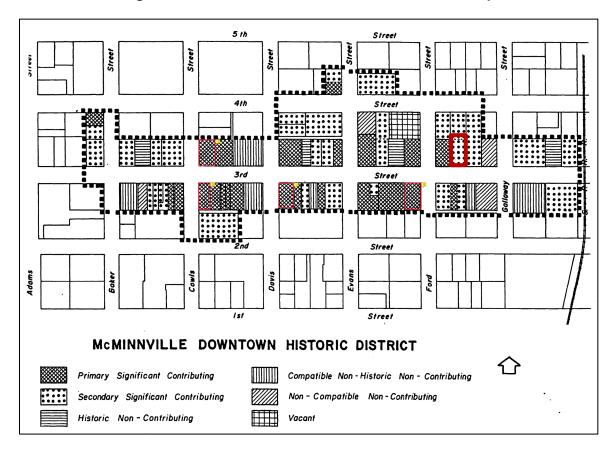


Figure 2. McMinnville Downtown Historic District Map

Attachments: (Located at <u>Gwendolyn Hotel (HL 6-22, HL 7-22, HL 8-22, and DDR 2-22) - 609, 611 and 619 NE Third Street |</u> <u>McMinnville Oregon</u> and on file with the Planning Department)

Figure 3. Description of 611 (mislabeled as 619) East Third Street in the McMinnville Downtown Historic District National Register of Historic Places Nomination (Section 7, Page 22) (1987)

28b ADDRESS: 619 East Third St CLASSIFICATION: Secondary Significa OWNER: Francis Fenton Estate	
536 E. 5th Street	
McMinnville, Oregon 97128 ASSESSOR MAP: 4421 BC	TAX LOT: 4300
PLAT: Rowland's Addition	LOT: 3, 6 BLOCK: 7 STYLE: Commercial

DESCRIPTION: This rectangular buff and red brick two-story structure has a pedimented parapet with a raised stucco or cast stone cornice with dentils. A large projecting pressed metal frieze with modillions extends across the entire facade. The second floor is divided into five bays with each bay containing a pair of one over one double-hung wood sash windows. The windows are topped with a row of stretcher brick and squares of cast stone are located at each corner of each window. A low relief beltcourse divides the The first floor transom level has been filled in with scored stories. New aluminum framed plate glass windows and door have been installed stucco. in the recessed storefront. Located at the easternmost end of the facade is the entrance to the second floor. Two large metal posts divide the three storefront bays. The facade is buff brick and the sides and back are red brick. This building does not appear on the Sanborn Fire Insurance Company maps for McMinnville until 1928. A smaller building, a garage, shows on the map on this site prior to this time. The building has been joined to another building at its rear, which faces Fourth Street.

The existing building on the subject property is listed on the McMinnville Historic Resources Inventory as a "Significant" resource (resource number B872). *Please see "Statement of Historical Significance and Description of the Property", Figure 4 below.*

Attachments: (Located at <u>Gwendolyn Hotel (HL 6-22, HL 7-22, HL 8-22, and DDR 2-22) - 609, 611 and 619 NE Third Street |</u> <u>McMinnville Oregon</u> and on file with the Planning Department)

.

Figure 4. Statement of Historical Significance and Description of the Property, Historic Resources Survey, City of McMinnville, Yamhill County, Oregon (1983)

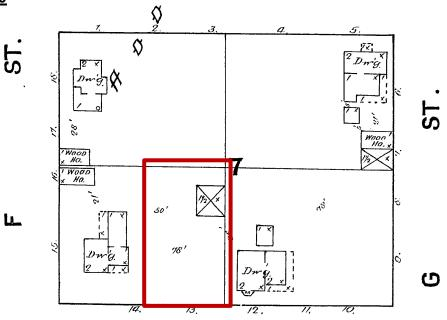
This is a square brick two story structure situated middle block between Ford and Galloway facing south on Third Street. The façade is five bayed, the second story windows being one over one double hung sash, paired, each pair articulated by rows of stretchers. A prominent bracketed and modillioned cornice line stretches the length of the façade above these windows. A parapet wall with a central gable rises three feet above the cornice line. The façade is faced with common bond buff brick above the first floor. Extensively altered, the first story of the façade is faced with scored stucco and ahs been cutaway to expose two pillars. A stairwell opens onto the street at the extreme east end. The building has been joined to another at its rear which faces Fourth Street on the north. In 1928, the building housed a garage.

The property originally started off as an accessory structure, prior to 1889, and between 1902 and 1912 it was redeveloped into an automobile garage. *Please see Figure 5, Series of Sanborn Maps below.*

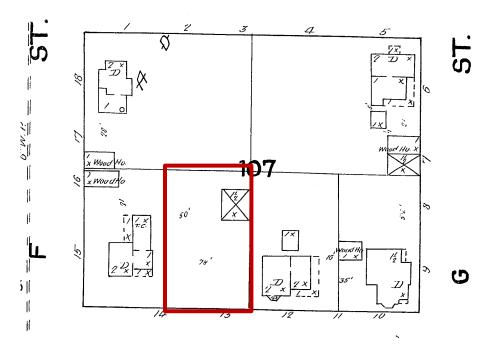
Attachments: (Located at <u>Gwendolyn Hotel (HL 6-22, HL 7-22, HL 8-22, and DDR 2-22) - 609, 611 and 619 NE Third Street |</u> <u>McMinnville Oregon</u> and on file with the Planning Department)

Figure 5. Series of Sanborn Maps

Sanborn Map, 1889



Sanborn Map, 1892



Attachments: (Located at <u>Gwendolyn Hotel (HL 6-22, HL 7-22, HL 8-22, and DDR 2-22) - 609, 611 and 619 NE Third Street</u> <u>McMinnville Oregon</u> and on file with the Planning Department)

 Attachment 1:
 Application and Attachments (Provided August 9, 2022)

 Supplemental Materials (Provided November 4, 2022)

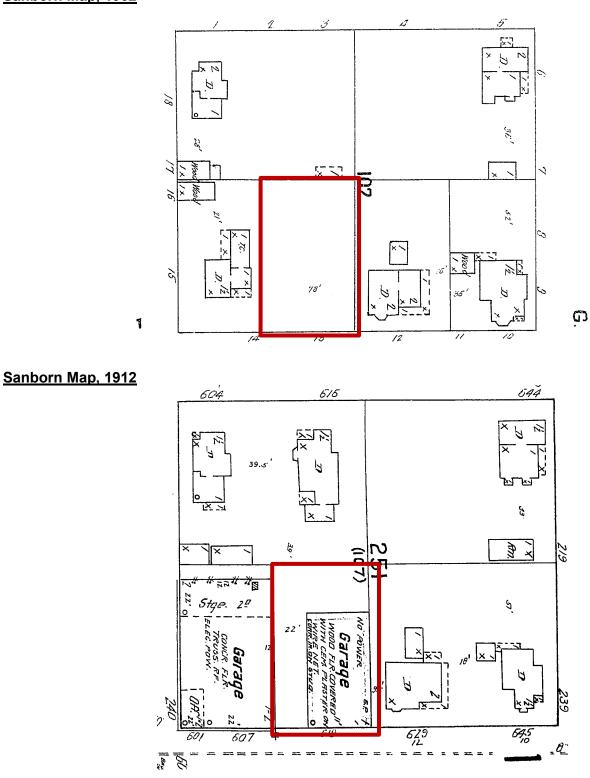
 Supplemental Materials (Provided December 15, 2022, and December 19, 2022)

 Attachment 2:
 Department/Agency Comments

 Attachment 3:
 Public Testimony

Page 9

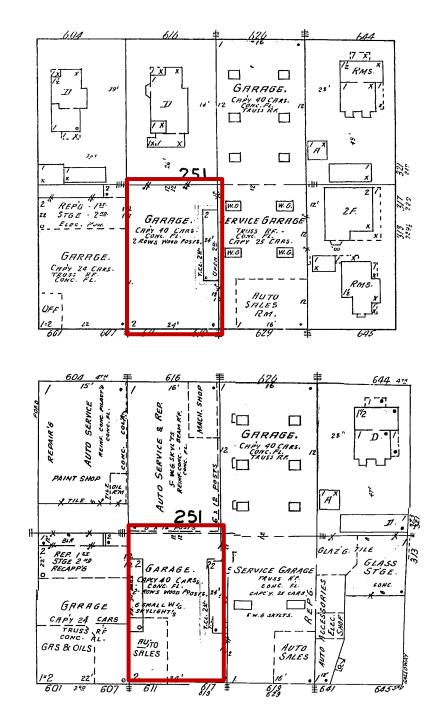
Sanborn Map, 1902



Attachments: (Located at <u>Gwendolyn Hotel (HL 6-22, HL 7-22, HL 8-22, and DDR 2-22) - 609, 611 and 619 NE Third Street |</u> <u>McMinnville Oregon</u> and on file with the Planning Department)

Sanborn Map, 1928

Sanborn Map, 1948



Architecturally the subject property has changed overtime to accommodate the new uses on the property. *Please see Series of Photos, Figure 6 below.*

Attachments: (Located at <u>Gwendolyn Hotel (HL 6-22, HL 7-22, HL 8-22, and DDR 2-22) - 609, 611 and 619 NE Third Street |</u> <u>McMinnville Oregon</u> and on file with the Planning Department)

Figure 6, Series of Photos Over Time


Circa 1919 Photo of 611 NE Third Street depicting two-story brick construction with a decorative parapet and extensive brick corbeling.



Source: Yamhill County News-Register; picture of Third Street in McMinnville around 1919 from the collection of Michael Hafner.

Attachments: (Located at <u>Gwendolyn Hotel (HL 6-22, HL 7-22, HL 8-22, and DDR 2-22) - 609, 611 and 619 NE Third Street</u> <u>McMinnville Oregon</u> and on file with the Planning Department)

1940 Photo of 611 NE Third Street showing parapet, decorative brick work, second floor fenestration pattern, and ground floor storefronts for the garage. (Yamhill County News Register)



1948 Photo of 611 NE Third Street depicting the ground floor storefront with the original brick veneer. (Yamhill County News Register)



Attachments: (Located at <u>Gwendolyn Hotel (HL 6-22, HL 7-22, HL 8-22, and DDR 2-22) - 609, 611 and 619 NE Third Street</u> <u>McMinnville Oregon</u> and on file with the Planning Department)

1983 photo of the property shows the modified ground floor storefronts, but with the retention of the original brickwork, parapet and second floor fenestration pattern, (Historic Resources Survey, City of McMinnville, Yamhill County, Oregon)



Attachments: (Located at <u>Gwendolyn Hotel (HL 6-22, HL 7-22, HL 8-22, and DDR 2-22) - 609, 611 and 619 NE Third Street |</u> <u>McMinnville Oregon</u> and on file with the Planning Department)

2018, Photo of 611 NE Third Street, shows the modified storefront, but the retention of the original brick, parapet and second floor fenestration pattern.



Background

The property was originally surveyed in 1983 and 1984, which are the dates that the "Statement of Historical Significance and Property Description" were drafted and included on the Historic Resources Inventory sheet (resource number (B872) for the subject property. This survey work led to the inclusion of the property on the Historic Resources Inventory, and the Historic Resources Inventory was adopted by the McMinnville City Council on April 14, 1987 by Ordinance 4401. The Historic Resources Inventory has since been incorporated into the McMinnville Municipal Code (MMC) through its adoption and reference in MMC Section 17.65.030(A).

The McMinnville Downtown Historic District was entered in the National Register of Historic Places on September 14, 1987.

Summary of Criteria & Issues

The application (HL 7-22) is subject to Certificate of Approval for Demolition review criteria in Section 17.65.050 of the Zoning Ordinance and Oregon Administrative Rule 660-203-0200 (Section 8(a)). The goals and policies in Volume II of the Comprehensive Plan are also independent approval criteria for all land use decisions.

Attachments: (Located at <u>Gwendolyn Hotel (HL 6-22, HL 7-22, HL 8-22, and DDR 2-22) - 609, 611 and 619 NE Third Street</u> <u>McMinnville Oregon</u> and on file with the Planning Department)

- (8) National Register Resources are significant historic resources. For these resources, local governments are not required to follow the process described in OAR 660-023-0030 through 660-023-0050 or sections (4) through (6). Instead, a local government:
 - (a) Must protect National Register Resources, regardless of whether the resources are designated in the local plan or land use regulations, by review of demolition or relocation that includes, at minimum, a public hearing process that results in approval, approval with conditions, or denial and considers the following factors: condition, historic integrity, age, historic significance, value to the community, economic consequences, design or construction rarity, and consistency with and consideration of other policy objectives in the acknowledged comprehensive plan. Local jurisdictions may exclude accessory structures and noncontributing resources within a National Register nomination;

Section 17.65.050 of the McMinnville Zoning Ordinance state that:

<u>17.65.050</u> <u>Demolition, Moving, or New Construction</u>. The property owner shall submit an application for a Certificate of Approval for the demolition or moving of a historic resource, or any resource that is listed on the National Register for Historic Places, or for new construction on historical sites on which no structure exists. Applications shall be submitted to the Planning Department for initial review for completeness as stated in Section 17.72.040 of the McMinnville Zoning Ordinance. The Historic Landmarks Committee shall meet within thirty (30) days of the date the application was deemed complete by the Planning Department to review the request. A failure to review within thirty (30) days shall be considered as an approval of the application.

- A. The Historic Landmarks Committee may approve, approve with conditions, or deny the application.
- B. The Historic Landmarks Committee shall base its decision on the following criteria:
 - 1. The City's historic policies set forth in the comprehensive plan and the purpose of this ordinance;
 - 2. The economic use of the historic resource and the reasonableness of the proposed action and their relationship to the historic resource preservation or renovation;
 - 3. The value and significance of the historic resource;
 - 4. The physical condition of the historic resource;
 - 5. Whether the historic resource constitutes a hazard to the safety of the public or its occupants;
 - 6. Whether the historic resource is a deterrent to an improvement program of substantial benefit to the City which overrides the public interest in its preservation;
 - 7. Whether retention of the historic resource would cause financial hardship to the owner not outweighed by the public interest in the resource's preservation; and
 - 8. Whether retention of the historic resource would be in the best interests of a majority of the citizens of the City, as determined by the Historic Landmarks Committee, and, if not, whether the historic resource may be preserved by an alternative means such as through photography, item removal, written description, measured drawings, sound retention or other means of limited or special preservation.
- C. If the structure for which a demolition permit request has been filed has been damaged in excess of seventy percent (70%) of its assessed value due to fire, flood, wind, or other natural disaster, the Planning Director may approve the application without processing the request through the Historic Landmarks Committee.
- D. The Historic Landmarks Committee shall hold a public hearing to consider applications for the demolition or moving of any resource listed on National Register consistent with the procedures in Section 17.72.120 of the McMinnville Zoning Ordinance.
- E. Any approval may be conditioned by the Planning Director or the Historic Landmarks Committee to secure interior and/or exterior documentation of the resource prior to the proposed action. Required documentation shall consist of no less than twenty (20) black and white photographs with negatives or twenty (20) color slide photographs. The Historic Landmarks Committee may require documentation in another format or medium that is more suitable for the historic resource in question and the technology available at the time. Any approval may also be conditioned to preserve site landscaping such as individual plants or trees or to preserve

Attachments: (Located at <u>Gwendolyn Hotel (HL 6-22, HL 7-22, HL 8-22, and DDR 2-22) - 609, 611 and 619 NE Third Street</u> <u>McMinnville Oregon</u> and on file with the Planning Department)

- Attachment 1:
 Application and Attachments (Provided August 9, 2022)

 Supplemental Materials (Provided November 4, 2022)

 Supplemental Materials (Provided December 15, 2022, and December 19, 2022)

 Attachment 2:
 Department/Agency Comments

 Attachment 2:
 Duplication and Attachments
- Attachment 3: Public Testimony

selected architectural features such as doors, windows, brackets, mouldings or other details.

F. If any proposed new construction is located in the downtown core as defined by Section 17.59.020 (A) of the McMinnville Zoning Ordinance, the new construction shall also comply with the requirements of Chapter 17.59 (Downtown Design Standards and Guidelines).

The applicant has provided findings to support the request for a Certificate of Approval for Demolition. These will be discussed in detail in Section VII (Conclusionary Findings) below.

II. CONDITIONS:

- 1. The Certificate of Approval for Demolition of 611 NE Third Street is contingent upon a replacement project that meets all of the city's local regulations, state regulations, and federal regulations, including DEQ requirements, directions and guidance related to any DEQ LUST case contained in a Contaminated Media Management Plan (CMMP) or instrument such as an Easement and Equitable Servitudes. A demolition permit will not be issued until that has been established. The penalty for demolition without a permit will be equal to the real market value of the most recent assessor's statement for both the structure and the land paid to the City's Historic Preservation Fund. This will be assessed annually until the property is successfully redeveloped. (OAR 660-023-0200(8)(a))
- 2. 611 NE Third Street, McMinnville Historic Resource Inventory B872 will be automatically removed from the McMinnville Historic Resource Inventory when the extant structure on the subject property is demolished. (OAR 660-023-0200(9)
- 3. The applicant shall evaluate the existing sanitary sewer system onsite for defects that allow inflow and infiltration (I&I) of rainwater into the sanitary sewer system. The city has an aggressive I&I program that specifically targets aging sewer laterals. Prior to the issuance of a building permit, the applicant shall revise the plans to show that the existing sewer laterals that serve the buildings, will be video inspected and any defects found in the lateral, will be repaired or replaced. Contact the City Engineering Department for further information and assistance. (Comprehensive Plan Policy #25.00)
- 4. The Applicant must demonstrate that its onsite excavation and building demolition activities do not degrade water quality in the area of the site, adjoining properties, the LUST site, the City's Right of Way and downstream users and properties. (Comprehensive Plan Policy 8.00)
- 5. The Applicant must demonstrate compliance with the Department of Environmental Quality and other appropriate agencies that its onsite excavation and building demolition activities do not degrade water quality in the area of the site, adjoining properties, the LUST site, the City's Right of Way and downstream users and properties. (Comprehensive Plan Policy 10.00)
- 6. The applicant shall evaluate the existing sanitary sewer system onsite for defects that allow inflow and infiltration (I&I) of rainwater into the sanitary sewer system. The city has an aggressive I&I program that specifically targets aging sewer laterals. Prior to the issuance of a building permit, the applicant shall revise the plans to show that the existing sewer laterals that serve the buildings, will be video inspected and any defects found in the lateral, will be repaired or replaced. Contact the City Engineering Department for further information and assistance. (Comprehensive Plan Policy #25.00)

Attachments: (Located at <u>Gwendolyn Hotel (HL 6-22, HL 7-22, HL 8-22, and DDR 2-22) - 609, 611 and 619 NE Third Street |</u> <u>McMinnville Oregon</u> and on file with the Planning Department)

- 8. The Applicant shall demonstrate its design and construction methods will avoid, and then minimize negative impacts related to water and air quality given the onsite and off-site hazards caused by the known hazardous spills associated with the site. (Comprehensive Plan Policy #132.46.00)
- 9. The Applicant shall demonstrate that storm water collection, detention, and drainage is constructed and maintained to restrict negative consequences and minimize adverse effects from the known underground pollution onsite and off-site areas caused by the owner of the site. (Comprehensive Plan Policy #142.00)
- 10. The Applicant shall demonstrate how it will comply with all federal, state and local water and wastewater quality standards, given the DEQ LUST case regarding a hazardous gasoline spill on the site and the deficiencies noted in the Record. (Comprehensive Plan Policy 151.00)
- 11. Prior to the approval of a demolition permit, the applicant will commission a study on what needs to happen in McMinnville relative to market costs to achieve the community value of historic property rehabilitation/restoration with low lease rates to support local businesses. (McMinnville Municipal Code, 17.65.010(B)).
- 12. The replacement plan project must not only meet the minimum standards of Section 17.59, Downtown Design Guidelines, McMinnville Municipal Code, but it must enhance the overall historic sense of place of downtown McMinnville by replicating the form and design of the building stock on Third Street. (McMinnville Municipal Code 17.65.010(D))
- 13. The demolition of the historic resource will be delayed for one hundred twenty (120) days in the interest of exploring reasonable alternatives that include preservation of the buildings and a fair market sale for the property owner. The property will be posted with the pending demolition during the delay period to seek community engagement about reasonable alternatives. (McMinnville Municipal Code 17.65.050(B)(7))
- Prior to demolition the applicant will allow the Yamhill County Historical Society to photo document the building and scavenge any historical artifact associated with the building for preservation as part of their collection. (McMinnville Municipal Code 17.65.050(B)(8))
- 15. Prior to demolition the applicant will provide the City with an archaeological plan describing how the applicant will undertake demolition and excavation with a sensitivity to the potentiality of archaeological resources and if any archaeological resources are discovered how they will be documented and preserved. (McMinnville Municipal Code 17.65.050(B)(8))

Attachments: (Located at <u>Gwendolyn Hotel (HL 6-22, HL 7-22, HL 8-22, and DDR 2-22) - 609, 611 and 619 NE Third Street</u> <u>McMinnville Oregon</u> and on file with the Planning Department)

III. ATTACHMENTS:

HL 7-22 Application and Attachments

Original Submittal (August 9, 2022)

- **Application Form** •
- **Application Narrative**
- **Project Structural Analysis**
- Project Site Plan and Concept Drawings
- Traffic Impact Analysis •
- Memorandum
- **Neighborhood Meeting Materials** •

Supplemental Submittal (November 4, 2022)

- Approvability Memorandum •
- Structural Report •
- Historic Resources Assessment
- Contaminated Media Management Plan (October 13, 2022)
- MAC Lease Rates
- 611 NE Third Street Tax Statement
- Third Party Contractor Assessment •
- Historic Preservation Incentives Memorandum •
- Economic Report
- **Architectural Plans**
- Traffic Impact Analysis Addendum •

Supplemental Submittal (December 15, 2022)

- Letter to City with Additional Findings
- Exhibit 1, Historic Resources Assessment, Architectural Resource Group, November 2022 •
- Exhibit 2, Existing Building Structural Summary, HHPR, November 6, 2022 •
- Exhibit 3, Documentation of Existing Building Structures, HHPR, July 29, 2022
- Exhibit 4, Contaminated Media Management Plan (Draft)
- Exhibit 5, Economic Value of Structures in Downtown McMinnville, Oregon, Johnson Economics, • November 2, 2022
- Exhibit 6, Construction Cost Estimate and Financial Model for Re-Use of Historic Buildings, Hugh • Construction, November 2022
- Exhibit 7, McMinnville Lease rates, 609, 611 and 619 NE Third, McMinnville, Phillip Higgins, • November 2, 2022
- Exhibit 8, Memorandum Regarding Historic Preservation Incentives, Otak, October 31, 2022.
- Exhibit 9, 2022 Tax Statements
- Exhibit 10, The Gwendolyn Financial Pro-Forma, December 15, 2022 •
- Department/Agency Comments
- Public Testimony

Attachments: (Located at Gwendolyn Hotel (HL 6-22, HL 7-22, HL 8-22, and DDR 2-22) - 609, 611 and 619 NE Third Street | <u>McMinnville Oregon</u> and on file with the Planning Department)

- Application and Attachments (Provided August 9, 2022) Attachment 1: Supplemental Materials (Provided November 4, 2022) Supplemental Materials (Provided December 15, 2022, and December 19, 2022) Attachment 2: Department/Agency Comments
- Attachment 3: Public Testimony

IV. COMMENTS:

Agency Comments

This matter was referred to the following public agencies for comment: McMinnville Fire Department, Police Department, Parks and Recreation Department, Engineering and Building Departments, City Manager, and City Attorney, McMinnville School District No. 40, McMinnville Water and Light, Yamhill County Public Works, Yamhill County Planning Department, Recology Western Oregon, Frontier Communications, Comcast, Northwest Natural Gas, Oregon Department of Transportation and Oregon State Historic Preservation Office. The following comments were received:

McMinnville Engineering Department

TRANSPORTATION

Comments and/or conditions of approval related to transportation include:

- ADA Sidewalk and Driveway Standards are now being applied to all new construction and remodels. These standards are intended to meet the current ADA Standards as shown in the "PROWAG" Design Guidelines. The standards can be found at the following webpage: https://www.access-board.gov/files/prowag/PROW-SUP-SNPRM-2013.pdf prior to final occupancy, the applicant shall construct new driveways and sidewalks in the right-of way that conform to these standards.
- Study shows that queue lengths exceed storage length at the eastbound thru and westbound all of 2nd St at Baker St. Queue lengths also exceed storage lengths at the westbound thru and southbound left at the intersection of Johnson St/Lafayette St & 3rd St.

SANITARY SEWER

Comments and/or conditions of approval related to sanitary sewer service include:

- The applicant shall evaluate the existing sanitary sewer system onsite for defects that allow inflow and infiltration (I&I) of rain water into the sanitary sewer system. The city has an aggressive I&I program that specifically targets aging sewer laterals. Prior to the issuance of a building permit, the applicant shall revise the plans to show that the existing sewer laterals that serve the buildings, will be video inspected and any defects found in the lateral, will be repaired or replaced. Contact the City Engineering Department for further information and assistance.
- 2. Sewer Capacity may be an issue with the change of use of the property, the developer shall enter into an agreement with the City to perform a sewer capacity analysis. The cost of this analysis shall be born by the developer.

MISCELLANEOUS

Additional comments and/or suggested conditions of approval:

 In the narrative, Part 4. B. Chapter 17.54.050 Yards part F. Response (Page 23) – 3rd St is listed as a Local Street. It is a Major Collector, please change to reflect the correct street classification.

Attachments: (Located at <u>Gwendolyn Hotel (HL 6-22, HL 7-22, HL 8-22, and DDR 2-22) - 609, 611 and 619 NE Third Street</u>] <u>McMinnville Oregon</u> and on file with the Planning Department)

- 2. Provide detailed plans for the parking structure, email correspondence has been provided by the developers engineer mentioning a possible encroachment into the city right-of-way for the structure of the underground parking. This needs to be reviewed prior to permit issuance.
- 3. Provide details for valet parking so the City can review the location and the size of the parking for approval prior to building permit issuance.
- 4. The engineering department will need to review building permit submittals that show in detail items that could be missing in the applications provided. These reviews will be prior to any issuance of building permits.
- 5. The Contaminated Media Management Plan dated July 20, 2022, is not included in this application. This is a key point of discussion and should be included in the application.
- 6. CPP (Comprehensive Plan Policy): 2.00 "The City of McMinnville shall continue to enforce appropriate development controls on lands with identified building constraints, including, but not limited to, excessive slope, limiting soil characteristics, and natural hazards."
 - a. The Applicant must demonstrate how construction activities regarding known pollutants residing under the structures onsite will not negatively affect development onsite, and not negatively affect the adjoining properties, including the city's right of ways.
- 7. CPP 8.00 "The City of McMinnville shall continue to seek the retention of high water quality standards as defined by federal, state, and local water quality codes, for all the water resources within the planning area."
 - a. The Applicant must demonstrate that its onsite excavation and building demolition activities do not degrade water quality in the area of the site, adjoining properties, the LUST site, the City's Right of Way and downstream users and properties.
- 8. CPP 132.40.05 Conditions of Approval–In accordance with the City's TSP and capital improvements plan (CIP), and based on the level of impact generated by a proposed development, conditions of approval applicable to a development application should include:
 - a. Improvement of on-site transportation facilities,
 - b. Improvement of off-site transportation facilities (as conditions of development approval), including those that create safety concerns, or those that increase a facility's operations beyond the City's mobility standards.
- 9. The Applicant shall demonstrate its demolition, excavation and onsite construction activities do not create safety concerns related to the DEQ LUST matter and its site and known polluted soil and water. Additionally, the Applicant shall demonstrate how its demolition and construction activities will improve the use of the city's off-site transportation facility, including but not limited to underground facility uses.
- 10. CPP 132.46.00 Low impact street design, construction, and maintenance methods should be used first to avoid, and second to minimize, negative impacts related to water quality, air quality, and noise in neighborhoods. (Ord. 4922, February 23, 2010).

Attachments: (Located at <u>Gwendolyn Hotel (HL 6-22, HL 7-22, HL 8-22, and DDR 2-22) - 609, 611 and 619 NE Third Street</u> <u>McMinnville Oregon</u> and on file with the Planning Department)

- a. The Applicant shall demonstrate its design and construction methods will avoid, and then minimize negative impacts related to water and air quality given the onsite and off-site hazards caused by the known hazardous spills associated with the site.
- 11. CPP 142.00 The City of McMinnville shall insure that adequate storm water drainage is provided in urban developments through review and approval of storm drainage systems, and through requirements for connection to the municipal storm drainage system, or to natural drainage ways, where required.
 - a. The Applicant shall demonstrate that storm water collection, detention, and drainage is constructed and maintained to restrict negative consequences and minimize adverse effects from the known underground pollution onsite and off-site areas caused by the owner of the site.
- 12. CPP 151.00 The City of McMinnville shall evaluate major land use decisions, including but not limited to urban growth boundary, comprehensive plan amendment, zone changes, and subdivisions using the criteria outlined below:
 - a. Federal, state, and local water and waste water quality standards can be adhered to.
 - b. The Applicant shall demonstrate how it will comply with all federal, state and local water and wastewater quality standards, given the DEQ LUST case regarding a hazardous gasoline spill on the site and the deficiencies noted in the Record.

McMinnville Building Department

No building code concerns. Analysis of IEBC appears to be accurate and based on Oregon adopted code.

McMinnville Water and Light

Water: Please contact MW&L to turn off water meters and disconnect customer side of the meter – A16972894, C47575190 & A16972900 prior to demolition of property.

Power: Please contact MW&L to coordinate the removal of existing electric services prior to demolition. The Bindery Event space does not appear to have a dedicated electric service. There will need to be a provision for re-serving the Bindery Event Space with electricity during demolition.

Public Comments

Notice of this request was mailed to property owners located within 300 feet of the subject site on September 8, 2022 and notice of the public hearing was published in the News Register on Tuesday, September 20, 2022 and Friday, September 23, 2022. The following testimony has been received by the Planning Department.

- Email from Kira Barsotti, 09.16.22
- Email from Shanna Dixon, 09.16.22
- Email from Marianne Mills, 09.18.22
- Email from Megan McCrossin, 09.18.22

Attachments: (Located at <u>Gwendolyn Hotel (HL 6-22, HL 7-22, HL 8-22, and DDR 2-22) - 609, 611 and 619 NE Third Street</u>] <u>McMinnville Oregon</u> and on file with the Planning Department)

- Email from Courtney Cunningham, 09.20.22
- Email from Jordan Robinson, 09.20.22
- Email from Phyllice Bradner, 09.20.22
- Email from Victoria Anderson, 09.20.22
- Letter from Marilyn Kosel, 09.20.22
- Letter from Patti Webb, 09.20.22
- Email from Sylla McClellan, 09.21.22
- Email from Meg and Zach Hixson, 09.22.22
- Email from Sharon Julin, 09.25.22
- Email from Daniel Kiser, 09.27.22
- Letter from Carol Dinger, 09.28.22
- Letter from Carol Paddock, 09.28.22
- Letter from Katherine Huit, 09.28.22
- Letter from Jeb Bladine, 09.28.22
- Letter from Practice Hospitality, 09.28.22
- Email from Kellie Peterson, 09.28.22
- Letter from JP and Ames Bierly, 09.28.22
- Memo from Nathan Cooprider, 09.28.22
- Email from Elizabeth Goings, 09.29.22
- Email from Abigail Neilan, 09.29.22
- Letter from Ilsa Perse, 09.29.22
- Email from The Scott Family, 09.29.22
- Email from Mandee Tatum, 10.05.22
- Email from Crystal55dreams, 10.25.22
- Email from Peter and Linda Enticknap, 11.22.22
- Letter from Karen Saxberg, 11.17,22
- Letter from Jeb Bladine, 11.29.22
- Letter from Nathan Cooprider, 11.29.22
- Letter from Ernie Munch, 11.30.22
- Letter from Marilyn Kosel, 11.30.22

V. FINDINGS OF FACT - PROCEDURAL FINDINGS

- 1. The applicant, Mark Vuong, on behalf of HD McMinnville LLC submitted the Certificate of Approval application (HL 7-22) on August 9, 2022.
- 2. The application was deemed complete on September 7, 2022. Based on that date, the 120-day land use decision time limit expires on January 5, 2023.
- 3. Notice of the application was referred to the following public agencies for comment in accordance with Section 17.72.120 of the Zoning Ordinance: McMinnville Fire Department, Police Department, Parks and Recreation Department, Engineering and Building Departments, City Manager, and City Attorney, McMinnville School District No. 40, McMinnville Water and Light, Yamhill County Public Works, Yamhill County Planning Department, Recology Western Oregon, Frontier Communications, Comcast, Northwest Natural Gas, Oregon Department of Transportation and the Oregon State Historic Preservation Office on September 7, 2022.

- Attachment 1:Application and Attachments (Provided August 9, 2022)
Supplemental Materials (Provided November 4, 2022)
Supplemental Materials (Provided December 15, 2022, and December 19, 2022)Attachment 2:Department/Agency Comments
- Attachment 3: Public Testimony

Attachments: (Located at <u>Gwendolyn Hotel (HL 6-22, HL 7-22, HL 8-22, and DDR 2-22) - 609, 611 and 619 NE Third Street |</u> <u>McMinnville Oregon</u> and on file with the Planning Department)

- 4. Notice of the application and the September 29, 2022, Historic Landmarks Committee public hearing was mailed to property owners within 300 feet of the subject property in accordance with Section 17.65.070(C) of the Zoning Ordinance on Thursday, September 8, 2021.
- 5. A public hearing notice was published in the News Register on Tuesday, September 20, 2022, and Friday, September 23, 2022.
- On September 29, 2022, the Historic Landmarks Committee held a duly noticed public hearing to consider 6. the request.
- 7. At the public hearing on September 29, 2022, the Historic Landmarks Committee chose to continue the public hearing to December 8, 2022. The applicant requested to extend the 120-day decision deadline by 70 days.
- 8. On November 4, 2022, the applicant provided supplemental application materials based on the requests from the Historic Landmarks Committee.
- 9. On December 1, 2022, the applicant requested, with the concurrence of city staff, to continue the public hearing from December 8, 2022, to January 5, 2023, and to extend the 120-day decision deadline by an additional 30 days for a total extension of 100 days.
- 10. On December 8, the Historic Landmarks Committee continued the public hearing to January 5, 2023.
- 11. On December 15, 2022, and December 19, 2022, the applicant provided supplemental materials per the request of city staff.
- 12. On January 5, 2023, the Historic Landmarks Committee hosted a public hearing, closed the public hearing, deliberated, and rendered a decision.

VI. FINDINGS OF FACT – GENERAL FINDINGS

- 1. **Location:** 611 NE Third Street. The resource is located at the property that is identified as Tax Lot 4300, Section 21BC, T. 4 S., R. 4 W., W.M. This is a property that spans the block north to south from Fourth Street to Third Street. Only the structure that is facing Third Street is recommended for demolition.
- 2. **Size:** The subject site is approximately 6,500 sf, the property is approximately 20,000 square feet.
- 3. **Comprehensive Plan Map Designation:** Commercial
- 4. **Zoning:** C-3, General Commercial

Attachments: (Located at Gwendolyn Hotel (HL 6-22, HL 7-22, HL 8-22, and DDR 2-22) - 609, 611 and 619 NE Third Street | <u>McMinnville Oregon</u> and on file with the Planning Department)

- 5. **Overlay Zones/Special Districts:** Downtown Overlay District, Section 17.59 of the McMinnville Municipal Code.
- 6. Current Use: Office

7. Inventoried Significant Resources:

- a. **Historic Resources:** Historic Resources Inventory Resource Number B872.
- b. **Other:** Secondary Significant Contributing resource, McMinnville National Register of Historic Places Downtown Historic District
- 8. **Other Features:** The building is property tight with no setbacks, two stories, unreinforced brick with a stucco finish.

9. Utilities:

- a. Water: Water service is available to the subject site.
- b. Electric: Power service is available to the subject site.
- c. Sewer: Sanitary sewer service is available to the subject site.
- 10. **Transportation:** The site is located on the northern side of Third Street in the middle of the block between Ford and Galloway Streets and stretches to Fourth Street. Third Street is a major collector in the McMinnville Transportation System Plan.

VII. CONCLUSIONARY FINDINGS:

The Conclusionary Findings are the findings regarding consistency with the applicable criteria for the application. The applicable criteria for a Certificate of Approval for Demolition are specified in Section 17.65.050 of the McMinnville Municipal Code and Oregon Administrative Rule, Chapter 660 Division 23: Procedures and Requirements for Complying with Goal 5.

In addition, the goals, policies, and proposals in Volume II of the Comprehensive Plan are to be applied to all land use decisions as criteria for approval, denial, or modification of the proposed request. Goals and policies are mandated; all land use decisions must conform to the applicable goals and policies of Volume II. "Proposals" specified in Volume II are not mandated but are to be undertaken in relation to all applicable land use requests.

Compliance with Oregon State Land Use Goals:

OAR Chapter 660, Division 23, Procedures and Requirements for Complying with Goal 5:

(1) For purposes of this rule, the following definitions apply:

- (a) "Demolition" means any act that destroys, removes, or relocates, in whole or part, a significant historic resource such that its historic, cultural, or architectural character and significance is lost. This definition applies directly to local land use decisions regarding a National Register Resource. This definition applies directly to other local land use decisions regarding a historic resource unless the local comprehensive plan or land use regulations contain a different definition.
- (b) "Designation" is a decision by a local government to include a significant resource on the resource list.
- (c) "Historic context statement" is an element of a comprehensive plan that describes the important broad patterns of historical development in a community and its region during a specified time period. It also

Attachments: (Located at <u>Gwendolyn Hotel (HL 6-22, HL 7-22, HL 8-22, and DDR 2-22) - 609, 611 and 619 NE Third Street |</u> <u>McMinnville Oregon</u> and on file with the Planning Department)

identifies historic resources that are representative of the important broad patterns of historical development.

- (d) "Historic preservation plan" is an element of a comprehensive plan that contains the local government's goals and policies for historic resource preservation and the processes for creating and amending the program to achieve the goal.
- (e) "Historic resources" are those buildings, structures, objects, sites, or districts that potentially have a significant relationship to events or conditions of the human past.
- (f) "Locally significant historic resource" means a building, structure, object, site, or district deemed by a local government to be a significant resource according to the requirements of this division and criteria in the comprehensive plan.
- (g) "National Register Resource" means buildings, structures, objects, sites, or districts listed in the National Register of Historic Places pursuant to the National Historic Preservation Act of 1966 (PL 89-665; 16 U.S.C. 470).
- (h) "Owner":
 - (A) Means the owner of fee title to the property as shown in the deed records of the county where the property is located; or
 - (B) Means the purchaser under a land sale contract, if there is a recorded land sale contract in force for the property; or
 - (C) Means, if the property is owned by the trustee of a revocable trust, the settlor of a revocable trust, except that when the trust becomes irrevocable only the trustee is the owner; and
 - (D) Does not include individuals, partnerships, corporations or public agencies holding easements or less than fee interests (including leaseholds) of any nature; or
 - (E) Means, for a locally significant historic resource with multiple owners, including a district, a simple majority of owners as defined in (A)-(D).
 - (F) Means, for National Register Resources, the same as defined in 36 CFR 60.3(k).
- (i) "Protect" means to require local government review of applications for demolition, relocation, or major exterior alteration of a historic resource, or to delay approval of, or deny, permits for these actions in order to provide opportunities for continued preservation.
- (j) "Significant historic resource" means a locally significant historic resource or a National Register Resource.
- (2) Relationship of Historic Resource Protection to the Standard Goal 5 Process.
 - (a) Local governments are not required to amend acknowledged plans or land use regulations in order to provide new or amended inventories, resource lists or programs regarding historic resources, except as specified in section (8). Local governments are encouraged to inventory and designate historic resources and must adopt historic preservation regulations to protect significant historic resources.
 - (b) The requirements of the standard Goal 5 process in <u>OAR 660-023-0030 (Inventory</u> <u>Process</u>) through <u>660-023-0050 (Programs to Achieve Goal 5)</u>, in conjunction with the requirements of this rule, apply when local governments choose to amend acknowledged historic preservation plans and regulations.
 - (c) Local governments are not required to apply the ESEE process pursuant to <u>OAR 660-023-0040 (ESEE</u> <u>Decision Process</u>) in order to determine a program to protect historic resources.

APPLICANT'S RESPONSE: None.

FINDING: NOT APPLICABLE.

Attachments: (Located at <u>Gwendolyn Hotel (HL 6-22, HL 7-22, HL 8-22, and DDR 2-22) - 609, 611 and 619 NE Third Street</u> <u>McMinnville Oregon</u> and on file with the Planning Department)

- (3) Comprehensive Plan Contents. Local comprehensive plans should foster and encourage the preservation, management, and enhancement of significant historic resources within the jurisdiction in a manner conforming with, but not limited by, the provisions of <u>ORS 358.605 (Legislative findings)</u>. In developing local historic preservation programs, local governments should follow the recommendations in the Secretary of the Interior's Standards and Guidelines for Archeology and Historic context statement and adopt a historic preservation plan and a historic preservation ordinance in conjunction with inventorying historic resources.
- (4) Inventorying Historic Resources. When a local government chooses to inventory historic resources, it must do so pursuant to <u>OAR 660-023-0030 (Inventory Process)</u>, this section, and sections
- (5) through (7).Local governments are encouraged to provide opportunities for community-wide participation as part of the inventory process. Local governments are encouraged to complete the inventory in a manner that satisfies the requirements for such studies published by the Oregon State Historic Preservation Office and provide the inventory to that office in a format compatible with the Oregon Historic Sites Database.
- (5) Evaluating and Determining Significance. After a local government completes an inventory of historic resources, it should evaluate which resources on the inventory are significant pursuant to <u>OAR 660-023-0030 (Inventory Process)</u>(4) and this section.
 - (a) The evaluation of significance should be based on the National Register Criteria for Evaluation, historic context statement and historic preservation plan. Criteria may include, but are not limited to, consideration of whether the resource has:
 - (A) Significant association with events that have made a significant contribution to the broad patterns of local, regional, state, or national history;
 - (B) Significant association with the lives of persons significant to local, regional, state, or national history;
 - (C) Distinctive characteristics of a type, period, or method of construction, or represents the work of a master, or possesses high artistic values, or represents a significant and distinguishable entity whose components may lack individual distinction;
 - (D) A high likelihood that, if preserved, would yield information important in prehistory or history; or
 - (E) Relevance within the local historic context and priorities described in the historic preservation plan.
 - (b) Local governments may delegate the determination of locally significant historic resources to a local planning commission or historic resources commission.
- (6) Designating Locally Significant Historic Resources. After inventorying and evaluating the significance of historic resources, if a local government chooses to protect a historic resource, it must adopt or amend a resource list (i.e., "designate" such resources) pursuant to <u>OAR 660-023-0030 (Inventory Process)</u>(5) and this section.
 - (a) The resource list must be adopted or amended as a land use decision.
 - (b) Local governments must allow owners of inventoried historic resources to refuse historic resource designation at any time during the designation process in subsection (a) and must not include a site on a resource list if the owner of the property objects to its designation on the public record. A local government is not required to remove a historic resource from an inventory because an owner refuses to consent to designation.
- (7) Historic Resource Protection Ordinances. Local governments must adopt land use regulations to protect locally significant historic resources designated under section (6). This section replaces <u>OAR 660-023-0050</u> (<u>Programs to Achieve Goal 5</u>). Historic protection ordinances should be consistent with standards and

- Attachment 1:
 Application and Attachments (Provided August 9, 2022)

 Supplemental Materials (Provided November 4, 2022)

 Supplemental Materials (Provided December 15, 2022, and December 19, 2022)

 Attachment 2:
 Department/Agency Comments
- Attachment 3: Public Testimony

Attachments: (Located at <u>Gwendolyn Hotel (HL 6-22, HL 7-22, HL 8-22, and DDR 2-22) - 609, 611 and 619 NE Third Street |</u> <u>McMinnville Oregon</u> and on file with the Planning Department)

guidelines recommended in the Standards and Guidelines for Archeology and Historic Preservation published by the U.S. Secretary of the Interior, produced by the National Park Service.

APPLICANT'S RESPONSE: None.

FINDING: SATISFIED. The City of McMinnville has an acknowledged Historic Preservation program, including an adopted Historic Preservation Plan as a supplemental document to the McMinnville Comprehensive Plan, Comprehensive Plan policies, an adopted Historic Resources Inventory that is actively maintained, historic resource protection ordinances, and an appointed Historic Landmarks Committee that administers and manages the historic preservation program, and makes quasi-judicial decisions on historic landmarks land-use decisions.

- (8) National Register Resources are significant historic resources. For these resources, local governments are not required to follow the process described in <u>OAR 660-023-0030 (Inventory Process)</u> through <u>660-023-0050 (Programs to Achieve Goal 5)</u> or sections (4) through (6). Instead, a local government:
 - (a) Must protect National Register Resources, regardless of whether the resources are designated in the local plan or land use regulations, by review of demolition or relocation that includes, at minimum, a public hearing process that results in approval, approval with conditions, or denial and considers the following factors: condition, historic integrity, age, historic significance, value to the community, economic consequences, design or construction rarity, and consistency with and consideration of other policy objectives in the acknowledged comprehensive plan. Local jurisdictions may exclude accessory structures and non-contributing resources within a National Register nomination;

APPLICANT'S RESPONSE: For the reasons explained below, consideration of the several factors addressed herein demonstrates that the value of these buildings to the historic character of the Historic District is relatively low, that the buildings' values with their current or similar uses are very limited and likely insufficient to provide for needed repairs, that the buildings cannot be economically seismically-retrofitted in their current configuration to allow for a hospitality or other adaptive re-use, and that the public interest in preserving them is outweighed by the public and private benefits achieved by construction of the proposed Gwendolyn Hotel..

The above provision requires local governments to consider a number of factors when deciding whether to allow demolition of structures that are located within National Historic Districts. However, the obligation of the City is to consider these factors; the applicant is not required to prove that one or all of them are "met" as would be the case with a mandatory criterion begging a "yes or no" question. Frankton Neighborhood Association v. Hood River County, 25 Or LUBA 386, 395 (1993); Von lubken v. Hood River County, 18 Or LUBA 18, 21-22 (1989). No particular balancing of these factors is required, either. The Historic Landmarks Committee ("HLC") can find (I) that these factors have all been considered with respect to the three buildings proposed for demolition and (2) consideration of these factors supports the Applicant's demolition proposal for each building, which are addressed separately, below.

The property at 611 NE 3rd Street is classified as a "Secondary Significant Contributing" building in the Downtown Historic District. Exhibit 1 (Historic Resources Assessment, Architectural Resource Group, November 2022) explains that property was developed sometime between 1912 and 1919 as an automobile garage, but it does not appear on Sanborn Fire Insurance Maps until 1928. At all times within the secondary historic period, the property was used as an automobile garage and by 1940 was used as a car dealership.

Attachments: (Located at <u>Gwendolyn Hotel (HL 6-22, HL 7-22, HL 8-22, and DDR 2-22) - 609, 611 and 619 NE Third Street</u>] <u>McMinnville Oregon</u> and on file with the Planning Department)

According to Exhibit 1 (Historic Resources Assessment, Architectural Resource Group, November 2022), while the building's second story and parapet remains intact, the ground floor has been significantly modified.

CITY RESPONSE: Oregon Administrative Rule (OAR) 660-023-0200(1)(g) defines districts listed in the National Register of Historic Places as a National Register Resource, therefore this state rule applies to all properties within the McMinnville Downtown Historic District unless the local jurisdiction has excluded non-contributing resources. Per Section 17.65.040(A)(1) of the McMinnville Municipal Code, accessory structures and non-contributing resources within a National Register of Historic Places nomination are excluded from the Certificate of Approval process. Per Figure 2 of this decision document, 611 NE Third Street is considered a Secondary Significant Contributing resource in the McMinnville Downtown Historic District.

FINDING: The City concurs with the Applicant's response that the provision applies but that the administrative rule does not provide any objective standards for how the Historic Landmarks Committee must consider these factors.

OAR 660-023-0200(8)(a) Factors to Consider – Condition of the Property

APPLICANT RESPONSE (Original Application): All three of the buildings are constructed of unreinforced brick. The buildings at 611 and 619 NE 3rd Street have more significant challenges, including interior water damage, a shared wall between the two, and deterioration of the exterior wall.

As noted in the structural report included as Appendix C, the building at 611 NE 3rd Street is missing some floor beams.

APPLICANT SUPPLEMENTAL RESPONSE (November 4, 2022): The applicant is not requesting demolition of the property due to significant structural issues or imminent public safety hazards. However, additional information from the structural engineer has been provided in response to HLC requests. See Attachment 1.

Attachment 1 – Memo from Jason Dhanens PE SE, Structural Manager, Harper Houf Peterson Righellis Inc. (HHPR) dated November 6, 2022.

Attachments: (Located at <u>Gwendolyn Hotel (HL 6-22, HL 7-22, HL 8-22, and DDR 2-22) - 609, 611 and 619 NE Third Street</u>] <u>McMinnville Oregon</u> and on file with the Planning Department)

Scope Summary:

What follows is a response to the structural components of the City of McMinnville Staff Report dated September 29, 2022. The Staff Report is a response to the information submitted by the design team that contain information prepared by the HHPR Structural Team in relation to the structural condition of the existing buildings. The initial report prepared by HHPR is dated July 29, 2022.

Response:

There is a common comment that is applied to each of the three buildings. This is:

"The structural analysis is very cursory and did not include any load test sites. Without load testing of the unreinforced masonry walls, the structural analysis did not indicate any structural issues that were significant or imminent public safety hazards, the condition of the building is not a significant determining factor requiring the demolition of the property."

- No analysis (structural calculations) was performed and would be premature based upon where we are in the process.
- Given that load testing of specific materials does not determine a building's seismic performance, and for the following additional reasons, HHPR's analysis does not include load testing of brick or other materials. Load testing the brick would be premature at this time and is typically used when the scope is to salvage the building. That scope would involve an ASCE Tier 1 Assessment and Tier 2 Retrofit. Industry knowledge regarding the shear capacity of brick-and-mortar assemblies is that they are known to be low strength in URM buildings, particularly older ones.
- An analysis of unreinforced masonry buildings (URM) is not required at this time to understand and convey the risks associated with URM buildings. We have used our knowledge and expertise as structural design professionals to convey the risks.
- Further, we have referenced FEMA documents below to further convey the risks associated with unreinforced masonry buildings.
- While our work did not find conditions that would require immediate demolition of the building structures, the list of previously presented Emergent Concerns do represent items that, if left unaddressed, could lead to a local failure or a partial collapse of the building structures.
- Items such as these are common across all buildings in that maintenance items, if left unaddressed, can become structural concerns that can lead to significant structural issues for a building. This varies across building type, age and environment. In general, the older the building and the longer without maintenance, the quicker the structural deterioration.

If we were in a position to advise the building owner, we would recommend that these items be addressed in the very near future. While the finding is that "The Historic Resource is not a hazard to the safety of the public," the emergent concerns are significant and should be addressed in the very near future.

Attachments: (Located at <u>Gwendolyn Hotel (HL 6-22, HL 7-22, HL 8-22, and DDR 2-22) - 609, 611 and 619 NE Third Street</u> <u>McMinnville Oregon</u> and on file with the Planning Department)

APPLICANT SUPPLEMENTAL RESPONSE (December 15, 2022): <u>Condition</u>. Exhibit I (Historic Resources Assessment, Architectural Resource Group, November 2022) described the second floor elevation as being in good condition, but the building appears to be in poor/marginal condition overall. Its upper parapet and roof system are intact. However, the HRA identifies a number of issues:

- o No original portions of the original ground floor storefront were visible at the interior side of the storefront.
- o Significant areas or damaged ceiling finishes and areas of water infiltration are visible at the north end of the second floor.
- o The roof surface drains to a drain at the rear, NW comer of the building, with an overflow scupper to an external leader emptying to the lower roof of 609 NE 3rd Street below. The roof drain is completely clogged, and it is therefore likely that during rain events water pools at this area of roofing, possibly infiltrating to the interior before reaching the overflow scupper.
- o The second-floor interior is vacant and has been unused for a significant period of time. Little of the original finishes remains. Finishes at the northern portion of the second floor are in poor condition. Outlines of removed partitions are visible in the remaining finish floor. Round pipe columns supported on added wood beams appear to have been added throughout to shore up the wood joists above and to distribute the load to joists below. The underside of the roof deck was not visible. Windows at the north elevation have been removed, and the openings enclosed with plywood with visible daylight at the perimeter, allowing air and water infiltration.

The HHPR Existing Building Summary (Exhibit 2) identifies the following structural deficiency in the building:

"Built up beams spanning in the north south direction supported by round pipe columns bearing on built up laminate beams to spread the load across the floor below. In some cases, the builtup laminated beams across the floor have been cut and removed. This condition compromises the structure's ability to spread the concentrated roof load across the floor below."

HHPR's initial structural review of the building, dated July 29, 2022 {Exhibit 3), identified the following issues:

- o In some cases, the built-up laminated beams across the floor have been cut and removed. This condition compromises the structure's ability to spread the concentrated roof load across the floor below.
- o The built-up beams across the floor do not appear to align with the beam lines in the floor below, which would complicate any future work.
- o The north elevation has a series of old window openings along the 2nd level that have been filled in, however the condition of the wall and infill is poor with a significant amount of water entering the building and debris from bird nests.

Attachments: (Located at <u>Gwendolyn Hotel (HL 6-22, HL 7-22, HL 8-22, and DDR 2-22) - 609, 611 and 619 NE Third Street |</u> <u>McMinnville Oregon</u> and on file with the Planning Department) **CITY RESPONSE:** The structural analysis does not indicate any structural issues that were significant or imminent public safety hazards, the condition of the building is not a significant determining factor requiring demolition of the property by itself as a factor.

The structural analysis focuses on maintenance issues that are compromising the structural integrity of the building and the overall structural integrity of all historic unreinforced masonry buildings. This would assume that all historic unreinforced masonry buildings that have not been maintained adequately are justification for demolition of historic resources.

The Structural Report, provided by Harper Houf Peterson Righellis Inc. (HHPR) dated July 29, 2022, provides an existing condition report of 609, 611, and 619 Third Street. It points out observed structural issues and concludes with emergent concerns.


Emergent Concerns

- Building 609 previously noted truss node that is out of plane over 6 inches
- Building 611 previously noted missing beams intended to spread load across floor below
- Building 619 previously noted rotten bearing condition at truss
- All Buildings previously noted overall condition of brick and mortar in locations in each building

Below is the detail for 611 NE Third Street.

- Built up beams spanning in the north south direction supported by round pipe columns bearing on built up laminate beams to spread the load across the floor below
- At north and south walls the roof beams are supported by the perimeter brick walls
- In some cases, the built-up laminated beams across the floor have been cut and removed. This
 condition compromises the structure's ability to spread the concentrated roof load across the
 floor below (see Image 6)
- The built-up beams across the floor do not appear to align with the beam lines in the floor below, which would complicate any future work

Attachments: (Located at <u>Gwendolyn Hotel (HL 6-22, HL 7-22, HL 8-22, and DDR 2-22) - 609, 611 and 619 NE Third Street |</u> <u>McMinnville Oregon</u> and on file with the Planning Department)



The report also examines three options for preserving the historic resources: 1) retain existing buildings and construct a new hotel over the top of the existing buildings; 2) retain and maintain the existing buildings and relocate the existing buildings.

The report concludes that the first option to construct a new hotel over the top of the existing buildings would require a complete seismic and structural upgrade to the buildings, and would be problematic relative to the placement of needed structural supports in the existing buildings.

The second option to retain and maintain the existing buildings would require investment in general maintenance, repair and remediation of the spaces as well as repair of the emergent concerns described above.

And the third option to relocate the three buildings is impractical due to the unreinforced masonry structure of the buildings.

OAR 660-023-0200(8)(a) Factors to Consider – Historic Integrity of the Property

APPLICANT RESPONSE (Original Application): According to the HRI, the building at 611 NE 3rd Street (referred to as 619 East Third Street in the HRI and the National Register nomination) was constructed between 1912 and 1928, and was therefore classified as a Secondary Significant Contributing structure. The Oregon Historic Sites Database notes the date of construction as 1920. As noted in the HRI

Attachments: (Located at <u>Gwendolyn Hotel (HL 6-22, HL 7-22, HL 8-22, and DDR 2-22) - 609, 611 and 619 NE Third Street |</u> <u>McMinnville Oregon</u> and on file with the Planning Department)

statement and shown in Figure 4, the building was initially constructed of buff and red brick. The lowerlevel storefronts were renovated in 1976 and replaced the brick storefront with stucco and pillars.

The 1980 HRI statement indicated that the building had been extensively altered, and noted that the first story had been faced with stucco. The HRI also indicated that the condition of the building was "good".

Though its construction date is noted as 1920, a ca. 1919 printed in the Yamhill County News-Register shows the original brick building with storefronts on the ground floor.

A historic photo provided by the Yamhill County Historical Society shows the original brick building with storefronts on the ground floor.

611 NE 3rd Street ca. 1919



Source: Yamhill County News-Register; picture of Third Street in McMinnville around 1919 from the collection of Michael Hafner.

Attachments: (Located at <u>Gwendolyn Hotel (HL 6-22, HL 7-22, HL 8-22, and DDR 2-22) - 609, 611 and 619 NE Third Street |</u> <u>McMinnville Oregon</u> and on file with the Planning Department)

The HRI includes a 1983 photo of the building. At the time of categorization as a Secondary Contributing Structure in the HRI, the storefront portion of the building had been significantly altered and covered with stucco and tile.

611 NE 3rd Street in 1983



Source: City of McMinnville Historic Resources Survey, 1983.

Attachments: (Located at <u>Gwendolyn Hotel (HL 6-22, HL 7-22, HL 8-22, and DDR 2-22) - 609, 611 and 619 NE Third Street |</u> <u>McMinnville Oregon</u> and on file with the Planning Department)

Today, the building looks much as it did in 1983, though the pillars have been painted and an awning has been added to the entrance.



611 NE 3rd Street in 2022

Source: Google Maps

Given the significant alterations since the time of its construction, the Committee can find that the building no longer retains historic integrity.

APPLICANT SUPPLEMENTAL RESPONSE (December 15, 2022): Historic Integrity. In this context, the "Historic Integrity" of the building refers to features that existed within the date range of secondary significance. While the building is largely in the same configuration as it was in 1983 when the Historic District was established, the Historic District Nominating Form did not identify any period after 1937 as historically significant; therefore, features added after that date are not considered historically significant.

As explained in Exhibit 1 (Historic Resources Assessment, Architectural Resource Group, November 2022) and the Staff Report, the historic integrity of the building has been substantially compromised since it was originally constructed, principally due to:

- Reconfiguration of the ground floor interior. 0
- Replacement of the entire ground floor between 1928 and 1948 to include a car auto 0 sales office, as shown in the Sanborn Maps.

Application and Attachments (Provided August 9, 2022) Attachment 1: Supplemental Materials (Provided November 4, 2022) Supplemental Materials (Provided December 15, 2022, and December 19, 2022) Attachment 2: Department/Agency Comments

Attachments: (Located at Gwendolyn Hotel (HL 6-22, HL 7-22, HL 8-22, and DDR 2-22) - 609, 611 and 619 NE Third Street <u>McMinnville Oregon</u> and on file with the Planning Department)

o Removal and replacement of all original ground-floor windows and window openings and re-cladding of the ground floor in stucco.

o Construction of a new inset facade with round columns.

Exhibit 1 (Historic Resources Assessment, Architectural Resource Group, November 2022) goes on to identify the following "character defining features" confirmed to be remaining with the building¹ include the following:

- o Second Story
 - Buff colored brick cladding with dark grey pigmented mortar joints.
 - Parapet with central pediment, with copings surfaced with painted stucco.
 - Pressed metal entablature with modillions and brackets.
 - Five bays of paired wood one-over-one windows surrounded by a brick soldier course and squares of cast stone.
 - Low relief belt course at windowsills.
- o Interior
 - Southeast entry stair to second floor, with pair of dual-swing doors at stair landing.
 - Portions of the ornamental wood flooring at the rear area of the second floor.

Note that the Report, while helpful, does not address "historic integrity" specifically but only "character defining features." Even if the above are components of "historic integrity," these features pertain almost exclusively to the second floor, which is unoccupied. The entire first floor of the building has lost virtually all of its historic integrity.

CITY RESPONSE: It appears that historic integrity is significantly compromised. The City agrees that the identification of primary and secondary contributing resources in the 1987 McMinnville Downtown National Register of Historic Places Historic District was based primarily on the estimated age of the structure and not the historic integrity of the extant structure. The City also agrees that the structure underwent significant modifications with the ground floor storefront modification (See Figure 5, Series of Sanborn Maps and Figure 6, Series of Photos in this decision document), however the second floor is still, for the most part, intact per the original building.

The HRA report clearly states that all three properties are important in terms of historic significance as they represent the time period of the McMinnville National Register of Historic Places Historic District context statement relative to the emergence of automobile transportation in McMinnville. It then describes that a building's historic integrity is different from its historic significance and is reflective of the materials, form and massing that are original to the building from the time period of its significance.

- Attachment 1: Application and Attachments (Provided August 9, 2022) Supplemental Materials (Provided November 4, 2022) Supplemental Materials (Provided December 15, 2022, and December 19, 2022) Attachment 2: Department/Agency Comments Attachment 2: Public Testimony
- Attachment 3: Public Testimony

¹ The Report also lists the building's massing and number of stories as "character-defining features," but loss of these features would only occur if the building had been demolished to some extent and are not properly considered part of the building's "historic integrity," as they indicate no more than that the building still exists with the same number of stories. Indeed, all of these characteristics would be the same even if the building had been gutted and refinished entirely. Regardless, the above factor concerns "historic integrity," not "character defining features."

Attachments: (Located at <u>Gwendolyn Hotel (HL 6-22, HL 7-22, HL 8-22, and DDR 2-22) - 609, 611 and 619 NE Third Street |</u> <u>McMinnville Oregon</u> and on file with the Planning Department)

For 611 NE Third Street, the first floor has been significantly modified and the second floor appears to remain intact, including original wood windows, original brick and cast concrete elements, and original pressed metal cornice. Per the HRA Report they are in generally in good condition.



Original wood windows, frames and sash

Original brick and cast concrete elements

Original pressed metal cornice

611 NE 3rd Street, current view (ARG, October 2022)

However, as the applicant points out, the historic integrity is based on the historic context of the National Register of Historic Places nomination which identified the emergence of the automobile industry for the historic context and integrity of this property. Unfortunately the most significant changes to this property are the original ground floor automobile bays that have been removed and modified.

OAR 660-023-0200(8)(a) Factors to Consider – Age of the Property

APPLICANT RESPONSE (Original Application): As noted, the building at 609 NE 3rd Street was constructed in 1904 and is 118 years old. The building at 611 NE 3rd Street was constructed in 1920 and is 102 years old. The building at 619 NE 3rd Street was constructed in 1923 and is 99 years old.

As noted in the structural report included as Appendix C, all three buildings are showing signs of their age.

APPLICANT SUPPLEMENTAL RESPONSE (December 15, 2022): <u>Age.</u> The actual date of construction is unknown, the Historic District Nominating Form identifies its construction year as between 19 I 2 and 1928. A photo dated 1919 included in the application materials show the building nearing completion.

Attachments: (Located at <u>Gwendolyn Hotel (HL 6-22, HL 7-22, HL 8-22, and DDR 2-22) - 609, 611 and 619 NE Third Street |</u> <u>McMinnville Oregon</u> and on file with the Planning Department) **CITY RESPONSE:** The date of construction falls within the historic context statement of the McMinnville National Register of Historic Places context statement. Only the second floor retains historic integrity from that time period.



Original Structure, circa 1919

Current Structure

OAR 660-023-0200(8)(a) Factors to Consider – Historic Significance of the Property

APPLICANT RESPONSE (Original Application): As described in the McMinnville Historic Preservation Plan (Ord. 5068), the HRI defined the historic resource classes in the following way:

- Distinctive: Resources outstanding for architectural or historic reasons and potentially worthy
 of nomination to the National Register of Historic Places.
- Significant: Resources of recognized importance to the City due to historical association or architectural integrity, uniqueness, or quality.
- Contributory: Resources not in and of themselves of major significance, but which enhance the overall historic character of the neighborhood or City. Removal or alteration would have a deleterious effect on the quality of historic continuity experienced in the community.
- Environmental: This category includes all resources surveyed that were not classified as distinctive, significant, or contributory. The resources comprise an historic context within the community.

As noted in the 1987 National Register nomination, buildings on the McMinnville HRI were classified based on the building date, building style, type and number of alterations, building setback, and roof shape. At the time, there were 52 contributing (Primary and Secondary) and 14 non-contributing buildings in the district.

The National Register nomination describes the categories as such:

1. Primary Significant Contributing: Structures are classified as Primary Significant if they were built on or before 1912, or reflect the building styles, traditions, or patterns of structures

Attachments: (Located at <u>Gwendolyn Hotel (HL 6-22, HL 7-22, HL 8-22, and DDR 2-22) - 609, 611 and 619 NE Third Street |</u> <u>McMinnville Oregon</u> and on file with the Planning Department)

typically constructed before this date. These buildings represent the primary period of construction and development in downtown McMinnville from initial settlement in 1881 to 1912, when city improvements and use of the Oregon Electric and Southern Pacific Railroad service prompted new construction in the downtown area.

- 2. Secondary Significant Contributing: Structures are classified as Secondary Significant if they were built in or between 1913 and 1937. These buildings represent the secondary period of construction and development from the increase of city improvements and auto traffic.
- 3. Historic Non-Contributing: Structures are classified as Historic Non-Contributing if they were built either during the primary or secondary periods of construction but have been so altered over time that their contributing elements (siding, windows, massing, entrances, and roof) have been lost or concealed. If their contributing elements were restored, these buildings could be reclassified as Primary of [sic] Secondary Significant.
- 4. Compatible Non-Historic and Non-Contributing: Structures are classified as Compatible Non-Contributing if they were built after 1937 (When the nomination was being prepared in 1987, buildings constructed in 1937 were then 50 years old and met the threshold for National Register eligibility). but are compatible architecturally (i.e. scale, materials, use) with the significant structures and the historic character of the district.
- 5. Non-Compatible Non-Contributing: Structures are classified as Non-Compatible Non-Contributing if they were built after 1937 and are incompatible architecturally (i.e. scale, materials, and use) with the significant structures and the historic character of the District.
- 6. Vacant: Properties are classified as Vacant if there are no buildings sited on them (i.e., vacant lots, alleys, parking lots).

The HRI statements of historical significance do not provide any detail about why the buildings were classified as Primary or Secondary resources, aside from the date of construction, so it is difficult to determine what features of the buildings warranted their classification. Arguably, as described below, each of these buildings could have met the criteria for designation as Historic Non-Contributing buildings, as they met the age threshold but had been substantially altered prior to their HRI designations.

Likewise, the building at 611 NE 3rd Street had been substantially altered at the ground level. The ground floor siding had been changed from brick to stucco; windows had been removed and replaced; and the primary entrance had been enclosed. Only the massing and roof remained intact. The ground level and upper level present a jarring contrast in style and material.

+++

This is a square brick two story structure situated middle block between Ford and Galloway facing south on Third Street. The façade is five bayed, the second story windows being one over one double hung sash, paired, each pair articulated by rows of stretchers. A prominent bracketed and modillioned cornice line stretches the length of the façade above these windows. A parapet wall with a central gable rises three feet above the cornice line. The façade is faced with common bond buff brick above the first floor. Extensively altered, the first story of the façade is faced with scored stucco and ahs been cutaway to expose two pillars. A stairwell opens onto the street at the extreme east end. The building has been joined to another at its rear which faces Fourth Street on the north. In 1928, the building housed a garage.

The statement of significance explains the original physical characteristics of the buildings, but notes that the first-floor facade was "extensively altered" with stucco cladding and has been "cutaway to expose two pillars." The photos below illustrate the scope of how the building's fa1yade was altered after its period of significance:



1 611 NE 3rd Street (1948)

Attachments: (Located at <u>Gwendolyn Hotel (HL 6-22, HL 7-22, HL 8-22, and DDR 2-22) - 609, 611 and 619 NE Third Street</u>] <u>McMinnville Oregon</u> and on file with the Planning Department)

2 611 NE 3rd Street (1983)



"Historic Significance" is not defined in OAR 660-033-023. However, OAR 660-033-023(5)(a) explains that the "evaluation of significance" should be based on the following²:

"(A) Significant association with events that have made a significant contribution to the broad patterns of local. regional, state, or national history;

(B) Significant association with the lives of persons significant to local, regional, state, or national history;

(C) Distinctive characteristics of a type. period, or method of construction, or represents the work of a master, or possesses high artistic values, or represents a significant and distinguishable entity whose components may lack individual distinction;

(D) A high likelihood that, if preserved, would yield information. important in prehistory or history; or

Attachment 1:Application and Attachments (Provided August 9, 2022)
Supplemental Materials (Provided November 4, 2022)
Supplemental Materials (Provided December 15, 2022, and December 19, 2022)Attachment 2:Department/Agency Comments

² Note that these are virtually identical to the National Register's "Criteria for Evaluation."

Attachments: (Located at <u>Gwendolyn Hotel (HL 6-22, HL 7-22, HL 8-22, and DDR 2-22) - 609, 611 and 619 NE Third Street</u> <u>McMinnville Oregon</u> and on file with the Planning Department)

Attachment 3: Public Testimony

(E) Relevance within the local historic context and priorities described in the historic preservation plan. "

With respect to (A), the Historic District's significance statement does not connect the building with any significant events. With respect to (B), the building is not noted as being associated with any particular person significant to local, regional, state, or national history. With respect to (C), there is no evidence that the building possessed a particularly distinctive or notable design, artistic values, "or represents a significant and distinguishable entity whose components may lack individual distinction." With respect to (D), given the substantial changes to the building, only the second-floor facade is indicative of historic character, but it is not clear how this "yields information important in prehistory or history."

Finally, with respect to (E) the Historic District's nominating form describes the local historic context for primary contributing buildings as follows:

"Structures are classified as Secondary-Significant if they were built in or between 1913 and 1937. These buildings represent the secondary period of construction and development from the increase of city improvements and auto traffic."

All that is required to qualify a building as Secondary-Significant is construction within the date range above. According to its nomination form, the building was included because it was built sometime between I912 and I928.

CITY RESPONSE: Both the National Register of Historic Places and the City of McMinnville have adopted provisions that identify the property as historically significant per the National "Register of Historic Places McMinnville Historic District nomination and the City of McMinnville's classification of the property as a "B" (Significant) historic resource on the McMinnville Historic Landmarks Inventory.

Although, if reviewed now, the property could be classified differently, that does not negate the policy action that has occurred. With that said, the assigned historic significance is not a standalone factor for preservation or demolition.

The McMinnville Downtown Historic District National Register of Historic Places nomination provides the following as the overall summary of the statement of significance for the historic district for a time period of 1880 – 1937.

The McMinnville Historic District is an area of approximately 15 acres in which the unifying theme represented by the 51 contributing buildings is the parallel development of commerce and railroad and highway transportation in the bustling Willamette Valley farming community and county seat between 1880 and 1937. The district meets National Register Criteria A and C in the context of local history as the place where the community's largest, best preserved and most noteworthy historic commercial buildings are concentrated. The district extends 6½ blocks along Third Street, historically the main, east-west stem of the business district. Buildings along Third Street represent several phases of development but have a marked cohesion by virtue of their density, common scale, materials and overall design elements. While ground story storefronts have been altered over the years, distinguishing features of the upper stories are intact and provide visual continuity. Descendents of many of the community's early settlers are owners of property or businesses within the district today.

(McMinnville Downtown Historic District, Section Number 8, Page 1)

The McMinnville Historic Preservation Plan has the following language for the historic context of McMinnville's historic resources for the time period that most influenced the building at 611 NE Third Street:

Motor Age, Boom and Bust (1903-1940)

This period marked the arrival of the automobile. Most of the garages added to the houses surveyed were built during this period. The city was amid a massive population growth extending from 1900 through 1910 and increased prosperity with industrial growth provided jobs and steady wages. By 1914 a spur from the main interurban railroad corridor along the Willamette Valley linked the city with Portland and cities to the south. Building construction grew considerably from 1900 to 1909 relative to pre-1900 construction, and then nearly doubled during the 1910s.⁵

Population growth continued between 1910 and 1940, increasing from 2,767 in 1920 to 3,706 in 1940.⁶ New industries established in the city and surrounding area included including a small foundry, a machine shop, a planning mill, a creamery, and an incandescent and arc light factory. The launch of Prohibition in 1919 devastated the hops industry, the area's second-most profitable crop, motivating farmers to diversify their products to include legumes, clover, and animal products.

(McMinnvIlle Historic Preservation Plan, page 16)

611 NE Third Street is not listed as a building as exemplary of this time period.

Commercial buildings from this period of construction (1913-1937) include:

- 226 E 3rd Street (ca. 1913), Commercial style
- 225 E 3rd Street (1918), Commercial style
- Spence Building, 425 E 3rd Street (1925), Commercial style
- 236 E 3rd Street (ca. 1930), Commercial style

(McMinnvIlle Historic Preservation Plan, page 18)

However, based on the methodology at the time (which appears to be relative to primarily the date the building was originally constructed and not the historic integrity of the building or how much the building actually reflects its original architecture), the subject property is listed as a "Secondary Significant Contributing" property in the McMinnville Downtown Historic District National Register of Historic Places nomination and is identified as a "Significant" resource on the McMinnville Historic Resources Inventory.

As discussed above, the historic integrity of the building has been significantly modified since its original construction.

OAR 660-023-0200(8)(a) Factors to Consider – Value to the Community

APPLICANT RESPONSE (Original Application): The value the buildings current(ly) provide to the community include providing a consistent edge along historic 3rd Street corridor, jobs for office-based employees, and a reminder of the community's past. The buildings provide minimal street-level activation due to their uses as offices, and deferred maintenance of the buildings has resulted in interior and exterior damage as noted in the structural report included as Appendix C.

The proposed development provides the same value to the community, and additional values. The building retains the 0 ft. setback along 3rd and Ford streets to provide a continuous street wall in accordance with historic downtown development patterns. The ground floor will be activated by retail and restaurant uses, and outdoor seating is anticipated to create a lively atmosphere during the warmer months. The new building will be energy- efficient and modern while nodding to the historic structures surrounding it. It will also provide employment for approximately 60 people, more than three times as many people currently employed on the site.

APPLICANT SUPPLEMENTAL RESPONSE (December 15, 2022): <u>Value to the Community.</u> Within living memory the building has been used as an automotive repair shop, car dealership, and as an office of the New Register and small retail space, which occupies only the bottom floor. The building is not associated with any particularly meaningful community history, has never been used as a community gathering place, and does not appear to have any value to the community beyond its inclusion in the downtown historic district.

CITY RESPONSE: Balancing the assumptions that the subject structure does not retain much historic integrity, and is financially infeasible to rehabilitate, the replacement project has more value to the community than the preservation of the building.

611 NE Third Street does not appear to have the historic integrity that many believe that it has due to the amount of modifications that have occurred. The City has received several letters from the public asking to save the historic properties. 611 NE Third Street is part of the historic building fabric of Third Street in McMinnville, a built environment which collectively has a lot of value to the community. Any replacement project would need to be able to become an asset to that built environment and not a disrupter. Presumably the downtown overlay district design standards were developed to ensure that infill on Third Street would compliment the existing built environment. And any replacement project would need to comply with those design standards (Section 17.59 of the McMinnville Municipal Code.

611 NE Third Street also is a two-story building where both floors have not been adequately maintained and the full vitality of the building is not realized. The applicant provided a cost analysis in their application that indicates that the cost of rehabilitating the structure and the return yield on the square footage of the rehabilitated space would not be financed as the project would not yield a positive return for 40 years.

The applicant has indicated that this cost to fully renovate the buildings would be approximately

\$12,025,000 inclusive of land cost, soft costs, and hard costs. Tenant improvements would cost an additional \$35 per sq. ft, for a total project cost of \$12,806,200. The achievable rents would be \$25 per sq. ft., with approximately 22,320 sq. ft. of rentable area, or \$558,000 effective gross income per year. Operating expenses are assumed at 38 percent of gross income, along with mortgage loan interest. The net operating income (NOI) including debt service would be (\$111,861) a year, or a loss of \$111,861 each year.

In this scenario, it would take the project approximately 40 years to recoup the initial rehabilitation cost and start making a profit. This would be unable to receive funding from a bank or investor and therefore is highly unlikely, if not impossible.

(Application Narrative, page 3)

The costs to rehabilitate the building and fully activate both floors will require higher lease rates than are currently in the McMinnville downtown market, which will either significantly impact the local lease market downtown negatively impacting existing businesses downtown or prevent a rehabilitation project from moving forward leading to further deterioration of the building. A hotel with revitalized ground floor commercial space will generate a downtown consumer market for downtown businesses and create more vitality on the street. The project will need to meet the Downtown Design Overlay District code criteria for new construction, including mimicking the character and scale of the existing structures downtown.

OAR 660-023-0200(8)(a) Factors to Consider – Economic Consequences

APPLICANT RESPONSE: The economic consequences of retaining the structures include cost, activity, and employment. The current use of all three buildings is office, which is a low activity use on McMinnville's main commercial street.

Theoretically one or more of the buildings could be renovated to house a more active use that made a greater contribution to the streetscape. However, most alternative uses would require seismic upgrades to meet current building code at a significant out-of-pocket cost. It is reasonable to assume that if the current property owners had the means or desire to make those upgrades, they would have done so. The office uses occupying these buildings are low-intensity and do not attract foot traffic. Typically, people visit offices to work or by appointment to meet with those working within. Though office employees will eat at nearby restaurants and coffee shops, many downtowns prefer to have office uses located on upper floors to allow more active uses at the street level.

The economic consequences of removing the structures are largely positive. Approximately 20 people are employed in the existing buildings. The Gwendolyn Hotel is expected to employ

Attachments: (Located at <u>Gwendolyn Hotel (HL 6-22, HL 7-22, HL 8-22, and DDR 2-22) - 609, 611 and 619 NE Third Street |</u> <u>McMinnville Oregon</u> and on file with the Planning Department)

Attachment 1:
 Application and Attachments (Provided August 9, 2022)

 Supplemental Materials (Provided November 4, 2022)

 Supplemental Materials (Provided December 15, 2022, and December 19, 2022)

 Attachment 2:
 Department/Agency Comments

approximately 60 people, in addition to employees of the ground floor restaurant and retail uses. These employees will also eat at nearby restaurants and shop at nearby stores, while the street level will be activated.

In addition, the new hotel will pay the City's lodging tax and the value of the development will be much greater than the existing development, which will result in increased property tax revenue to support urban renewal area activities. There will be new lodging options in downtown McMinnville that are expected to draw visitors from the Portland metro region and beyond. These visitors will contribute to the economic vitality of downtown McMinnville and nearby areas.

CITY RESPONSE: The replacement plan for a multi-story hotel and ground floor retail would benefit McMinnville economically. McMinnville needs more Class A office space, especially in its city center. However, due to long-term disinvestment in the second story of this building the costs of stabilizing the building and providing Class A office space is more than the market will bear which would lead to continued disinvestment in the second story and no office vitality outside of the ground floor. A hotel and ground floor commercial space would not be detrimental to McMinnville economically, as the downtown economy is emerging as a tourism destination, with tourists and local residents combining to support local food and beverage establishments and retail boutiques. In recent years, several lodging enterprises in downtown McMinnville have flourished and contributed positively to the overall economy of McMinnville.

OAR 660-023-0200(8)(a) Factors to Consider – Design or Construction Rarity

APPLICANT RESPONSE (Original Application): Each of the buildings is fairly utilitarian in design and are not identified as examples of rare design or construction in the HRI or the National Register nomination. They are modest, functional structures that have been significantly altered over the years.

According to the McMinnville Historic Preservation Plan (Ord. 5068), as of May 2018 there were 558 properties listed on the HRI at the top three levels (Distinctive, Significant, and Contributing). Sixty-nine (or 12 percent) were classified as Distinctive; 200^3 (or 36 percent) were listed as Significant and 289 (or 52 percent) were listed as Contributory. Therefore, as none of the buildings proposed for demolition are listed as Distinctive, they are not rare structures within the City.

APPLICANT SUPPLEMENTAL RESPONSE (December 15, 2022): The building is not identified as being rare at all in terms of design or construction.

CITY RESPONSE: 611 NE Third Street does not possess any specific design or construction standard that would be described as rare or significant for McMinnville, except for the second floor exterior façade's brick corbeling that is present on many historic buildings in downtown McMinnville.

<u>OAR 660-023-0200(8)(a) Factors to Consider – Consistency and Consideration of other Policy Objectives</u> in the Comprehensive Plan.U

APPLICANT RESPONSE: Other relevant policy objectives of the McMinnville Comprehensive Plan include cultural, historical, and educational resources; economic development policies; and energy policies. Each of these policies is addressed in more detail in Section 5 of this narrative.

The relevant cultural and historical resource policies of Comprehensive Plan Chapter II include:

Goal III 2: To preserve and protect sites, structures, areas, and Objects of historical, cultural, architectural, or Archaeological significance to the city of McMinnville.

The relevant economic development policies of Comprehensive Plan Chapter IV include:

Goal IV 1: To encourage the continued growth and diversification of McMinnville's economy in order to enhance the general well-being of the community and provide employment opportunities for its citizens.

Goal IV 2: To encourage the continued growth of McMinnville as the commercial center of Yamhill County in order to provide employment opportunities, goods, and services for the city and county residents.

Goal IV 3: To ensure commercial development that maximizes efficiency of land use through utilization of existing commercially designated lands, through appropriately locating future neighborhood-serving and other commercial lands, and discouraging strip development.

Goal IV 4: To promote the downtown as a cultural, administrative, service, and retail center of McMinnville.

The relevant energy policies of Comprehensive Plan Chapter VIII include:

Goal VIII 2: To conserve all forms of energy through utilization of Land use planning tools.

178.00 The City of McMinnville shall encourage a compact urban development pattern to provide for conservation of all forms of energy.

179.00 The City of McMinnville shall amend pertinent ordinances to allow for design techniques which increase the efficient utilization of land and energy. Areas to examine shall include, but not be limited to:

- 1. The zoning ordinance requirements, including density, lot areas, and setbacks to increase utilizable space in lots, while maintaining health and safety standards.
- 2. The geographic placement of various uses (commercial, industrial, residential) on the Comprehensive Plan Map to encourage energy-efficient locations.

[...]

180.50 The City of McMinnville supports local sustainability and endorses the utilization of proven and innovative energy efficient design and construction technologies to reduce building heat-gain, lower energy consumption, and lessen pollutant output. (Ord. 4903, December 9, 2008)

Attachments: (Located at <u>Gwendolyn Hotel (HL 6-22, HL 7-22, HL 8-22, and DDR 2-22) - 609, 611 and 619 NE Third Street |</u> <u>McMinnville Oregon</u> and on file with the Planning Department)

Collectively, these policies call for balancing the protection of important historic and cultural resources with the efficient use of limited land within existing commercial centers, including downtown, and further establishing downtown as the cultural, employment, and retail center of McMinnville.

The subject site is currently occupied by three heavily altered low-rise buildings that are underutilized in terms of floor area, employment, and services. New construction on this site would advance all the City's Comprehensive Plan goals while avoiding negative impacts to "Distinctive" buildings elsewhere in the downtown.

CITY RESPONSE: Please see below for a discussion of compliance with the City o **McMinnville's Comprehensive Plan policies.** In summary, the proposed demolition of 611 NE Third Street does not meet the City's Comprehensive Plan goals for preservation of historic resources, however the demolition of the subject structure coupled with the redevelopment of the site does meet many of the City's economic development comprehensive plan policies.

OAR 660-023-0200, Section 8(a):

OVERALL FINDING, SATISFIED WITH CONDITION OF APPROVAL #1: OAR 660-023-0200, Section 8(a) does apply to this land-use application. OAR 660-023-0200, Section 8(a) states that the following factors must be considered when making a decision to approve, approve with conditions or deny an application for a historic resource on the National Register of Historic Places: condition, historic integrity, age, historic significance, value to the community, economic consequences, design or construction rarity, and consistency with and consideration of other policy objectives in the acknowledged comprehensive plan. But OAR 660-023-0200, Section 8(a) does not provide clear and objective criteria as to how to consider the factors and how many factors need to support an approval, approval with conditions or denial. Per the analysis above, 611 NE Third Street does not appear to be in bad structural condition and has lost all of its historic integrity on the ground floor, however the second floor and roofline appear to be historically original to the building. The value to the community could be described in two ways – historic value and overall value.

However, some of the factors are dependent upon a redevelopment plan that fits within the existing Third Street built environment as a complimentary attraction and asset and not a disrupter. The City of McMinnville has adopted Design Guidelines and Standards for New Construction in the Downtown Overlay District (Section 17.59 of the McMinnville Municipal Code), as a means to ensure that new development will build upon the overall sense of place on Third Street. A condition of approval needs to be established that the demolition of 611 NE Third Street will not be approved without the successful approval of a replacement plan for the site that meets all of the city's local regulations, state regulations and federal regulations.

CONDITION OF APPROVAL #1: The Certificate of Approval for Demolition of 611 NE Third Street is contingent upon a replacement project that meets all of the city's local regulations, state regulations, and federal regulations, including DEQ requirements, directions and guidance related to any DEQ LUST case contained in a Contaminated Media Management Plan (CMMP) or instrument such as an Easement and Equitable Servitudes. A demolition permit will not be issued until that has been established. The penalty for demolition without a permit will be equal to the real market value of the most recent assessor's statement for both the structure and the land paid to the

Attachments: (Located at <u>Gwendolyn Hotel (HL 6-22, HL 7-22, HL 8-22, and DDR 2-22) - 609, 611 and 619 NE Third Street |</u> <u>McMinnville Oregon</u> and on file with the Planning Department)

City's Historic Preservation Fund. This will be assessed annually until the property is successfully redeveloped.

OAR 660-023-0200, Section 8

(b) May apply additional protection measures. for a National Register Resource listed in the National Register of Historic Places after the effective date of this rule, additional protection measures may be applied only upon considering, at a public hearing, the historic characteristics identified in the National Register nomination; the historic significance of the resource; the relationship to the historic context statement and historic preservation plan contained in the comprehensive plan, if they exist; the goals and policies in the comprehensive plan; and the effects of the additional protection measures on the ability of property owners to maintain and modify features of their property. Protection measures applied by a local government to a National Register resource listed before the effective date of this rule continue to apply until the local government amends or removes them; and

APPLICANT'S RESPONSE: None.

FINDING: NOT APPLICABLE. The analysis above demonstrates that the structure at 611 NE Third Street does not have significant historic integrity on the first floor but some historic integrity on the second floor, and the structure does not have a relationship to the historic context statement of the National Register of Historic Places nomination outside of the year in which it was originally built, that would merit a need for additional protection measures outside of the City of McMinnville's Historic Preservation Code, Chapter 17.65 of the McMinnville Municipal Code.

OAR 660-023-0200, Section 8

(c) Must amend its land use regulations to protect National Register Resources in conformity with subsections (a) and (b). Until such regulations are adopted, subsections (a) and (b) shall apply directly to National Register Resources.

APPLICANT'S RESPONSE: The City of McMinnville is in the process of amending its zoning code to comply with these provisions. Until those amendments are effective (anticipated in Summer/Fall 2022) the provisions of this section are applicable.

FINDING: SATISFIED. The City concurs with the applicant's response.

- (9) Removal of a historic resource from a resource list by a local government is a land use decision and is subject to this section.
 - (a) A local government must remove a property from the resource list if the designation was imposed on the property by the local government and the owner at the time of designation:
 - (A) Has retained ownership since the time of the designation, and
 - (B) Can demonstrate that the owner objected to the designation on the public record, or
 - (C) Was not provided an opportunity to object to the designation, and
 - (D) Requests that the local government remove the property from the resource list.
 - (b) Except as provided in subsection (a), a local government may only remove a resource from the resource list if the circumstances in paragraphs (A), (B), or (C) exist.
 - (A) The resource has lost the qualities for which it was originally recognized;
 - (B) Additional information shows that the resource no longer satisfies the criteria for recognition as a historic resource or did not satisfy the criteria for recognition as a historic resource at time of listing;

Attachments: (Located at <u>Gwendolyn Hotel (HL 6-22, HL 7-22, HL 8-22, and DDR 2-22) - 609, 611 and 619 NE Third Street |</u> <u>McMinnville Oregon</u> and on file with the Planning Department)

(C) The local building official declares that the resource poses a clear and immediate hazard to public safety and must be demolished to abate the unsafe condition.

APPLICANT'S RESPONSE: None.

FINDING: SATISFIED WITH CONDITON OF APPROVAL #2. If the structure at 611 NE Third Street is demolished it will automatically be removed from the McMinnville Historic Resources Inventory.

CONDITION OF APPROVAL #2: 611 NE Third Street, McMinnville Historic Resource Inventory B872 will be automatically removed from the McMinnville Historic Resource Inventory when the extant structure on the subject property is demolished.

- (10) A local government shall not issue a permit for demolition or modification of a locally significant historic resource during the 120-day period following:
 - (a) The date of the property owner's refusal to consent to the historic resource designation, or
 - (b) The date of an application to demolish or modify the resource if the local government has not designated the locally significant resource under section (6).

APPLICANT'S RESPONSE: None.

FINDING: NOT APPLICABLE. The structure at 611 NE Third Street has already been designated a McMinnville Historic Resource.

Comprehensive Plan Volume II:

The following Goals, Policies, and Proposals from Volume II of the Comprehensive Plan provide criteria applicable to this request:

The implementation of most goals, policies, and proposals as they apply to this application are accomplished through the provisions, procedures, and standards in the city codes and master plans, which are sufficient to adequately address applicable goals, polices, and proposals as they apply to this application.

The following additional findings are made relating to specific Goals and Policies:

GOAL II 1: TO PRESERVE THE QUALITY OF THE AIR, WATER, AND LAND RESOURCES WITHIN THE PLANNING AREA.

2.00 The City of McMinnville shall continue to enforce appropriate development controls on lands with identified building constraints, including, but not limited to, excessive slope, limiting soil characteristics, and natural hazards.

APPLICANT RESPONSE (Original Application): None

APPLICANT RESPONSE (December 15, 2022): A draft Contaminated Media Management Plan (CMMP) that addresses all three properties has been included (Contaminated Media Management Plan, October 13, 2022). The CMMP is a requirement of the Prospective Purchaser Agreement between the Applicant and

Attachments: (Located at <u>Gwendolyn Hotel (HL 6-22, HL 7-22, HL 8-22, and DDR 2-22) - 609, 611 and 619 NE Third Street |</u> <u>McMinnville Oregon</u> and on file with the Planning Department)

Oregon Department of Environmental Quality ("DEQ"). As a practical matter, former automotive shops and fuel stations are routinely redeveloped and there is nothing about these buildings that presents a unique risk. The draft CMMP requires removal and safe disposal of any contaminated media (i.e. soil or ground water), and recommends only standard protective measures to mitigate the limited identified risk of petroleum contamination.

This is sufficient to satisfy Goal II of the City's Comprehensive Plan, which implements Statewide Planning Goal 6. Goal 6 requires that the local government establish that there is a reasonable expectation that the use for which land use approval is requested will also be able to comply with the state and federal environmental quality standards that it must satisfy to be built. Hess v. City of Corvallis, 70 Or LUBA 283 (2014). The City's comprehensive plan does not address soil contamination, and with respect to water, Policy 10.00 of the Comprehensive Plan provides that "The City of McMinnville shall cooperate with the Oregon Department of Environmental Quality, the Mid-Willamette Valley Council of Governments, and other appropriate agencies and interests to maintain water quality and lo implement agreed upon programs for management of the water resources within the planning area." The Applicant's ongoing work with DEQ through the PPA process is evidence not only that DEQ will provide sufficient oversight to ensure the safety of workers and the public, but also demonstrates that the Application will be able to comply with DEQ's standards.

FINDING: SATISFIED WITH CONDITION OF APPROVAL #3

CONDITION OF APPROVAL #3: The applicant must demonstrate how construction activities regarding known pollutants residing under the structures onsite will not negatively affect development onsite, and not negatively affect the adjoining properties, including the city's right of ways.

8.00 The City of McMinnville shall continue to seek the retention of high water quality standards as defined by federal, state, and local water quality codes, for all the water resources within the planning area.

APPLICANT RESPONSE: None

FINDING: SATISFIED WITH CONDITION OF APPROVAL #4.

CONDITION OF APPROVAL #4: The Applicant must demonstrate that its onsite excavation and building demolition activities do not degrade water quality in the area of the site, adjoining properties, the LUST site, the City's Right of Way and downstream users and properties.

10.00 The City of McMinnville shall cooperate with the Oregon Department of Environmental Quality, the Mid-Willamette Valley Council of Governments, and other appropriate agencies and interests to maintain water quality and to implement agreed upon programs for management of the water resources within the planning area.

APPLICANT RESPONSE: None

FINDING: SATISFIED WITH CONDITION OF APPROVAL #5.

CONDITION OF APPROVAL #5: The Applicant must demonstrate compliance with the Department of Environmental Quality and other appropriate agencies that its onsite excavation and building demolition

Attachments: (Located at <u>Gwendolyn Hotel (HL 6-22, HL 7-22, HL 8-22, and DDR 2-22) - 609, 611 and 619 NE Third Street |</u> <u>McMinnville Oregon</u> and on file with the Planning Department)

activities do not degrade water quality in the area of the site, adjoining properties, the LUST site, the City's Right of Way and downstream users and properties.

GOAL III 2: TO PRESERVE AND PROTECT SITES, STRUCTURES, AREAS, AND OBJECTS OF HISTORICAL, CULTURAL, ARCHITECTURAL, OR ARCHAEOLOGICAL SIGNIFICANCE TO THE CITY OF McMINNVILLE.

APPLICANT RESPONSE: The proposed development will provide short-term lodging and retail services for the downtown McMinnville community. These services will both meet an identified demand and provide employment to local residents. The current businesses on the site employ approximately 20 people; the proposed development is expected to employ approximately 60 people. These employment opportunities will include hospitality, service industry, and management positions.

The subject site is currently occupied by three heavily altered low-rise buildings that are underutilized in terms of floor area, employment, and services. New construction on this site would advance all the City's Comprehensive Plan goals while avoiding negative impacts to "Distinctive" buildings elsewhere in the downtown.

FINDING: NOT SATISFIED. The focus of this comprehensive plan goal is to preserve and protect structures that have special historical or architectural significance. A demolition clearly does not meet that intent. The Historic Landmarks Committee, after reviewing the application materials and receiving testimony, decided that other applicable criteria for the consideration of the demolition were met and therefore the demolition was approved. Findings for those other applicable review criteria are provided below.

16.00 The City of McMinnville shall support special assessment programs as well as federal grants-in-aid programs and other similar legislation in an effort to preserve structures, sites, objects, or areas of significance to the City.

FINDING: SATISFIED. The City is supportive of all of these programs to aid historic preservation.

17.00 The City of McMinnville shall enact interim measures for protection of historic sites and structures. Those measures are identified in the McMinnville Comprehensive Plan, Volume I, Chapter III.

FINDING: SATISFIED. Chapter III of Volume 1 of the McMinnville Comprehensive Plan states the following:

A viable preservation program for the city will involve four steps: (1) the adoption of goals and policies in the Comprehensive Plan supporting the preservation of historic resources and establishing a process to achieve stated objectives; (2) the formation of a historic preservation/landmarks committee; (3) the completion of a comprehensive inventory of the historic resources in the planning area; and (4) the implementation of preservation techniques, possibly through an historic preservation ordinance, to protect and conserve the identified resources.

Based on the information contained herein, and the work of the Citizens' Advisory Committee Community Needs Subcommittee, the City finds that:

Attachments: (Located at <u>Gwendolyn Hotel (HL 6-22, HL 7-22, HL 8-22, and DDR 2-22) - 609, 611 and 619 NE Third Street |</u> <u>McMinnville Oregon</u> and on file with the Planning Department)

- 1. There are sites, structures, objects, and areas that are of importance to McMinnville because of their historical, cultural, architectural archeological significance at the local, state, or national level. Some of the sites and structures are (or are in the process of being) designated to state and national historical lists.
- 2. There may be pressure to destroy or alter historically significant sites and structures in the future. There is no active historical, or preservation program in McMinnville at this time to resolve conflicts between historical resources and developmental proposals.
- 3. Completion of Phase I of the inventory of the historic resources in McMinnville has been completed. Approximately 0.9 of a square mile of the McMinnville core (the area bounded by Fifteenth Street on the north, Fellows Street on the south, Elmwood Avenue on the west, and Kirby Street on the east) has been surveyed and some 500 potential historic resources have been identified. The survey, under the direction of Janice Rutherford, involved the efforts of some 30 volunteers, who, after attending training sessions by professional preservationists, conducted the field work and research necessary to identify the resources. Completion of this survey for the remainder of the city should be a priority concern in the historic preservation program established by the City.
- 4. Historical structures should be recognized as underutilized resources that could potentially be restored and/or adapted for beneficial urban uses. Preservation techniques applicable to the historical structures identified in the core area of the city could assist in the continued redevelopment of the central business district.
- 5. The historical designation of sites and structures within the core business area could involve large economic ramifications for the city and property owners. A variety of incentives for rehabilitiation of

historically designated properties does exist. A feasibility analysis of the economic advantages and disadvantages of establishing historical sites and/or districts downtown needs to be made.

- 6. Preservation of historical sites and structures will necessarily involve procedures that regulate the alteration, and/or demolition of historically designated properties. The cooperation of owners of potential historical sites and structures will, therefore, be necessary for a viable preservation program.
- 7. A number of local groups and citizens, including the Chamber of Commerce, Committee on Redevelopment, various civic and social groups, and local historical groups, have expressed interest in an historical preservation program. Enlistment of volunteers for the completion of the comprehensive inventory of historical resources and other preservation projects should be explored.

- 8. There are a number of state and federal antiquity codes that may assist in the preservation of the historical resources in our city, and provide some financial incentives for preserving our heritage. Those codes are noted in the background information for the comprehensive plan.
- 9. The involvement of the private sector of the city is of paramount importance to the development of a preservation program. The primary initiative for setting up such a program will come from the governmental sector. However, it is only through the cooperation of property owners, volunteer workers, knowledgeable citizens, and governmental leaders that such a program will be made workable.
- 10. A program involving creation of an Historical Landmark Committee, a local Historical Landmarks Register, and an Historical Ordinance is being proposed by the City to establish a historical presentation program. Implementation of the program is expected to take a considerable amount of study, discussion, and therefore, time. Interim preservation measures shall be enforced until formal adoption and implementation of a preservation program.

The City of McMinnville has implemented most of the programs outlined above.

GOAL IV 1: TO ENCOURAGE THE CONTINUED GROWTH AND DIVERSIFICATION OF McMINNVILLE'S ECONOMY IN ORDER TO ENHANCE THE GENERAL WELL-BEING OF THE COMMUNITY AND PROVIDE EMPLOYMENT OPPORTUNITIES FOR ITS CITIZENS.

APPLICANT RESPONSE: The proposed development will provide short-term lodging and retail services for the downtown McMinnville community. These services will both meet an identified demand and provide employment to local residents. The current businesses on the site employ approximately 20 people; the proposed development is expected to employ approximately 60 people. These employment opportunities will include hospitality, service industry, and management positions

COMMERCIAL DEVELOPMENT

GOAL IV 2: TO ENCOURAGE THE CONTINUED GROWTH OF McMINNVILLE AS THE COMMERCIAL CENTER OF YAMHILL COUNTY IN ORDER TO PROVIDE EMPLOYMENT OPPORTUNITIES, GOODS. AND SERVICES FOR THE CITY AND COUNTY RESIDENTS.

APPLICANT RESPONSE: This Comprehensive Plan policy is supplemented by several documents including the 2013 Urban Renewal Area Plan (Area Plan), the 2013 Economic Opportunities Analysis (EOA), the 2019 MAC-Town 2032 Economic Development Strategic Plan⁷ (MAC-Town 2032), and the 2020 McMinnville Growth Management and Urbanization Plan (MGMUP). The site is within the McMinnville Urban Renewal Area and downtown McMinnville is the focus of MAC-Town 2032.

Infrastructure Improvements

The Area Plan includes reconstruction of the 3rd Street Streetscape, which is currently in the conceptual design phase. Depending on the timing of the development, the project may be able to participate in construction of the streetscape improvements.

Attachments: (Located at Gwendolyn Hotel (HL 6-22, HL 7-22, HL 8-22, and DDR 2-22) - 609, 611 and 619 NE Third Street <u>McMinnville Oregon</u> and on file with the Planning Department)

Attachment 1: Application and Attachments (Provided August 9, 2022) Supplemental Materials (Provided November 4, 2022) Supplemental Materials (Provided December 15, 2022, and December 19, 2022) Attachment 2: Department/Agency Comments

Attachment 3: Public Testimony

Economic Opportunities

The EOA identifies limited durations of tourism visitation as a factor affecting community economic development. The analysis found that visitors tend not to stay overnight, but rather are often day visitors, and do not appear to be making substantial expenditures while in the area. A key challenge for the future, as identified in this analysis, is to provide more and better value-added opportunities for visitors to spend more time and money while visiting the McMinnville area.

Hospitality and Tourism

As noted above, the application is consistent with the 2019 MAC-Town 2032 Economic Development Strategic Plan. Goal 6 of MAC-Town 2032 particularly encourages downtown McMinnville to "Be a leader in Hospitality and Place-Based Tourism" and identifies hotel stays and retail sales as performance measures. Action items within that goal identify additional high-quality hospitality offerings and additional conference space. Focus groups participating in MAC Town

GOAL IV 3: TO ENSURE COMMERCIAL DEVELOPMENT THAT MAXIMIZES EFFICIENCY OF LAND USE THROUGH UTILIZATION OF EXISTING COMMERCIALLY DESIGNATED LANDS, THROUGH APPROPRIATELY LOCATING FUTURE NEIGHBORHOOD-SERVING AND OTHER COMMERCIAL LANDS, AND DISCOURAGING STRIP DEVELOPMENT.

22.00 The maximum and most efficient use of existing commercially designated lands will be encouraged as will the revitalization and reuse of existing commercial properties.

APPLICANT RESPONSE: The proposed development is a commercial development on properties zoned C-3 and designated for commercial uses and development. The building meets the applicable development standards for the zone and site will intensify the uses on the site and maximize the efficiency of a key site within downtown McMinnville.

The site is located within the McMinnville Urban Renewal Area (Area). The City's Urban Renewal Plan notes that the programs and infrastructure improvements proposed within the Area will "maximize the efficient use of land by encouraging more intense uses on lands already developed or designated for urban development, will help keep the urban pattern compact, and will prevent sprawl and strip development."⁸ The Gwendolyn Hotel, along with its associated retail and restaurant spaces, will redevelop three, one- to two-story buildings, while enhancing the adjacent pedestrian environment. This aids in achieving Goal III of the Area which is to encourage a unique district identity through enhancing the physical appearance of the district and providing active use opportunities within the Area. The redevelopment of the site will intensify the use of a key site within the downtown McMinnville commercial area and enhance its status as the retail center of McMinnville.

In addition to urban renewal policies, Principle #5 of the Growth Management and Urbanization Plan calls for "Density. Adopt policies that allow the market to increase densities, and push it to do so in some instances." The plan notes that "activity centers" are the appropriate locations for these increases in density, and the Framework Plan identifies downtown McMinnville as one of four "activity centers," and the largest. Though this Framework Plan is not an adopted Comprehensive Plan map, it does illustrate the City's plans to meet its housing and employment needs during the planning horizon.

FINDING: SATISFIED. The proposed project maximizes the existing commercially designated lands by building a higher density commercial program on the site, which will also serve to revitalize the east side of Third Street that was identified as a redevelopment area in the adopted 2000 Downtown Improvement Plan.

25.00 Commercial uses will be located in areas where conflicts with adjacent land uses can be minimized and where city services commensurate with the scale of development are or can be made available prior to development.

FINDING: SATISFIED WITH CONDITIONS OF APPROVAL #6 and #7. Higher density commercial development in the city center utilizes existing infrastructure efficiencies. The following conditions of approval will need to be met to ensure that the existing infrastructure will support the development.

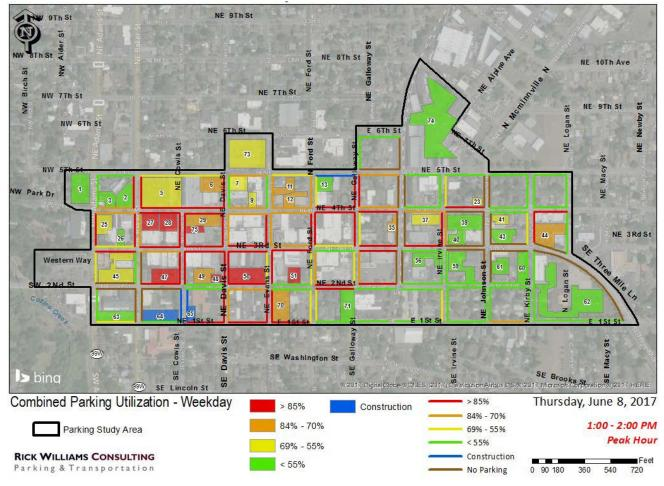
CONDITION OF APPROVAL #6: The applicant shall evaluate the existing sanitary sewer system onsite for defects that allow inflow and infiltration (I&I) of rain water into the sanitary sewer system. The city has an aggressive I&I program that specifically targets aging sewer laterals. Prior to the issuance of a building permit, the applicant shall revise the plans to show that the existing sewer laterals that serve the buildings, will be video inspected and any defects found in the lateral, will be repaired or replaced. Contact the City Engineering Department for further information and assistance.

CONDITION OF APPROVAL #7: Prior to submittal for building demo permit provide Engineering wit detailed demolition plans for review and approval.

26.00 The size of, scale of, and market for commercial uses shall guide their locations. Large-scale, regional shopping facilities, and heavy traffic-generating uses shall be located on arterials or in the central business district, and shall be located where sufficient land for internal traffic circulation systems is available (if warranted) and where adequate parking and service areas can be constructed.

FINDING: SATISFIED. The replacement plan project will be located in the Central Business District. The Transportation Impact Analysis provided as part of the application indicates that all intersections studied perform within mobility standards with the project as developed. No mitigation measures were identified.

Parking in the core downtown area is limited. However, a utilization study conducted in 2017 identified that parking on Ford Street between 3rd and 4th Streets was maximized at the peak hour of a weekday. Although the McMinnville Municipal Code does not require the provision of off-street parking for new developments on this site, the replacement project is providing 67 off-street parking stalls in an underground parking structure.



(City of McMinnville, Oregon, Downtown Strategic Parking Management Plan, March 27, 2018, page 17)

GOAL IV 4: TO PROMOTE THE DOWNTOWN AS A CULTURAL, ADMINISTRATIVE, SERVICE, AND RETAIL CENTER OF McMINNVILLE.

Downtown Development Policies:

36.00 The City of McMinnville shall encourage a land use pattern that:

- 1. Integrates residential, commercial, and governmental activities in and around the core of the city;
- 2. Provides expansion room for commercial establishments and allows dense residential development;
- 3. Provides efficient use of land for adequate parking areas;
- 4. Encourages vertical mixed commercial and residential uses; and,

Attachments: (Located at <u>Gwendolyn Hotel (HL 6-22, HL 7-22, HL 8-22, and DDR 2-22) - 609, 611 and 619 NE Third Street |</u> <u>McMinnville Oregon</u> and on file with the Planning Department)

5. Provides for a safe and convenient auto-pedestrian traffic circulation pattern. (Ord.4796, October 14, 2003)

FINDING: SATISFIED.

37.00 The City of McMinnville shall strongly support, through technical and financial assistance, the efforts of the McMinnville Downtown Steering Committee to implement those elements of Phase II of the "Downtown Improvement Plan" that are found proper, necessary, and feasible by the City. (Ord.4796, October 14, 2003)

FINDING: NOT APPLICABLE. Phase II of the Downtown Improvement Plan is a list of public improvement projects that are not associated with this application.

38.00 The City of McMinnville shall encourage the renovation and rehabilitation of buildings in the downtown area, especially those of historical significance or unique design.

FINDING: SATISFIED. The City provides grants and loans to encourage the renovation and rehabilitation of buildings in the downtown area.

44.00 The City of McMinnville shall encourage, but not require, private businesses downtown to provide offstreet parking and on-site traffic circulation for their employees and customers.

FINDING: SATISFIED. The replacement plan project is providing an off-street underground parking structure with 67 parking stalls.

GOAL VI 1: TO ENCOURAGE DEVELOPMENT OF A TRANSPORTATION SYSTEM THAT PROVIDES FOR THE COORDINATED MOVEMENT OF PEOPLE AND FREIGHT IN A SAFE AND EFFICIENT MANNER.

127.00 The City of McMinnville shall encourage the provision of off-street parking where possible, to better utilize existing and future roadways and rights-of-way as transportation routes.

FINDING: SATISFIED. The replacement plan project is providing an off-street underground parking structure with 67 parking stalls.

- 132.40.05 Conditions of Approval–In accordance with the City's TSP and capital improvements plan (CIP), and based on the level of impact generated by a proposed development, conditions of approval applicable to a development application should include:
 - 1. Improvement of on-site transportation facilities,
 - 2. Improvement of off-site transportation facilities (as conditions of development approval), including those that create safety concerns, or those that increase a facility's operations beyond the City's mobility standards; and
 - 3. Transportation Demand Management strategies. (Ord. 4922, February 23, 2010)

Attachments: (Located at <u>Gwendolyn Hotel (HL 6-22, HL 7-22, HL 8-22, and DDR 2-22) - 609, 611 and 619 NE Third Street |</u> <u>McMinnville Oregon</u> and on file with the Planning Department)

FINDING: SATISFIED. Due to the size of the replacement plan project, the City required the applicant to provide a Transportation Impact Analysis that identified no need for mitigating measures with the development of the project.

132.46.00 Low impact street design, construction, and maintenance methods should be used first to avoid, and second to minimize, negative impacts related to water quality, air quality, and noise in neighborhoods. (Ord. 4922, February 23, 2010)

FINDING: SATISFIED WITH CONDITION OF APPROVAL #8:

CONDITION OF APPROVAL #8: The Applicant shall demonstrate its design and construction methods will avoid, and then minimize negative impacts related to water and air quality given the onsite and off-site hazards caused by the known hazardous spills associated with the site.

142.00 The City of McMinnville shall insure that adequate storm water drainage is provided in urban developments through review and approval of storm drainage systems, and through requirements for connection to the municipal storm drainage system, or to natural drainage ways, where required.

FINDING: SATISFIED WITH CONDITION OF APPROVAL #9:

CONDITION OF APPROVAL #9: The Applicant shall demonstrate that storm water collection, detention, and drainage is constructed and maintained to restrict negative consequences and minimize adverse effects from the known underground pollution onsite and off-site areas caused by the owner of the site.

- 151.00 The City of McMinnville shall evaluate major land use decisions, including but not limited to urban growth boundary, comprehensive plan amendment, zone changes, and subdivisions using the criteria outlined below:
 - 1. Sufficient municipal water system supply, storage and distribution facilities, as determined by McMinnville Water and Light, are available or can be made available, to fulfill peak demands and insure fire flow requirements and to meet emergency situation needs.
 - 2. Sufficient municipal sewage system facilities, as determined by the City Public Works Department, are available, or can be made available, to collect, treat, and dispose of maximum flows of effluents.
 - 3. Sufficient water and sewer system personnel and resources, as determined by McMinnville Water and Light and the City, respectively, are available, or can be made available, for the maintenance and operation of the water and sewer systems.
 - 4. Federal, state, and local water and waste water quality standards can be adhered to.
 - 5. Applicable policies of McMinnville Water and Light and the City relating to water and sewer systems, respectively, are adhered to.

FINDING: SATISFIED WITH CONDITION OF APPROVAL #10:

Attachments: (Located at <u>Gwendolyn Hotel (HL 6-22, HL 7-22, HL 8-22, and DDR 2-22) - 609, 611 and 619 NE Third Street</u> <u>McMinnville Oregon</u> and on file with the Planning Department)

CONDITION OF APPROVAL #10: The Applicant shall demonstrate how it will comply with all federal, state and local water and wastewater quality standards, given the DEQ LUST case regarding a hazardous gasoline spill on the site and the deficiencies noted in the Record.

GOAL X 1: TO PROVIDE OPPORTUNITIES FOR CITIZEN INVOLVEMENT IN THE LAND USE DECISION MAKING PROCESS ESTABLISHED BY THE CITY OF McMINNVILLE.

- GOAL X 2: TO MAKE EVERY EFFORT TO ENGAGE AND INCLUDE A BROAD CROSS SECTION OF THE COMMUNITY BY MAINTAINING AN ACTIVE AND OPEN CITIZEN INVOLVEMENT PROGRAM THAT IS ACCESSIBLE TO ALL MEMBERS OF THE COMMUNITY AND ENGAGES THE COMMUNITY DURING DEVELOPMENT AND IMPLEMENTATION OF LAND USE POLICIES AND CODES.
- Policy 188.00 The City of McMinnville shall continue to provide opportunities for citizen involvement in all phases of the planning process. The opportunities will allow for review and comment by community residents and will be supplemented by the availability of information on planning requests and the provision of feedback mechanisms to evaluate decisions and keep citizens informed.

APPLICANT'S RESPONSE: None.

FINDING: SATISFIED. The process for a Certificate of Approval for Demolition provides an opportunity for citizen involvement throughout the process through the public notice and the public hearing process. Throughout the process, there are opportunities for the public to review and obtain copies of the application materials and the completed staff report prior to the advertised public meeting(s). All members of the public have access to provide testimony and ask questions during the public review and meeting process.

McMinnville Municipal Code

The following Sections of the McMinnville Municipal Code (MMC) provide criteria applicable to the request:

Chapter 17.03. General Provisions

17.03.020 Purpose. The purpose of this ordinance is to encourage appropriate and orderly physical development in the City through standards designed to protect residential, commercial, industrial, and civic areas from the intrusions of incompatible uses; to provide opportunities for establishments to concentrate for efficient operation in mutually beneficial relationship to each other and to shared services; to provide adequate open space, desired levels of population densities, workable relationships between land uses and the transportation system, and adequate community facilities; to provide assurance of opportunities for effective utilization of the land resource; and to promote in other ways public health, safety, convenience, and general welfare.

APPLICANT'S RESPONSE: None.

FINDING: SATISFIED. The purpose of the Zoning Ordinance is met by the proposal as described in the Conclusionary Findings contained in this Decision Document.

Attachments: (Located at <u>Gwendolyn Hotel (HL 6-22, HL 7-22, HL 8-22, and DDR 2-22) - 609, 611 and 619 NE Third Street</u> <u>McMinnville Oregon</u> and on file with the Planning Department)

Page 62

<u>17.65.010</u> Purpose. Districts, buildings, objects, structures, and sites in the City having special historical, architectural, or cultural significance should be preserved as a part of the City's heritage. To this end, regulatory controls and administrative procedures are necessary for the following reasons:

A. Stabilize and improve property values through restoration efforts;

APPLICANT RESPONSE: The applicant proposes to make a substantial investment in downtown McMinnville through the development of a new luxury lodging option. See Table 2 for current assessed value and market value of the buildings. Note that Assessed Value is lower than Real Market Value due to Measures 5 and 50, which limit the increase in assessed value to 3 percent per year. As a result, there is a difference of almost \$500,000 between the assessed value and the real market value of these buildings. See Table 2.

Site	2021 Assessed Value	2021 Real Market Value
609 NE 3 rd Street	\$515,480	\$664,643
611 NE 3 rd Street	\$742,760	\$1,010,601
611 NE 3 rd Street BPP	\$41,333	\$41,333
619 NE 3 rd Street	\$482,993	\$556,964
Total	\$1,782,566	\$2,273,541

Table 2 2021 Assessed and Market Value of Buildings

Source: Yamhill County Assessor

The assessed value "resets" at the time of redevelopment. The applicant estimates that the new development will have a real market value of approximately \$60,000,000, which would result in a significant increase in taxes paid to the City and funding for urban renewal area projects. In addition, the hotel would increase the lodging taxes collected by the City.

The proposed development will increase the value of the subject properties; it is reasonable to assume that nearby properties will also see an increase in value.

FINDING: NOT SATISFIED. This application is for a demolition permit and not a restoration project.

B. Promote the education of local citizens on the benefits associated with an active historic preservation program;

APPLICANT RESPONSE: The proposed development will attempt to incorporate significant components of the existing building at 611 NE 3rd Street. The applicant team intends to promote the history of the site and its importance to the development of McMinnville. The specific approach is to be determined and will be defined in coordination with community members and groups.

FINDING: SATISFIED WITH CONDITION OF APPROVAL #11. One of the challenges of restoring historic properties in downtown McMinnville is the differential between the market value of the land/property and the costs of rehabilitating a historic structure that has experienced minimal code upgrades over its lifetime with the community value of maintaining low lease rates to support local businesses. In many cases, the proforma is not yielding the necessary returns for a successful project.

Attachments: (Located at <u>Gwendolyn Hotel (HL 6-22, HL 7-22, HL 8-22, and DDR 2-22) - 609, 611 and 619 NE Third Street</u>] <u>McMinnville Oregon</u> and on file with the Planning Department)

CONDITION OF APPROVAL #11: Prior to the approval of a demolition permit, the applicant will commission a study on what needs to happen in McMinnville relative to market costs to achieve the community value of historic property rehabilitation/restoration with low lease rates to support local businesses.

C. Foster civic pride in the beauty and noble accomplishments of the past;

APPLICANT RESPONSE: The existing buildings are utilitarian and were originally developed as functional structures. The applicant intends to incorporate components of the original buildings into the new building as appropriate and as determined through coordination with community members and groups. Examples of information that could be incorporated into the new development include plaques or other historic markers with information about the builders of the structures.

FINDING: SATISFIED.

D. Protect and enhance the City's attractions for tourists and visitors; and

APPLICANT RESPONSE: As noted elsewhere in this narrative, The Gwendolyn is intended to advance the City's economic development goals by expanding the lodging options in downtown McMinnville. A signature restaurant is planned for the ground floor, which may be an additional draw for visitors who are not spending the night. The proposed building will establish a gateway effect at NE 3rd and Ford streets and complement the three-story buildings on each corner.

FINDING: SATISFIED WITH CONDITION OF APPROVAL #12.

CONDITION OF APPROVAL #12: The replacement plan project must not only meet the minimum standards of Section 17.59, Downtown Design Guidelines, McMinnville Municipal Code, but it must enhance the overall historic sense of place of downtown McMinnville by replicating the form and design of the building stock on Third Street.

E. Strengthen the economy of the City.

APPLICANT RESPONSE: The proposed development is intended to enhance the City's attractions for tourists and visitors by providing space for new specialty retail and commercial services, creating a destination for visitors to nearby wineries, and providing employment opportunities for up to 60 employees. The proposed hotel will provide a luxury boutique lodging option along with a meeting/conference room that will serve guests and community members.

FINDING: SATISFIED

<u>17.65.040</u> Certificate of Approval Process. A property owner shall obtain a Certificate of Approval from the Historic Landmarks Committee, subject to the procedures listed in Section 17.65.050 and Section 17.65.060 of this chapter, prior to any of the following activities:

A. The alteration, demolition, or moving of any historic landmark, or any resource that is listed on the

Attachments: (Located at <u>Gwendolyn Hotel (HL 6-22, HL 7-22, HL 8-22, and DDR 2-22) - 609, 611 and 619 NE Third Street |</u> <u>McMinnville Oregon</u> and on file with the Planning Department)

National Register for Historic Places;

- 1. Accessory structures and non-contributing resources within a National Register for Historic Places nomination are excluded from the Certificate of Approval process.
- B. New construction on historical sites on which no structure exists;
- C. The demolition or moving of any historic resource.

APPLICANT RESPONSE: The proposal includes the demolition of a historic landmark (611 NE 3rd Street) and two contributing buildings within the McMinnville Downtown Historic District, and replacement of all three structures with a new building. As such, the provisions of this section are applicable.

FINDING: SATISFIED. The proposal includes the demolition of a resource on the National Register of Historic Places that is considered a Primary Significant Contributing Resource. Per 17.65.040(A), section 17.65.050 of the McMinnville Municipal Code applies. The applicant has applied for a Certificate of Demolition.

17.65.050 Demolition, Moving, or New Construction. The property owner shall submit an application for a Certificate of Approval for the demolition or moving of a historic resource, or any resource that is listed on the National Register for Historic Places, or for new construction on historical sites on which no structure exists. Applications shall be submitted to the Planning Department for initial review for completeness as stated in Section 17.72.040 of the McMinnville Zoning Ordinance. The Historic Landmarks Committee shall meet within thirty (30) days of the date the application was deemed complete by the Planning Department to review the request. A failure to review within thirty (30) days shall be considered as an approval of the application.

APPLICANT'S RESPONSE: None.

FINDING: SATISFIED. The applicant filed an application and request to demolish 611 NE Third Street that is designated as a Significant resource on the Historic Resources Inventory. The application was reviewed by the Historic Landmarks Committee within 30 days of the application being deemed complete.

17.65.050 Demolition, Moving, or New Construction.

A. The Historic Landmarks Committee may approve, approve with conditions, or deny the application.

APPLICANT'S RESPONSE: None.

FINDING: SATISFIED. The Historic Landmarks Committee issued a decision that approved, approved with conditions or denied the application.

B. The Historic Landmarks Committee shall base its decision on the following criteria:

17.65.050(B)(1). The City's historic policies set forth in the comprehensive plan and the purpose of this ordinance;

APPLICANT'S RESPONSE: The purpose of this ordinance is addressed in the responses to subsection 17.65.010 (in the narrative). The relevant Comprehensive Plan policies are addressed in Section 5 of the narrative. The applicant has demonstrated that the proposed development meets this criterion.

FINDING: NOT SATISFIED. Most of the City's historic policies in the comprehensive plan focus on the establishment of the Historic Landmarks Committee, public awareness of historic preservation, and other activities for the City to pursue to increase documentation of historic resources. However, the goal most specifically related to historic preservation is as follows:

Goal III 2: To preserve and protect sites, structures, areas, and objects of historical, cultural, architectural, or archaeological significance to the City of McMinnville.

Per the analysis above, this application achieves some of the purpose statements but not all due to the fact that it is a demolition project and not a preservation/rehabilitation/restoration project.

The focus of the comprehensive plan goal and the purpose of the Historic Preservation chapter are to preserve structures that have special historical or architectural significance through restoration efforts. A demolition clearly does not meet that intent. The Historic Landmarks Committee, after reviewing the evidence and hearing the public testimony, decided that other criteria for the consideration of the demolition were satisfied and therefore the demolition was approved with conditions.

17.65.050(B)(2). The economic use of the historic resource and the reasonableness of the proposed action and their relationship to the historic resource preservation or renovation;

APPLICANT'S RESPONSE (Original Application): There are three potential approaches to using or repurposing the site:

- Do nothing: continue to operate the buildings as currently operated
- Renovation/Change of use: upgrade the buildings to accommodate a change of use to commercial or retail uses
- Redevelop: Replace the existing buildings with a new development.

Each approach is described in more detail below.

Do Nothing

The current amount of income from the tenants is unknown, but it is assumed that the owners' land costs are lower than the eventual purchase price, as they have owned the properties for many years.

If a buyer were to purchase the properties and retain the current tenants at the current rents, it is likely that the new owner would face challenges keeping up with the maintenance needs of these buildings. As noted in the structural report included as Appendix C, there are areas of damage that have not been repaired to date, presumably due to cost and availability of financial resources.

Attachments: (Located at <u>Gwendolyn Hotel (HL 6-22, HL 7-22, HL 8-22, and DDR 2-22) - 609, 611 and 619 NE Third Street</u>] <u>McMinnville Oregon</u> and on file with the Planning Department)

Renovation/Change of Use

The applicant has indicated that this cost to fully renovate the buildings would be approximately \$12,025,000 inclusive of land cost, soft costs, and hard costs. Tenant improvements would cost an additional \$35 per sq. ft, for a total project cost of \$12,806,200. The achievable rents would be \$25 per sq. ft., with approximately 22,320 sq. ft. of rentable area, or \$558,000 effective gross income per year. Operating expenses are assumed at 38 percent of gross income, along with mortgage loan interest. The net operating income (NOI) including debt service would be (\$111,861) a year, or a loss of \$111,861 each year.

In this scenario, it would take the project approximately 40 years to recoup the initial rehabilitation cost and start making a profit. This would be unable to receive funding from a bank or investor and therefore is highly unlikely, if not impossible.

Redevelopment

The applicant proposes redevelopment of the site with a mixed-use commercial building. This cost is estimated at approximately \$60,000,000 including land cost, soft costs, hard costs, finance fees, broker fees, pre-opening costs, marketing, etc. Lease rates are estimated at \$25 per sq. ft. triple-net/NNN, the same as in the renovation/change of use scenario, but most of the income would be generated by the hotel uses on upper floors

APPLICANT SUPPLEMENTAL RESPONSE (November 4, 20220: The applicant has provided the following additional information as described in Attachments 4-8:

- Phillip Higgins, a licensed commercial real estate broker, has provided a memo addressing existing net income, net income of a fully-leased building at market rate, and an evaluation of the existing rental/lease market. This memo includes high-level profit and loss information. See Attachment 4.
- 2022 Yamhill County Tax Assessor data including Assessed Value, Taxable Value, and Real Market Value and property taxes paid between 2018 and 2022 has been provided. See Attachment 5.
- An estimate of the cost of rehabilitation of the property from Hugh Construction, which is an
 entity separate from Hugh Development, provided the enclosed pro-forma showing the costs
 and likely returns from rehabilitation of the three structures. While no other contractors could
 provide an estimate without a more developed renovation plan set, the contractors Hugh
 consulted confirmed that Hugh Construction's estimate was reasonable. See Attachment 6.
- A report of available economic incentives for rehabilitation of the existing buildings is included as Attachment 7.
- A report by Johnson Economics comparing the economic value of the project vs. preservation of the buildings is enclosed as Attachment 8.

The following table, provided by Hugh Construction, further defines the findings included in Attachment 6:

Attachments: (Located at <u>Gwendolyn Hotel (HL 6-22, HL 7-22, HL 8-22, and DDR 2-22) - 609, 611 and 619 NE Third Street |</u> <u>McMinnville Oregon</u> and on file with the Planning Department)

	Current Results	ldeal Results (Gwendolyn Hotel)
Cash on Cash return	3%	23%
Unlevered IRR	-9.10%	13%
Levered IRR	0%	26.80%
Equity Multiple	0.82x	4.11x

APPLICANT'S RESPONSE (December 15, 2022): The Application proposes demolition of the three structures discussed above in order to allow it to construct the Gwendolyn Hotel. The economic value of the three buildings and their future use case are substantially limited. When compared to the potential economic value of the proposed hotel, the economic factors weight in favor of demolition for all three buildings.

While certainly not a model of linguistic clarity, 17.65.050(8)(2) appears to get at the comparative economic value when compared to the historic value of the buildings proposed for demolition. It appears to also evaluate the comparative economic value of the buildings if preserved or renovated.

The potential economic value of the Gwendolyn Hotel is addressed in Exhibit 5 (Economic Value of Structures in Downtown McMinnville, Oregon, Johnson Economics, November 2, 2022), and can be summarized as follows:

- Total project value: \$59,735,000
- Construction cost: \$36,500,000
- Annualized property tax project: \$576,197 (2026), \$590,602 (2027), \$605,367 (2028).

In comparison, a preservation use case (with similar occupancies and no renovation) are of very limited future value. Phillip Higgins, a licensed commercial real estate broker, has provided a memo addressing existing net income, net income of a fully-leased building at market rate, and an evaluation of the existing rental/lease market. This memorandum includes projected profit and loss information. Exhibit 7 (McMinnville Lease rates, 609, 611 and 619 NE Third, McMinnville, Phillip Higgins, November 2, 2022). Mr. Higgins findings are summarized below:

"Combined rents across all 3 properties are \$11,365 (assuming fully occupied) or \$136,380 annual gross. The owners did not report taxes, insurance, utility costs, but an easy assumption is that a buildings operating costs are 45-55% of the gross revenue. Using the lower ratio: \$243,280 -45% = \$75,009 Net operating income. At a 6% CAP rate this would result in a [current] Market Value of \$1,250,150."

Mr. Higgins notes that the lease rates result in a net operating income is roughly \$75,000 annually, before any loan service, tenant improvements, or major repairs:

"The Current Market Valuation excludes any debt service, excludes tenant improvements, excludes any cost to bring the buildings up to current occupancy standards/ code compliance,

Attachments: (Located at <u>Gwendolyn Hotel (HL 6-22, HL 7-22, HL 8-22, and DDR 2-22) - 609, 611 and 619 NE Third Street |</u> <u>McMinnville Oregon</u> and on file with the Planning Department)

with the addition of these line items the [net operating income] would shrink significantly below lender underwriting standards for OCR/ Debt Coverage Ratios for income to payments."

Based on this analysis, the buildings in their current form are of little or no net economic value to a new owner, given the need to service acquisition debt at their current value. Stated simply, the cost of debt and tenant improvements is likely so near the net operating income that a sound financial institution is unlikely to lend on such an acquisition with an as-is use case.

Even so, the July 29, 2022 HHPR Report (Exhibit 3) demonstrates that significant work must be done on these buildings in order for them to remain viable even for this use case. Necessary repairs would include the following:

- "The 2nd level of the 609 Building would require repair and remediation should that space be occupied.
- The 2nd level of the 611 Building would require repair and remediation should that space be occupied.
- As noted in the General Conditions section, each of the three buildings have structural conditions that we recommend be further analyzed for possible remedial actions should they remain.

o This includes the roof truss node that is out of plane in the 609 Building, the removed built up floor beam in the 611 Building, and the rotten truss bearing in the 619 Building.

• Additionally, all three buildings have sections of the roof framing that is deteriorated and requires repair."

While there are some grants and historic preservation tax credits that may be available, work to bring the buildings back into a sound condition is likely in the hundreds of thousands of dollars. The primary historic tax benefit, the "Special Assessment of Historic Property Program" is no longer available for the 609 and 611 Buildings. The most beneficial available federal program, the Federal Historic Tax Preservation Tax Incentive Program, provides a 20% income tax credit. With a current federal income tax rate of 21%, this would yield only about \$5,700 per year for all three buildings collectively, and this assumes that the gross income from these properties would otherwise be fully taxable. State grants for particular historic buildings generally yield a maximum \$20,000. Exhibit 8 (Memorandum Regarding Historic Preservation Incentives, Otak, October 31, 2022.) All of this assumes successful competition for such grants, which is certainly not a guarantee given the diminished historic character of these buildings. In summary, there is no reason to believe that historic grant programs and tax credits will be even close to sufficient to provide the repairs identified in the HHPR report.

Upgrading the buildings to a different use would almost certainly require seismic upgrades. To explore an alternative use case that would preserve but reuse the buildings for a hotel, the Applicant engaged its subsidiary Hugh Construction Company to prepare a financial pro-forma for re-use of the buildings as a hotel with ground-floor retail.³ This is enclosed as Exhibit 6 (Construction Cost Estimate and Financial

Attachment 1:Application and Attachments (Provided August 9, 2022)
Supplemental Materials (Provided November 4, 2022)
Supplemental Materials (Provided December 15, 2022, and December 19, 2022)Attachment 2:Department/Agency Comments

³ While no other contractors could provide an estimate without a more developed renovation plan set, the contractors Hugh consulted confirmed that Hugh Construction's estimate was reasonable.

Attachments: (Located at <u>Gwendolyn Hotel (HL 6-22, HL 7-22, HL 8-22, and DDR 2-22) - 609, 611 and 619 NE Third Street |</u> <u>McMinnville Oregon</u> and on file with the Planning Department)

Model for Re-Use of Historic Buildings, Hugh Construction, November 2022). The key findings are as follows:

- The base construction costs are anticipated to be \$11,430,000, with a total project cost of roughly \$20,000,000, excluding land acquisition.
- The total construction costs, along with soft costs and land acquisition costs are anticipated to be \$24,994,838.
- Due to the limited number of rooms, high cost of historic rehabilitation and retrofit, and debt service, the total net operating income from the project will be approximately \$813,419, with an annual cash flow of only \$516,922. Note that this is before debt service. Net cash flow from the property as a whole is negative, with cash investments in the negative throughout the period to fiscal year 2032, as demonstrated by the cash income statement on pg. 8 of Exhibit 6 (Construction Cost Estimate and Financial Model for Re-Use of Historic Buildings, Hugh Construction, November 2022).

Considering this alternative program, the Johnson Economic Study dated Nov. 2, 2022 analyzed the potential returns as follows:

"Renovation of the site for lodging uses would require a significant investment in restoration to bring the structure into conformance with current code. The estimated current costs to develop this program is just under \$20 million in current dollars (excluding acquisition), with an overall cost of roughly \$25 million. The projected net operating income at stabilization is estimated at \$580,500, representing a 2.3% return on cost."

"The estimated capitalization rate for this type of project is likely in the 6.5% to 7 .5% range. Assuming a 7 .0% cap rate, the estimated value of the project would only be \$8.3 million in this configuration, roughly a third of estimated costs.

While the assumptions may shift, renovation of the current structure for retail and hotel space is highly unfeasible."

"Renovation of the structure does not provide the owner with a "reasonable economic use". There would be no expectation that the property owner or a rational developer would pursue this project as a renovation."

The upshot of the above discussions is that there is no rational economic value to a rehabilitation and reuse case for the buildings.

CITY RESPONSE: The applicant has provided the requested information to determine if rehabilitation of the structure is financially feasible within the existing McMinnville market. Based on the structure's construction needs (not just to meet existing building codes but to structurally maintain the existing uses within the building), the amount of leasable space within the existing McMinnville market does not support the acquisition and rehabilitation of the property.

17.65.050(B)(3). The value and significance of the historic resource;

APPLICANT'S RESPONSE: An evaluation of the significance of the buildings is provided in Section 3 of this narrative. This section provides additional information.

The McMinnville Downtown Historic District was evaluated in 1983/1984 and was listed on the National Register of Historic Places in 1987. The Historic District nomination included a description of each property including its date of construction, initial use, changes (alterations) over time, and mention of multiple owners up to the time of nomination. Each building was deemed to be distinctive, significant, contributing, or noncontributing to the historic significance of the District. The individual building descriptions describe the significance of the historic resource and the role of each building in the larger context of specific timeframes.

As described in the McMinnville HRI and the Historic District nomination, the greatest period of downtown development occurred from approximately 1884-1905. The buildings from this period are still easy to identify to this day. Their size, style (often Italianate), quality of materials, and intricate detailing set them apart from buildings that came later. The second period of downtown development occurred between 1904-1928. Many buildings constructed during this time were functional, pragmatic buildings that were intended to serve the automobile. Many of the buildings in the eastern part of downtown, including the three buildings proposed for demolition, were initially constructed as automobile garages or service shops.

The proposal requests demolition of 3 buildings within the McMinnville Downtown Historic District. The building at 611 NE 3rd Street is listed as a Primary Significant Contributing resource on the City's HRI, and is defined by that designation as a Historic Landmark. The applicant is requesting the demolition of these 3 buildings for a replacement building that will implement and advance the future vision for Downtown McMinnville.

Building Descriptions

611 NE Third Street

The building at 611 NE 3rd Street (619 East Third Street at the time of the HRI) is located on Lot 6 of Block 7 of Rowland's Addition and appears to be misaddressed as the description of the building is of 619 NE 3rd Street. It is identified by its Special Assessment Program number, B872(a Secondary Contributing Resource), in the City's HRI. The HRI notes that the building was constructed between 1912 and 1928, and the Historic District nomination notes that moderate alterations occurred in 1976. The building was originally an automotive garage, and it is currently occupied by the News-Register offices. Per the HRI:

"This is a square brick two story structure situated middle block between Ford and Galloway facing south on Third Street. The façade is five bayed, the second story windows being one over one double hung sash, paired, each pair articulated by rows of stretchers. A prominent bracketed and modillioned cornice line stretches the length of the façade above these windows. A parapet wall with a central gable rises three feet above the cornice line. The façade is faced with common bond buff brick above the first floor. Extensively altered, the first story of the façade is faced with scored stucco and

Attachments: (Located at <u>Gwendolyn Hotel (HL 6-22, HL 7-22, HL 8-22, and DDR 2-22) - 609, 611 and 619 NE Third Street |</u> <u>McMinnville Oregon</u> and on file with the Planning Department)

Attachment 1:
 Application and Attachments (Provided August 9, 2022)

 Supplemental Materials (Provided November 4, 2022)

 Supplemental Materials (Provided December 15, 2022, and December 19, 2022)

 Attachment 2:
 Department/Agency Comments

 Attachment 3:
 Public Testimony

has been cutaway to expose two pillars. A stairwell opens onto the street at the extreme east end. The building has been joined to another at its rear which faces Fourth Street on the north. In 1928, the building housed a garage."

FINDING: SATISFIED. THE HISTORIC SIGNIFICANCE OF THE PROPERTY IS QUESTIONABLE DUE TO THE AMOUNT OF MODIFICATIONS THAT HAVE OCCURRED. The City concurs that the attributed historic significance identified in the McMinnville Downtown Historic District National Register of Historic Places nomination for 611 NE Third Street as a Primary Significant Contributing resource in the district is misrepresented due to the amount of modifications that have occurred on the property.

17.65.050(B)(4). The physical condition of the historic resource;

APPLICANT'S RESPONSE (Original Application): As described in the structural evaluation included as Appendix C, existing buildings are in adequate physical condition for their existing uses as offices. However, a change of occupancy of these buildings from office to commercial and/or lodging uses would likely require costly seismic updates to each of these buildings.

APPLICANT'S RESPONSE (December 15, 2022): HHPR 's Existing Building Summary identified a number of structural issues with these buildings, which are explained in detail below. Its general conclusions are that the buildings need significant work soon: "If we were in a position to advise the building owner, we would recommend that these items be addressed in the very near future." Exhibit 2 (Existing Building Structural Summary, HHPR, November 6, 2022). This is just to get the building back to something resembling their original design structural capacity. All have significant structural issues. For example, the 609 Building has a major truss that must be replaced. The 611 Building has load-bearing laminated beams that have been cut. Most of the roof trusses in the 619 Building are rotten where they intersect the party wall along the 611 Building. All of these conditions must be addressed.

The buildings are also all constructed of unreinforced masonry. Exhibit 2 (Existing Building Structural Summary, HHPR, November 6, 2022) provides a detailed literature review explaining why seismic reinforcement of these buildings is advisable, and concludes as follows:

"Like other similar URM buildings, the three buildings under review in this repo1t would have the potential for similar failure points. Generally, these failure points could be attributed to the lack of ductility associated with URM construction and the lack of positive connections between the floor and roof framing and the walls of the structure. The anticipated failure points could be:

- · In plane shear failure of the URM walls
- Out of plane bending failure of the URM walls
- · URM walls pulling away from the roof or floor framing resulting in roof or floor collapse

Given their higher risk profile, URM buildings represent a unique and complicated challenge to the structural engineering community, to the building owners and to the community at large."

Attachments: (Located at <u>Gwendolyn Hotel (HL 6-22, HL 7-22, HL 8-22, and DDR 2-22) - 609, 611 and 619 NE Third Street |</u> <u>McMinnville Oregon</u> and on file with the Planning Department)

It is important to recognize that any significant changes to these buildings (such as significant tenant improvement) would likely trigger seismic retrofit to some degree. This is a likely scenario, for example, if the upper floors of the 609 and 611 Buildings are put back into use and qualify as an "alteration." Also, changes in occupancy and structural alterations (such as those required to address the buildings' identified structural problems) would likely trigger additional upgrades under the Existing Building Structural Code, as adopted by the State Building Codes division.

The costs of such upgrades are likely infeasible for these buildings in their current occupancy; as explained by the Western States Seismic Policy Council, "upgrading existing buildings to resist earthquake forces is more expensive than meeting code requirements for new construction." https://www.wsspc.org/public-policv/legislation/oregon//. This is also demonstrated by the memorandum provided by Mr. Higgins (Exhibit 7, McMinnville Lease rates, 609, 611 and 619 NE Third, McMinnville, Phillip Higgins, November 2, 2022), which demonstrates that such improvements are not financially feasible.

The physical condition of certain building elements-particularly those from the historic period of significance-is provided in the HRA. Exhibit 1 (Historic Resources Assessment, Architectural Resource Group, November 2022). However, the HRA does not characterize the general condition of the buildings as a whole. The physical condition of the building is explained below:

<u>611 E 3rd Street:</u> Exhibit 1 (Historic Resources Assessment, Architectural Resource Group, November 2022) described the second floor elevation as being in good condition, but the building appears to be in marginal condition overall. Its upper parapet and roof system arc intact. However, the HRA identifies a number of issues:

- o "No original portions of the original ground floor storefront were visible at the interior side of the storefront.
- o Significant areas of damaged ceiling finishes and areas of water infiltration are visible at the north end of the second floor, but it is unknown if water infiltration is active or if it pre-dates the roofing replacement.
- o The roof surface drains to a drain at the rear, NW comer of the building, with an overflow scupper to an external leader emptying to the lower roof of 609 NE 3rd Street below. The roof drain is completely clogged, and it is therefore likely that during rain events water pools at this area of roofing, possibly infiltrating to the interior before reaching the overflow scupper.
- o The second-floor interior is vacant and has been unused for a significant period of time. Little of the original finishes remains. Finishes at the northern portion of the second floor are in poor condition. Outlines of removed partitions are visible in the remaining finish floor. Round pipe columns supported on added wood beams appear to have been added throughout to shore up the wood joists above and to distribute the load to joists below. The underside of the roof deck was not visible. Windows at the north elevation have been removed, and the openings enclosed with plywood with visible daylight at the perimeter, allowing air and water infiltration."

The HHPR Existing Building Summary (Exhibit 2, Existing Building Structural Summary, HHPR, November 6, 2022) identifies the following structural deficiency in the building:

Attachments: (Located at <u>Gwendolyn Hotel (HL 6-22, HL 7-22, HL 8-22, and DDR 2-22) - 609, 611 and 619 NE Third Street |</u> <u>McMinnville Oregon</u> and on file with the Planning Department)

"Built up beams spanning in the north south direction supported by round pipe columns bearing on built up laminate beams to spread the load across the floor below. In some cases, the built-up laminated beams across the floor have been cut and removed. This condition compromises the structure's ability to spread the concentrated roof load across the floor below."

HHPR's initial structural review of the building, dated July 29, 2022 (Exhibit 3), identified the following issues:

- o "In some cases, the built-up laminated beams across the floor have been cut and removed. This condition compromises the structure's ability to spread the concentrated roof load across the floor below.
- o The built-up beams across the floor do not appear to align with the beam lines in the floor below, which would complicate any future work.
- o The north elevation has a series of old window openings along the 2nd level that have been filled in, however the condition of the wall and infill is poor with a significant amount of water entering the building and debris from bird nests."

The July 29, 2022 HHPR report describes the general condition of the buildings as follows:

- o "Each of the three buildings has portions of brick wall that are in poor condition that would require significant work to remediate including new mortar and the replacement of bricks.
- Each of the three buildings has portions of the roof structure that are rotting and are in poor condition. While it may be that the roofing has been repaired, it does not appear that in certain areas the supporting structure has been repaired. These areas also coincide with areas of the brick wall that are in poor condition
- o The most southern roof truss in the 609 Building has a top chord node that is out of plane by over 6 inches. This represents a significant structural concern and should be evaluated further with possible remedial actions should the building remain. The remedial action includes installing a new girder and columns to support the truss thereby removing mezzanine and roof loading from the truss
- o The removed floor beams distributing roof load in the 611 Building represent a significant structural concern and should be evaluated further with possible remedial actions should the building remain.
- o The rotting bearing points of the roof trusses in the 619 Building represent a significant structural concern and should be evaluated further with possible remedial actions should the building remain."

Based on the information provided in Exhibits 1 (Historic Resources Assessment, Architectural Resource Group, November 2022), 2 (Existing Building Structural Summary, HHPR, November 6,

Attachments: (Located at <u>Gwendolyn Hotel (HL 6-22, HL 7-22, HL 8-22, and DDR 2-22) - 609, 611 and 619 NE Third Street |</u> <u>McMinnville Oregon</u> and on file with the Planning Department)

2022), and 3 (Documentation of Existing Building Structures, HHPR, July 29, 2022), the general condition of the buildings is best characterized as poor or marginal at best, depending on the proposed use case. While the buildings are not "dangerous" (which condition would require removal of the existing tenants), it is clear that significant work must be undertaken to ensure these buildings' future preservation, even if they are not seismically upgraded. Bear in mind that this is the requirement for continued use of the buildings for ground-floor retail or limited-occupancy offices; any more intensive uses will require substantially more structural upgrades. It is also important to note that, under both state and local criteria, the buildings need not be considered "dangerous" in order for their condition to be a major factor in allowing their demolition.

CITY RESPONSE: The applicant argues that the combination of structural issues associated with a lack of building maintenance and investment and the structural costs of reinforcing unreinforced masonry buildings is a significant cost burden for a one or two-story building to overcome. And the city concurs. However, unreinforced masonry buildings are rehabilitated all of the time and lack of maintenance should not be justification for demolition of a historic resource.

FINDING: The physical condition of the building is not a stand-alone reason to allow demolition of the property but however it is part of a collective consideration.

17.65.050(B)(5). Whether the historic resource constitutes a hazard to the safety of the public or its occupants;

APPLICANT'S RESPONSE: Each of the buildings is currently occupied and is assumed to not constitute a hazard to the safety of the public or its occupants.

FINDING: The historic resource is not a hazard to the safety of the public.

17.65.050(B)(6). Whether the historic resource is a deterrent to an improvement program of substantial benefit to the City which overrides the public interest in its preservation;

APPLICANT'S RESPONSE (Original Application): The current structures are 1- and 2-stories in height and are occupied by office uses. The Gwendolyn Hotel development addresses many of the City's identified economic development needs. The applicant proposes a development program that includes numerous benefits to the City:

- 90-95 luxury hotel rooms designed to accommodate visitors to nearby wineries and tasting rooms
- A ground-floor restaurant
- Ground-floor commercial/retail spaces
- 67 vehicular parking spaces
- A ground-floor meeting room for use by guests and local groups
- A reservable rooftop bar and patio
- A luxury soaking pool on the level 6 roof terrace

On March 12, 2019, the Common Council of the City of McMinnville voted unanimously to adopt the MAC-Town 2032 Economic Development Strategic Plan. The plan established eight important goals.

- Attachment 1:
 Application and Attachments (Provided August 9, 2022)

 Supplemental Materials (Provided November 4, 2022)

 Supplemental Materials (Provided December 15, 2022, and December 19, 2022)

 Attachment 2:
 Department/Agency Comments

 Attachment 2:
 Public Testimony
- Attachment 3: Public Testimony

Goal 6 is "Be a leader in hospitality and place-based tourism," and includes a number of goals which are addressed below.

Goal 6.1: Make Downtown the best it can be.

 Evaluate current zoning, historical districts and designations, and existing land use patterns, including underutilized parcels, to ensure that key downtown parcels offer the highest and best use for their location.

As noted in Section 5 below, the MAC-Town 2032 plan further implements the Comprehensive Plan policies related to the economy. Following adoption of this plan, City staff presented zoning amendments to remove minimum parking requirements from downtown properties to allow new development to maximize the use of downtown parcels. Though not explicitly stated in the plan, allowing redevelopment of the subject site would also allow a key downtown parcel to offer the highest and best use for its location. The permitted height is 80 ft. and a broad range of commercial and residential uses are allowed, which indicates that the subject site was anticipated to be used more intensively in the future.

Goal 6.2: Become the preferred destination for wine related tourism.

 Connect hoteliers and other hospitality professionals in Oregon and elsewhere to local opportunities for high quality additions to McMinnville's current hospitality offerings.

The applicant intends to develop a luxury hotel on this site, which expands McMinnville's current hospitality offerings and addresses this goal.

Goal 6.4: Market and promote McMinnville.

• Work with visit McMinnville and local hoteliers to identify gaps in available conference space and to establish a plan to expand McMinnville's offerings for small and large conferences.

Though the hotel is not intended to be a conference hotel, it will provide a meeting room on the ground floor for hotel guests and members of the community. This addresses a gap in the existing offerings in downtown McMinnville.

In addition to moving the MAC-Town 2032 goals forward, the proposed development will significantly expand the assessed value of the site, which will result in additional tax income for the community and additional funding for the urban renewal area.

The hotel and supportive commercial spaces are anticipated to employ 60 community members, and visitors to the hotel will eat in nearby restaurants and shop in nearby stores. Wine enthusiasts are expected to use the Gwendolyn Hotel as a home base for weekend wine tasting trips in the surrounding areas and for visiting local tasting rooms. Though not required, the proposed development includes below-grade vehicular parking spaces for use by hotel guests.

The corner of NE 3rd and Ford streets is a key corner of downtown McMinnville. The Gwendolyn will provide additional downtown lodging opportunities for people seeking an urban wine country experience.

APPLICANT SUPPLEMENTAL RESPONSE (November 4, 2022): As noted in the land use application narrative dated August 6, 2022, the MAC-Town 2032 Economic Development Strategic Plan includes several relevant goals. The application to these goals focused on the potential of the proposed new Gwendolyn Hotel to implement the MAC-Town 2032 Plan.

Attachments: (Located at <u>Gwendolyn Hotel (HL 6-22, HL 7-22, HL 8-22, and DDR 2-22) - 609, 611 and 619 NE Third Street |</u> <u>McMinnville Oregon</u> and on file with the Planning Department)

Per staff's request, these addition responses focus on how the existing buildings could, or could not, implement the Plan.

Goal 6 : Be a leader in hospitality and place-based tourism

Goal 6.1: Make downtown the best it can be.

Evaluate current zoning, historical districts and designations, and existing land use patterns, including underutilized parcels, to ensure that key downtown parcels offer the highest and best use for their location.

[...]

Following the adoption of the MAC-Town 2032 plan, the City revised its off-street parking and site landscaping requirements to exempt large portions of downtown, allowing more efficient use of the limited area in the downtown core.

Staff does not dispute that the current 1- and 2-story buildings do not represent the highest and best use of the site. The C-3 zone is applied to downtown McMinnville and other commercial areas, and includes a height allowance of 80 ft. The zero setback requirements, off-street parking exemptions, and landscaping exemptions encourage buildings that occupy the entire site. The proposed development will intensify the use of the corner of NE Third and Ford streets and will offer the highest and best use for the site under current zoning regulations.

Goal 6.2: Become the preferred destination for wine-related tourism.

[...]

Connect hoteliers and other hospitality professionals in Oregon and elsewhere to local opportunities for high-quality additions to McMinnville's current hospitality offerings.

"Hospitality" generally includes housing and entertaining visitors, including lodging, food and drink, and activities. Likewise, "local opportunities" typically refer to available properties with willing sellers.

The proposed development includes hotel, restaurant, and retail uses, as well as a rooftop deck and lap pool. The rooftop space will be available for rent for special events and gatherings, filling an identified need in downtown McMinnville.

The existing buildings are available for sale by willing sellers. They do not currently include hospitality uses and cannot be upgraded to accommodate them without triggering substantial seismic and building code upgrades.

As noted in Attachment 6, upgrading the buildings to add 13 hotel guestrooms would cost almost \$25 million, which is not financially feasible. The building could be converted to a wine tasting or food service use, which would trigger the same seismic and building code upgrades noted above and would provide even less income.

Attachments: (Located at <u>Gwendolyn Hotel (HL 6-22, HL 7-22, HL 8-22, and DDR 2-22) - 609, 611 and 619 NE Third Street |</u> <u>McMinnville Oregon</u> and on file with the Planning Department)

Goal 6.4: Market and promote McMinnville.

[...]

Work with Visit McMinnville and local hoteliers to identify gaps in available conference space and to establish a plan to expand McMinnville's offerings for small and large conferences.

The current buildings include small meeting areas to serve the tenants. They do not include conference space or lodging for conference attendees. In order to accommodate conference space, the existing uses would need to be removed or downsized.

APPLICANT SUPPLEMENTAL RESPONSE (December 15, 2022): The HLC can find that this factor favors demolition for the following reasons.

As explained in detail in response to OAR 660-023-0200(8)(a), the buildings are listed as contributing to the district primarily due to their dates of construction. All appear to have been constructed (or at least re-constructed) for use as automobile garages and a car dealership and, in the case of the 609 Building, a gas station. The buildings were designed and adapted to this purpose. The buildings have each lost at least half of their historic facades (indeed, the 609 Building has lost its entire original facade), and the upper floors of the 609 and 6II Buildings are unoccupied and have few remaining interior historic finishes. Remaining historic features generally include some window casings on the 609 Building, the parapets on the 611 and 619 Buildings, and some interior features. Otherwise, their remaining characteristics are simply their masses and structural elements. For this reason, their historic value is low after having been substantially compromised prior to establishment of the Downtown Historic District.

There is no evidence that any of these buildings are connected with important historical events. While the 609 Building was built by McMinnville resident Frank W. Fenton, Mr. Fenton was a developer and built several buildings, and there is no evidence that he made personal use of the building for long, if at all. And, this building does not resemble at all its original exterior during the period in which Mr. Fenton might have made use of it. There is also no evidence that these buildings served as community gathering spaces during their periods of historic significance.

Based on the above, the public interest in preservation of these buildings is confined to the fact that they are listed as contributing structures within the Historic District. There are no other factors that reasonably weigh in favor of preservation. On the other hand, they are not remarkable in relation to the other contributing buildings within the Historic District and they retain very little of their respective historically-relevant features, most of which have been covered with stucco or removed. For all of the above reasons, the HLC can find that the public interest in their preservation is low.

• The buildings will require substantial structural repairs to continue to be used for the limited retail and office uses they have been used for since the establishment of the Historic District. Seismic retrofit of the buildings is unaffordable if their current

Attachments: (Located at <u>Gwendolyn Hotel (HL 6-22, HL 7-22, HL 8-22, and DDR 2-22) - 609, 611 and 619 NE Third Street |</u> <u>McMinnville Oregon</u> and on file with the Planning Department)

configuration is maintained, and there is no positive return on investment if they were to be rehabilitated for use as a hotel.

As explained in the HRA, the primary historical value of these buildings is their location, massing, and roof configuration. Assuming that the buildings' massing must be retained for that reason, no owner will be able to meaningfully intensify their uses. This is a further headwind against any substantial repair or seismic upgrade. Therefore, the economic value of the buildings to the City is represented by their current uses, with a Current Market Value of \$1,250,150 for all three buildings, collectively. Exhibit 7 (McMinnville Lease rates, 609, 611 and 619 NE Third, McMinnville, Phillip Higgins, November 2, 2022). This is less than the combined assessed value of the buildings, noted below. Even excluding debt service obligations and tenant improvements, the collective market value of the buildings is only \$2,230,066. On the other hand, the projected market value of the Gwendolyn after construction and occupancy in FY 2025 is roughly \$64M after an investment of approximately \$61 M. Exhibit 10 (The Gwendolyn Financial Pro-Forma, December 15, 2022).

The combined assessed value of all three buildings in 2022 is \$1,793,470; at a combined rate of 16.4925 these collectively generate roughly \$29,500 in annual property tax revenue, with roughly \$10,670 of that amount going to the City of McMinnville. Exhibit 9 (2022 Tax Statements). Assuming a standard rate (non-historic) of 16.5854, property taxes after completion and occupancy of the Gwendolyn in 2025 would be \$327,917. Exhibit 10 (The Gwendolyn Financial Pro-Forma, December 15, 2022).

Construction of the Gwendolyn will be a significant draw to McMinnville's downtown, increasing traffic to businesses within the Historic District. Given that this will increase the value of the other buildings in the Historic District, construction of the hotel is likely not only a benefit to the City from a financial perspective, but also a long-term benefit to the district itself. According to the Nov. 2, 2022 Johnson Economics Report, "[t]he proposed new hotel would provide significant economic value on the site, supporting the ongoing positive investment patterns in downtown McMinnville. Keeping the existing structures would effectively preclude new investment on the site, and result in underutilization of the parcels while yielding no economic return.'

• For the above reasons, the HLC can find that the proposed Gwendolyn Hotel is an "an improvement program of substantial benefit to the City." Preservation of these buildings presents a substantial barrier to this program because these buildings must be removed to allow for construction of the Gwendolyn, because they have little to no economic viability for adaptive re-use, and because their value under their current use case is miniscule compared to the proposed development. It is also worth considering that the value of the buildings is likely to decline even in their current or similar tenancies unless structural repairs are made; as explained above, such repairs are likely not financially rational without a more intensive use case for the buildings, which itself may trigger seismic upgrades.

FINDING: The preservation of the buildings would be a deterrent to advancing several goals of the MAC Town 2032 Economic Development Strategic Plan.

Attachments: (Located at <u>Gwendolyn Hotel (HL 6-22, HL 7-22, HL 8-22, and DDR 2-22) - 609, 611 and 619 NE Third Street |</u> <u>McMinnville Oregon</u> and on file with the Planning Department)

Attachment 1:
 Application and Attachments (Provided August 9, 2022)

 Supplemental Materials (Provided November 4, 2022)

 Supplemental Materials (Provided December 15, 2022, and December 19, 2022)

 Attachment 2:
 Department/Agency Comments

 Attachment 3:
 Public Testimony

17.65.050(B)(7). Whether retention of the historic resource would cause financial hardship to the owner not outweighed by the public interest in the resource's preservation; and

APPLICANT'S RESPONSE (Original Application): As noted in the response to 17.65.050.B.2 above, the cost to retain and renovate the existing buildings to current building code, including seismic upgrades, is significant and unlikely to be undertaken by any purchaser of the property. Retention of the buildings as-is will be unsustainable given the asking sale price, and the cost of renovation of the properties for new or different uses will take 40 years to recoup.

APPLICANT'S RESPONSE (December 15 Application): The public interest in the resource's preservation is not clearly articulated in any adopted document. However, the HLC can find that the public interest in preservation of these buildings is related to their ability to reflect their historical period of significance. As explained above, these buildings do so to only a limited degree because their facades have been largely replaced. Therefore, the public interest in their preservation should be viewed as reduced as compared to buildings that have not been substantially altered, and such interest is largely a factor of their year of construction.

The public interest in their preservation must necessarily include their ability to serve an economic function to McMinnville's historic Downtown. As explained above, the current economic viability of these buildings and their future prospects are poor. Adaptive re-use is not a realistic option because of the significant structural upgrades that would be required, and re-use of the buildings for the hotel use proposed by the Applicant is not economically feasible.

In view of both of these factors, the public's interest in these buildings' preservation seems limited at best, and low when compared to buildings in the District which have better future economic use prospects or better reflect their original appearance, or both.

The question posed by this criterion was directly evaluated in the Johnson Economics Report (Exhibit 5). This report concludes as follows:

"Keeping the buildings in their current use would negate the requirement to upgrade the structures but would also limit the amount of investment that could be made within triggering the requirement. The buildings have structural deficiencies and obvious deterioration that would need to be addressed prior to re-tenanting in any of the buildings.

Building the hotel above the existing structures would require a complete seismic upgrade of the structures, and new columns to support the hotel would need to penetrate the structures. The cost of this type of structure would be substantially higher than new construction and the resulting development would be significantly less efficient.

As a result of these myriad factors, the retention of the existing structures would cause substantial financial hardship to the owners. Based on our previous experience, the likely cost of the necessary improvements and upgrades would render the cost of space to likely be hundreds of dollars more per square foot than new construction. If the redevelopment was not done and the buildings were kept in their current use without significant upgrades, they would pose a life safety hazard and may not be insurable. The structures are depreciated to a point in which Investments in the structures would be unlikely over time as they would not yield an

economic return. As a result the properties would be likely to face an extended period of declining condition and underutilization for the foreseeable future."

This conclusion is consistent with the other information discussed above, which generally demonstrates that the buildings are not likely to generate a meaningful return for Hugh Development with a current or similar tenant mix. This is reflected by the fact that the actual market value when accounting for debt service is actually less than the assessed value of the property. See Exhibits 7 (McMinnville Lease rates, 609, 611 and 619 NE Third, McMinnville, Phillip Higgins, November 2, 2022) and 9 (2022 Tax Statements).

For the above reasons, the HLC can find that retention of the buildings in their current configurations would not just be a financial hardship to the owner, but will likely result in the eventual degradation of the buildings to the point where demolition for safety reasons becomes increasingly likely. These practical headwinds against continued use of the buildings in their current configurations far outweigh the buildings' relative contribution to the objectives of the Historic District, as discussed above, and therefore outweighs the public's interest in preservation.

FINDING. SATISFIED WITH CONDITION OF APPROVAL #13: Based on the data provided, the City concurs with the applicant, unless another solution can be provided.

CONDITION OF APPROVAL #13: The demolition of the historic resource will be delayed for one hundred twenty (120) days in the interest of exploring reasonable alternatives that include preservation of the buildings and a fair market sale for the property owner. The property will be posted with the pending demolition during the delay period to seek community engagement about reasonable alternatives.

17.65.050(B)(8). Whether retention of the historic resource would be in the best interests of a majority of the citizens of the City, as determined by the Historic Landmarks Committee, and, if not, whether the historic resource may be preserved by an alternative means such as through photography, item removal, written description, measured drawings, sound retention or other means of limited or special preservation.

APPLICANT'S RESPONSE (Original Application): Given the economic and physical benefits of the proposed development, as described elsewhere in this narrative, the HLC can find that the retention of the existing buildings is not in the best interests of a majority of community residents and that redevelopment of the site advances the goals of the community related to the economy, tourism, and energy efficiency. On balance, the proposed development meets or exceeds all relevant policies and regulations.

The architectural and structural team have examined the three buildings extensively, and have listed their deficiencies. See the structural report included as Appendix C. All the alternative means of preservation listed here are possible and acceptable, if directed by the HLC.

As noted previously in this narrative, retaining the buildings in their current state is likely to result in continuing decline in their condition, and renovation of the buildings is cost-prohibitive and will result in a substantial loss for the development team. As noted in the structural report, relocating one or more of these buildings, which technically possible, is extremely complicated and costly and has a high potential for failure due to their construction of unreinforced brick.

Attachments: (Located at <u>Gwendolyn Hotel (HL 6-22, HL 7-22, HL 8-22, and DDR 2-22) - 609, 611 and 619 NE Third Street</u> <u>McMinnville Oregon</u> and on file with the Planning Department)

APPLICANT'S RESPONSE (December 15, 2022 Application). For the above reasons, the HLC can find that the retention of these three buildings would not be in the best interests of the citizens of the City. These reasons can be summarized as follows:

- The buildings do not reflect their appearance or use during their respective periods of significance.
- The building have few remaining residual historic features charactering the Historic District, aside from their masses, structural frames, and roof lines.
- The buildings have limited value under current uses.
- Current or similar uses are probably unable to generate sufficient value to repair the buildings.
- Adaptive re-use would require seismic upgrades and the buildings cannot be economically used for hospitality.

On the other hand, the economic opportunity for the Historic District presented by the proposed Gwendolyn Hotel far outweighs the limited benefits of building preservation, as discussed above.

Historic features identified by the HRA, such as belt courses and cornices, are emulated by the proposed architectural design of the Gwendolyn. Any moveable historic features of these buildings, such as windows, can be incorporated into the proposed building. The remaining characteristics of the buildings-their massing and roof line-can be easily documented with photographs.

For these reasons, the HLC can find that on balance, retention of these buildings would not be in the best interest of the City's citizens when weighed against the benefits of the proposed Gwendolyn Hotel.

FINDING. SATISFIED WITH CONDITIONS OF APPROVAL #14 and #15: The City concurs with the applicant's findings.

CONDITION OF APPROVAL #14: Prior to demolition the applicant will allow the Yamhill County Historical Society to photo document the building and scavenge any historical artifact associated with the building for preservation as part of their collection.

CONDITION OF APPROVAL #15: Prior to demolition the applicant will provide the City with an archaeological plan describing how the applicant will undertake demolition and excavation with a sensitivity to the potentiality of archaeological resources and if any archaeological resources are discovered how they will be documented and preserved. (Comprehensive Plan Goal III 2 – Historic Preservation)

17.65.070 Public Notice.

- A. After the adoption of the initial inventory, all new additions, deletions, or changes to the inventory shall comply with subsection (c) of this section.
- B. Any Historic Landmark Committee review of a Certificate of Approval application for a historic resource or landmark shall comply with subsection (c) of this section.

Attachments: (Located at <u>Gwendolyn Hotel (HL 6-22, HL 7-22, HL 8-22, and DDR 2-22) - 609, 611 and 619 NE Third Street |</u> <u>McMinnville Oregon</u> and on file with the Planning Department)

C. Prior to the meeting, owners of property located within 300 feet of the historic resource under consideration shall be notified of the time and place of the Historic Landmarks Committee meeting and the purpose of the meeting. If reasonable effort has been made to notify an owner, failure of the owner to receive notice shall not impair the validity of the proceedings

APPLICANT'S RESPONSE: None.

FINDING: SATISFIED. Notice of the Historic Landmarks Committee's consideration of the Certificate of Approval application was mailed to property owners located within 300 feet of the historic resource. A copy of the written notice provided to property owners is on file with the Planning Department.

17.72.020 Application Submittal Requirements.

Applications shall be filed on forms provided by the Planning Department and shall be accompanied by the following;

- A. A scalable site plan of the property for which action is requested. The site plan shall show existing and proposed features, such as access, lot and street lines with dimensions in feet, distances from property lines, existing and proposed buildings and significant features (slope, vegetation, adjacent development, drainage etc.)
- B. An explanation of intent, nature and proposed use of the development, and any pertinent background information.
- C. Property description and assessor map parcel numbers(s).
- D. A legal description of the property when necessary.
- E. Signed statement indicating that the property affected by the application is in the exclusive ownership or control of the applicant, or that the applicant has the consent of all partners in ownership of the affected property.
- *F.* Materials required by other sections of the McMinnville Zoning Ordinance specific to the land use application.
- G. Other materials deemed necessary by the Planning Director to illustrate compliance with applicable review criteria, or to explain the details of the requested land use action.

APPLICANT'S RESPONSE: This submittal includes the required materials.

FINDING: SATISFIED.

17.72.095 Neighborhood Meetings.

- A. A neighborhood meeting shall be required for:
 - 1. All applications that require a public hearing as described in Section 17.72.120, except that neighborhood meetings are not required for the following applications:
 - a. Comprehensive plan text amendment; or
 - b. Zoning ordinance text amendment; or
 - c. Appeal of a Planning Director's decision; or
 - d. Application with Director's decision for which a public hearing is requested.
 - 2. Tentative Subdivisions (up to 10 lots)
 - 3. Short Term Rental
- B. Schedule of Meeting.

Attachments: (Located at <u>Gwendolyn Hotel (HL 6-22, HL 7-22, HL 8-22, and DDR 2-22) - 609, 611 and 619 NE Third Street</u> <u>McMinnville Oregon</u> and on file with the Planning Department)

- 1. The applicant is required to hold one neighborhood meeting prior to submitting a land use application for a specific site. Additional meetings may be held at the applicant's discretion.
- 2. Land use applications shall be submitted to the City within 180 calendar days of the neighborhood meeting. If an application is not submitted in this time frame, the applicant shall be required to hold a new neighborhood meeting.
- C. Meeting Location and Time.
 - 1. Neighborhood meetings shall be held at a location within the city limits of the City of McMinnville.
 - 2. The meeting shall be held at a location that is open to the public and must be ADA accessible.
 - 3. An 8 ½ x 11" sign shall be posted at the entry of the building before the meeting. The sign will announce the meeting, state that the meeting is open to the public and that interested persons are invited to attend.
 - 4. The starting time for the meeting shall be limited to weekday evenings between the hours of 6 pm and 8 pm or Saturdays between the hours of 10 am and 4 pm. Neighborhood meetings shall not be held on national holidays. If no one arrives within 30 minutes after the scheduled starting time for the neighborhood meeting, the applicant may leave.
- D. Mailed Notice.
 - 1. The applicant shall mail written notice of the neighborhood meeting to surrounding property owners. The notices shall be mailed to property owners within certain distances of the exterior boundary of the subject property. The notification distances shall be the same as the distances used for the property owner notices for the specific land use application that will eventually be applied for, as described in Section 17.72.110 and Section 17.72.120.
 - 2. Notice shall be mailed not fewer than 20 calendar days nor more than 30 calendar days prior to the date of the neighborhood meeting.
 - 3. An official list for the mailed notice may be obtained from the City of McMinnville for an applicable fee and within 5 business days. A mailing list may also be obtained from other sources such as a title company, provided that the list shall be based on the most recent tax assessment rolls of the Yamhill County Department of Assessment and Taxation. A mailing list is valid for use up to 45 calendar days from the date the mailing list was generated.
 - 4. The mailed notice shall:
 - a. State the date, time and location of the neighborhood meeting and invite people for a conversation on the proposal.
 - b. Briefly describe the nature of the proposal (i.e., approximate number of lots or units, housing types, approximate building dimensions and heights, and proposed land use request).
 - c. Include a copy of the tax map or a GIS map that clearly identifies the location of the proposed development.
 - d. Include a conceptual site plan.
 - 5. The City of McMinnville Planning Department shall be included as a recipient of the mailed notice of the neighborhood meeting.
 - 6. Failure of a property owner to receive mailed notice shall not invalidate the neighborhood meeting proceedings.
- E. Posted Notice.
 - 1. The applicant shall also provide notice of the meeting by posting one 18 x 24" waterproof sign on each frontage of the subject property not fewer than 20 calendar days nor more than 30 calendar days prior to the date of the neighborhood meeting.
 - 2. The sign(s) shall be posted within 20 feet of the adjacent right-of-way and must be easily viewable and readable from the right-of-way.
 - 3. It is the applicant's responsibility to post the sign, to ensure that the sign remains posted until the meeting, and to remove it following the meeting.

Attachments: (Located at <u>Gwendolyn Hotel (HL 6-22, HL 7-22, HL 8-22, and DDR 2-22) - 609, 611 and 619 NE Third Street |</u> <u>McMinnville Oregon</u> and on file with the Planning Department)

- 4. If the posted sign is inadvertently removed (i.e., by weather, vandals, etc.), that shall not invalidate the neighborhood meeting proceedings.
- F. Meeting Agenda.
 - 1. The overall format of the neighborhood meeting shall be at the discretion of the applicant.
 - 2. At a minimum, the applicant shall include the following components in the neighborhood meeting agenda:
 - a. An opportunity for attendees to view the conceptual site plan;
 - b. A description of the major elements of the proposal. Depending on the type and scale of the particular application, the applicant should be prepared to discuss proposed land uses and densities, proposed building size and height, proposed access and parking, and proposed landscaping, buffering, and/or protection of natural resources;
 - c. An opportunity for attendees to speak at the meeting and ask questions of the applicant. The applicant shall allow attendees to identify any issues that they believe should be addressed.
- *G.* Evidence of Compliance. In order for a land use application that requires a neighborhood meeting to be deemed complete, the following evidence shall be submitted with the land use application:
 - 1. A copy of the meeting notice mailed to surrounding property owners;
 - 2. A copy of the mailing list used to send the meeting notices;
 - 3. One photograph for each waterproof sign posted on the subject site, taken from the adjacent right-of-way;
 - 4. One 8 $\frac{1}{2} \times 11^{\circ}$ copy of the materials presented by the applicant at the neighborhood meeting; and
 - 5. Notes of the meeting, which shall include:
 - a. Meeting date;
 - b. Meeting time and location;
 - c. The names and addresses of those attending;
 - d. A summary of oral and written comments received; and
 - e. A summary of any revisions made to the proposal based on comments received at the meeting. (Ord. 5047, §2, 2018, Ord. 5045 §2, 2017).

APPLICANT'S RESPONSE: A virtual neighborhood meeting was held on April 25, 2022. The appropriate procedures were followed and the materials detailed in G above are included as Appendix A.

FINDING: SATISFIED.



www.mcminnvilleoregon.gov

DECISION, CONDITIONS, FINDINGS OF FACT AND CONCLUSIONARY FINDINGS OF THE MCMINNVILLE HISTORIC LANDMARKS COMMITTEE FOR THE APPROVAL OF A DEMOLITION OF THE HISTORIC LANDMARK LOCATED AT 619 NE THIRD STREET

- **DOCKET:** HL 8-22 (Certificate of Approval for Demolition)
- **REQUEST:** Approval of the demolition of an existing historic landmark and building that is listed on the McMinnville Historic Resources Inventory as a "Environmental" historic resource (resource number D876). This building is also listed on the National Register of Historic Places as a Secondary Significant Contributing building in the McMinnville Downtown Historic District.
- **LOCATION:** 619 NE Third Street. The resource is located at the property that is identified as Tax Lot 4201, Section 21BC, T. 4 S., R. 4 W., W.M.
- **ZONING:** C-3 General Commercial (Downtown Overlay District)
- APPLICANT: Mark Vuong, HD McMinnville LLC
- PROPERTY OWNER:

ER: Phillip Frischmuth, Wild Haven, LLC.

- **STAFF:** Heather Richards, Community Development Director
- DATE DEEMED COMPLETE:

September 7, 2022

HEARINGS BODY & ACTION:

TION: McMinnville Historic Landmarks Committee

HEARING DATE

& LOCATION: September 29, 2022, 3:00 PM. In person at Kent Taylor Civic Hall 200 NE 2nd St and online via Zoom. Zoom Online Meeting ID: 859 9565 0539, Meeting Password: 661305

Hearing continued to December 8, 2022, 4;00 PM. In person at Kent Taylor Civic Hall 200 NE 2nd St and online via Zoom. Zoom Online Meeting ID: 892 5565 1124, Meeting Password: 257277

Attachments: (Located at <u>Gwendolyn Hotel (HL 6-22, HL 7-22, HL 8-22, and DDR 2-22) - 609, 611 and 619 NE Third Street |</u> <u>McMinnville Oregon</u> and on file with the Planning Department)

Hearing continued to January 5, 2023, 4;00 PM. In person at Kent Taylor Civic Hall 200 NE 2nd St and online via Zoom. Zoom Online Meeting ID: 831 7965 5545, Meeting Password: 725658

- **PROCEDURE:** An application for a Certificate of Approval for Demolition is processed in accordance with the procedures in Section 17.65.040 17.65.050 of the McMinnville Municipal Code and Oregon Administrative Rule 660-203-0200 (8)(a).
- **CRITERIA:** The applicable criteria for a Certificate of Approval for Demolition are specified in Section 17.65.040 and 17.65.050 of the McMinnville Municipal Code. In addition, since this is a structure listed as part of a historic district on the National Register of Historic Places, Oregon Administrative Rule 660-203-0200(8)(a) is applicable. In addition, the goals, policies, and proposals in Volume II of the Comprehensive Plan are to be applied to all land use decisions as criteria for approval, denial, or modification of the proposed request. Goals and policies are mandated; all land use decisions must conform to the applicable goals and policies of Volume II. "Proposals" specified in Volume II are not mandated, but are to be undertaken in relation to all applicable land use requests.
- APPEAL: As specified in Section 17.59.030(E) of the McMinnville Municipal Code, the Historic Landmarks Committee's decision may be appealed to the Planning Commission within fifteen (15) days of the date written notice of decision is mailed. The City's final decision is subject to a 120 day processing timeline, including resolution of any local appeal. The 120-day deadline is January 5, 2023. Per an email dated September 29, 2022 from Garrett H. Stephenson, the applicant requested a 70-day extension to the 120 day decision deadline. The 190-day deadline is March 16, 2023. Per an email dated December 1, 2022 from Garrett H. Stephenson, the applicant requested an additional 30-day extension for a total of 100 days added to the 120 day decision deadline. The 220 day deadline is April 15, 2023.
- **COMMENTS:** This matter was referred to the following public agencies for comment: McMinnville Fire Department, Police Department, Engineering Department, Building Department, Parks Department, City Manager, and City Attorney; McMinnville Water and Light; McMinnville School District No. 40; Yamhill County Public Works; Yamhill County Planning Department; Frontier Communications; Comcast; Northwest Natural Gas; Oregon Department of Transportation; and State Historic Preservation Office. Their comments are provided in this document.

Based on the findings and conclusionary findings, the Historic Landmarks Committee finds the applicable criteria are **SATISFIED** / **NOT SATISFIED** and **APPROVES** / **APPROVES** WITH CONDITIONS / DENIES the Certificate of Approval for the demolition of the structure at 619 NE Third Street (HL 8-22).

Attachments: (Located at <u>Gwendolyn Hotel (HL 6-22, HL 7-22, HL 8-22, and DDR 2-22) - 609, 611 and 619 NE Third Street |</u> <u>McMinnville Oregon</u> and on file with the Planning Department)

Heather Richards, Community Development Director

Attachments: (Located at <u>Gwendolyn Hotel (HL 6-22, HL 7-22, HL 8-22, and DDR 2-22) - 609, 611 and 619 NE Third Street |</u> <u>McMinnville Oregon</u> and on file with the Planning Department)

The applicant has provided information in their application narrative and findings regarding the history of the subject site(s) and the request(s) under consideration. Staff has found the information provided to accurately reflect the current land use request, and excerpted portions are provided below to give context to the request, in addition to the City's findings.

Proposed Project

Below is an excerpt from the application describing the proposed improvement program. The applicant would like to demolish the structures at 609, 611 and 619 NE Third Street and redevelop the property with a mixed-use hotel project that includes ground floor commercial amenities and dedicated underground parking for the project.

Within the last year, the properties at 609, 611, and 619 NE 3rd Street were listed for sale by the Bladine family and Wild Haven LLC. After analyzing the opportunity and studying both the history and potential of downtown McMinnville, the applicant saw an opportunity to greatly enhance both the economic and experiential vitality of 3rd Street.

McMinnville is in an early stage of responding to its goal of being the Willamette Valley's leader in hospitality and place-based tourism. The most recent renovation and redevelopment on the south side of 3rd Street, with new lodging, dining, and wine tasting, has been encouraging. However, the same opportunity for renovation for hospitality, commercial, and retail uses is not available to the subject buildings. As noted in the structural analysis included as Appendix C, changing the occupancy of these buildings from office to commercial, retail, or hospitality is likely to trigger significant seismic upgrades.

The applicant has indicated that this cost to fully renovate the buildings would be approximately \$12,025,000 inclusive of land cost, soft costs, and hard costs. Tenant improvements would cost an additional \$35 per sq. ft, for a total project cost of \$12,806,200. The achievable rents would be \$25 per sq. ft., with approximately 22,320 sq. ft. of rentable area, or \$558,000 effective gross income per year. Operating expenses are assumed at 38 percent of gross income, along with mortgage loan interest. The net operating income (NOI) including debt service would be (\$111,861) a year, or a loss of \$111,861 each year.

In this scenario, it would take the project approximately 40 years to recoup the initial rehabilitation cost and start making a profit. This would be unable to receive funding from a bank or investor and therefore is highly unlikely, if not impossible.

The proposal is to replace the three underutilized buildings at 609, 611, and 619 NE 3rd Street with a 90-95 room boutique hotel. The ground floor will include the hotel lobby, a signature restaurant at the corner of 3rd and Ford streets, with seasonal sidewalk dining, and small retail shop(s). The entire rooftop will be a mix of public uses, anchored by a small restaurant/bar opening onto a large terrace of seating and raised-bed landscaping. Though parking is not required in this location, a below-grade parking garage accommodating 68 (reduced to 67 parking spaces per supplemental materials provided on November 4, 2022) parking stalls is proposed. The garage ramp will be at the north end of the property, mid-block on Ford Street, to avoid interrupting the 3rd Street pedestrian experience.

(Application Narrative, page 3)

Attachments: (Located at <u>Gwendolyn Hotel (HL 6-22, HL 7-22, HL 8-22, and DDR 2-22) - 609, 611 and 619 NE Third Street |</u> <u>McMinnville Oregon</u> and on file with the Planning Department)

Subject Property & Request

The subject property is located at 619 NE Third Street. The property is identified as Tax Lot 4500, Section 21BC, T. 4 S., R. 4 W., W.M. See Vicinity Map (Figure 1) below, which identifies the approximate location of the building in question.

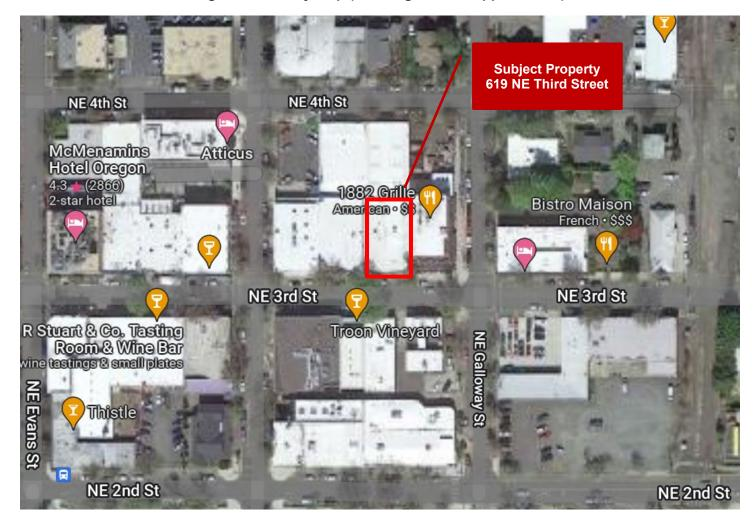


Figure 1. Vicinity Map (Building Outline Approximate)

The existing building on the subject property is listed as a Secondary Significant Contributing property in the McMinnville Downtown Historic District on the National Register of Historic Places. See McMinnville Downtown Historic District Map (Figure 2) and Description of 619 NE Third Street in the McMinnville Downtown Historic District National Register of Historic Places Nomination (Figure 3) below.

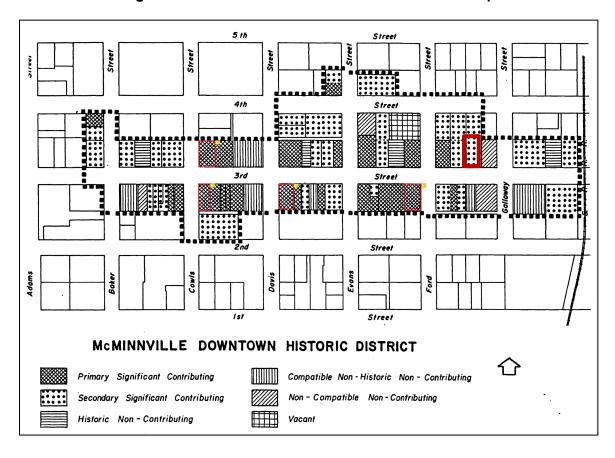


Figure 2. McMinnville Downtown Historic District Map

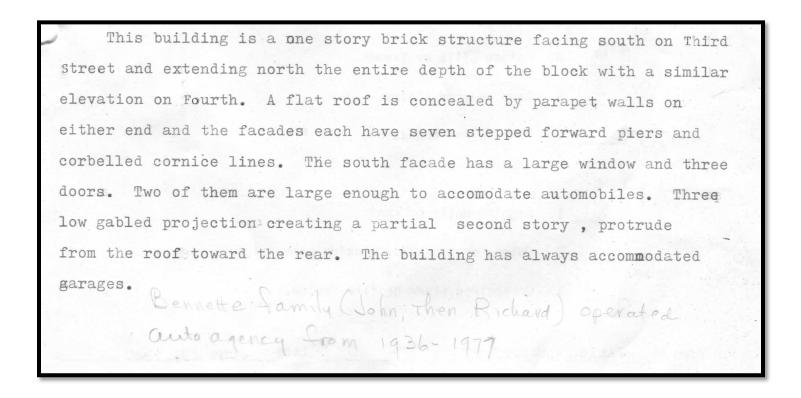
Figure 3. Description of 619 (mislabeled as 641) East Third Street in the McMinnville Downtown Historic District National Register of Historic Places Nomination (Section 7, Page 22-23) (1987)

29 ADDRESS: 641 East Third Street CLASSIF ICATION: Secondary Significant Contributing OWNER: Joyce and Robert Morton ASSESSOR MAP: 4421 BC TAX LOT: 4200 PLAT: Rowland's Addition LOT: 2, 7 BLOCK: 7 YEAR BUILT: ca. 1923 STYLE: Modernistic ALTERATIONS: 1975 (moderate) USE: Commercial

DESCRIPTION: This rectangular one-story painted brick structure has a flat parapet with a corbelled cornice and six bays articulated by seven pilasters. Five pilasters extend to the ground and two end at the transom level. The storefront is divided into four bays with the western bay containing a large garage door. The next bay to the east has a wood frame plate glass window with plywood covered transom and bulkhead. The next bay contains a wood frame glass door with sidelights and a transom which has been painted out. The bay to the east has a wood frame plate glass window with painted out transom. The sill and bulkhead are brick.

The Bennette family had an auto agency in this building from 1936-1977. The building does not show on the Sanborn Fire Insurance Company maps until 1928. Yamhill County Tax Assessor records show 1923 for the date of construction.

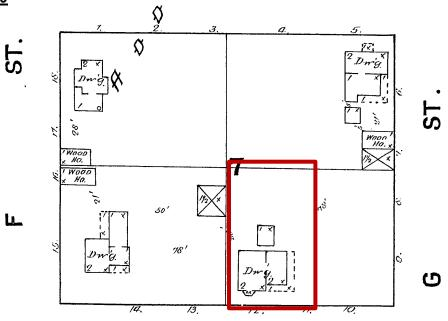
The existing building on the subject property is listed on the McMinnville Historic Resources Inventory as a "Environmental" resource (resource number D876). *Please see "Statement of Historical Significance and Description of the Property", Figure 4 below.*



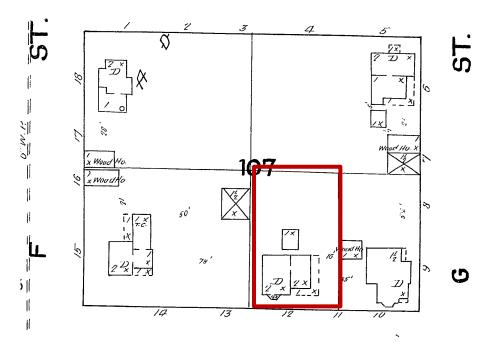
The property originally started off as an dwelling structure, prior to 1889, and between 1912 and 1928 it was redeveloped into an automobile garage. *Please see Figure 5, Series of Sanborn Maps below.*

Figure 5. Series of Sanborn Maps

Sanborn Map, 1889

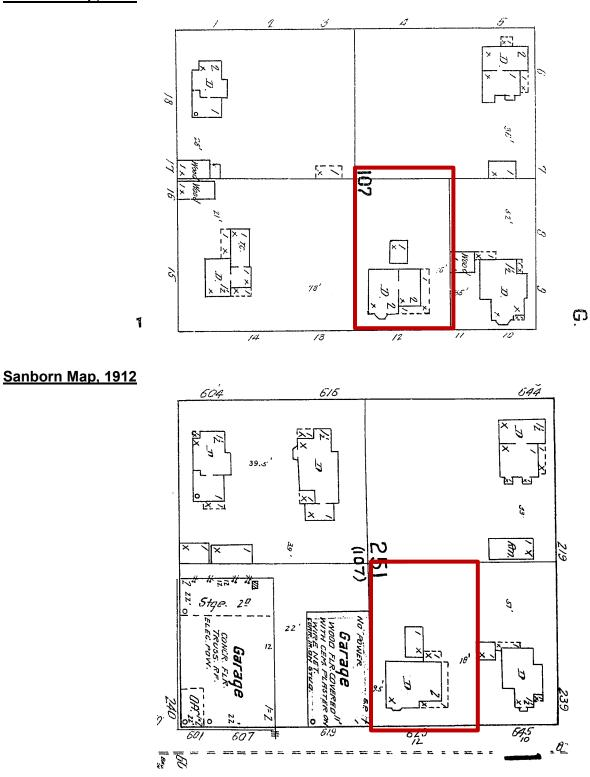


Sanborn Map, 1892



Attachments: (Located at <u>Gwendolyn Hotel (HL 6-22, HL 7-22, HL 8-22, and DDR 2-22) - 609, 611 and 619 NE Third Street</u> <u>McMinnville Oregon</u> and on file with the Planning Department)

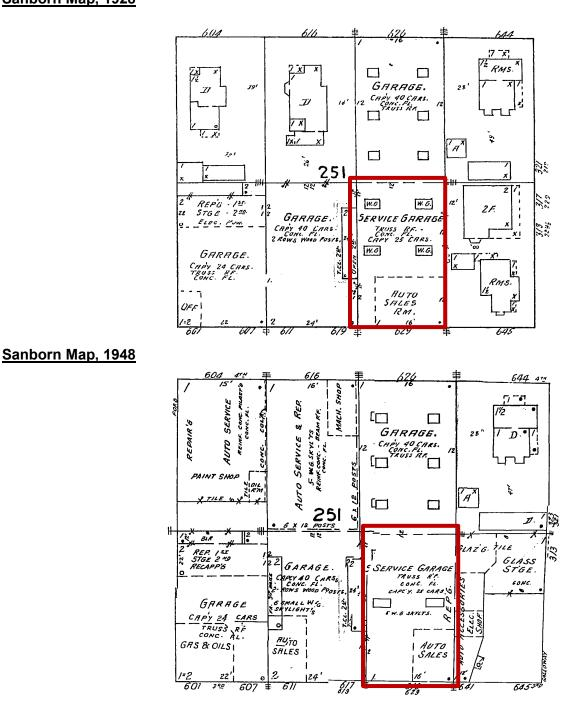
Sanborn Map, 1902



Attachments: (Located at <u>Gwendolyn Hotel (HL 6-22, HL 7-22, HL 8-22, and DDR 2-22) - 609, 611 and 619 NE Third Street |</u> <u>McMinnville Oregon</u> and on file with the Planning Department)

Attachment 1:Application and Attachments (Provided August 9, 2022)
Supplemental Materials (Provided November 4, 2022)
Supplemental Materials (Provided December 15, 2022, and December 19, 2022)Attachment 2:Department/Agency Comments
Public Testimony

Sanborn Map, 1928



Architecturally the subject property has changed overtime to accommodate the new uses on the property. *Please see Series of Photos, Figure 6 below.*

Attachments: (Located at <u>Gwendolyn Hotel (HL 6-22, HL 7-22, HL 8-22, and DDR 2-22) - 609, 611 and 619 NE Third Street</u>] <u>McMinnville Oregon</u> and on file with the Planning Department)

Figure 6, Series of Photos Over Time



1969 Photo of 619 NE Third Street depicting the automobile bays. (Yamhill County News Register)

Attachments: (Located at <u>Gwendolyn Hotel (HL 6-22, HL 7-22, HL 8-22, and DDR 2-22) - 609, 611 and 619 NE Third Street</u> <u>McMinnville Oregon</u> and on file with the Planning Department)

1983 photo of the property shows the modified automobile bays and decorative brick work. (Historic Resources Survey, City of McMinnville, Yamhill County, Oregon)



Attachments: (Located at <u>Gwendolyn Hotel (HL 6-22, HL 7-22, HL 8-22, and DDR 2-22) - 609, 611 and 619 NE Third Street</u>] <u>McMinnville Oregon</u> and on file with the Planning Department)

2018, Photo of 619 NE Third Street, the automobile bays have been modified into storefronts, and the brick is painted but the subtle brick decoration is still visible.



Background

The property was originally surveyed in 1983 and 1984, which are the dates that the "Statement of Historical Significance and Property Description" were drafted and included on the Historic Resources Inventory sheet (resource number (D876) for the subject property. This survey work led to the inclusion of the property on the Historic Resources Inventory, and the Historic Resources Inventory was adopted by the McMinnville City Council on April 14, 1987 by Ordinance 4401. The Historic Resources Inventory has since been incorporated into the McMinnville Municipal Code (MMC) through its adoption and reference in MMC Section 17.65.030(A).

The McMinnville Downtown Historic District was entered in the National Register of Historic Places on September 14, 1987.

Summary of Criteria & Issues

The application (HL 8-22) is subject to Certificate of Approval for Demolition review criteria in Section 17.65.050 of the Zoning Ordinance and Oregon Administrative Rule 660-203-0200 (Section 8(a)). The goals and policies in Volume II of the Comprehensive Plan are also independent approval criteria for all land use decisions.

Attachments: (Located at <u>Gwendolyn Hotel (HL 6-22, HL 7-22, HL 8-22, and DDR 2-22) - 609, 611 and 619 NE Third Street</u> <u>McMinnville Oregon</u> and on file with the Planning Department)

- (8) National Register Resources are significant historic resources. For these resources, local governments are not required to follow the process described in OAR 660-023-0030 through 660-023-0050 or sections (4) through (6). Instead, a local government:
 - (a) Must protect National Register Resources, regardless of whether the resources are designated in the local plan or land use regulations, by review of demolition or relocation that includes, at minimum, a public hearing process that results in approval, approval with conditions, or denial and considers the following factors: condition, historic integrity, age, historic significance, value to the community, economic consequences, design or construction rarity, and consistency with and consideration of other policy objectives in the acknowledged comprehensive plan. Local jurisdictions may exclude accessory structures and noncontributing resources within a National Register nomination;

Section 17.65.050 of the McMinnville Zoning Ordinance state that:

<u>17.65.050</u> <u>Demolition, Moving, or New Construction</u>. The property owner shall submit an application for a Certificate of Approval for the demolition or moving of a historic resource, or any resource that is listed on the National Register for Historic Places, or for new construction on historical sites on which no structure exists. Applications shall be submitted to the Planning Department for initial review for completeness as stated in Section 17.72.040 of the McMinnville Zoning Ordinance. The Historic Landmarks Committee shall meet within thirty (30) days of the date the application was deemed complete by the Planning Department to review the request. A failure to review within thirty (30) days shall be considered as an approval of the application.

- A. The Historic Landmarks Committee may approve, approve with conditions, or deny the application.
- B. The Historic Landmarks Committee shall base its decision on the following criteria:
 - 1. The City's historic policies set forth in the comprehensive plan and the purpose of this ordinance;
 - 2. The economic use of the historic resource and the reasonableness of the proposed action and their relationship to the historic resource preservation or renovation;
 - 3. The value and significance of the historic resource;
 - 4. The physical condition of the historic resource;
 - 5. Whether the historic resource constitutes a hazard to the safety of the public or its occupants;
 - 6. Whether the historic resource is a deterrent to an improvement program of substantial benefit to the City which overrides the public interest in its preservation;
 - 7. Whether retention of the historic resource would cause financial hardship to the owner not outweighed by the public interest in the resource's preservation; and
 - 8. Whether retention of the historic resource would be in the best interests of a majority of the citizens of the City, as determined by the Historic Landmarks Committee, and, if not, whether the historic resource may be preserved by an alternative means such as through photography, item removal, written description, measured drawings, sound retention or other means of limited or special preservation.
- C. If the structure for which a demolition permit request has been filed has been damaged in excess of seventy percent (70%) of its assessed value due to fire, flood, wind, or other natural disaster, the Planning Director may approve the application without processing the request through the Historic Landmarks Committee.
- D. The Historic Landmarks Committee shall hold a public hearing to consider applications for the demolition or moving of any resource listed on National Register consistent with the procedures in Section 17.72.120 of the McMinnville Zoning Ordinance.
- E. Any approval may be conditioned by the Planning Director or the Historic Landmarks Committee to secure interior and/or exterior documentation of the resource prior to the proposed action. Required documentation shall consist of no less than twenty (20) black and white photographs with negatives or twenty (20) color slide photographs. The Historic Landmarks Committee may require documentation in another format or medium that is more suitable for the historic resource in question and the technology available at the time. Any approval may also be conditioned to preserve site landscaping such as individual plants or trees or to preserve

- Attachment 1:
 Application and Attachments (Provided August 9, 2022)

 Supplemental Materials (Provided November 4, 2022)

 Supplemental Materials (Provided December 15, 2022, and December 19, 2022)

 Attachment 2:
 Department/Agency Comments

 Attachment 2:
 Duplication and Attachments
- Attachment 3: Public Testimony

selected architectural features such as doors, windows, brackets, mouldings or other details.

F. If any proposed new construction is located in the downtown core as defined by Section 17.59.020 (A) of the McMinnville Zoning Ordinance, the new construction shall also comply with the requirements of Chapter 17.59 (Downtown Design Standards and Guidelines).

The applicant has provided findings to support the request for a Certificate of Approval for Demolition. These will be discussed in detail in Section VII (Conclusionary Findings) below.

II. CONDITIONS:

- 1. The Certificate of Approval for Demolition of 619 NE Third Street is contingent upon a replacement project that meets all of the city's local regulations, state regulations, and federal regulations, including DEQ requirements, directions and guidance related to any DEQ LUST case contained in a Contaminated Media Management Plan (CMMP) or instrument such as an Easement and Equitable Servitudes. A demolition permit will not be issued until that has been established. The penalty for demolition without a permit will be equal to the real market value of the most recent assessor's statement for both the structure and the land paid to the City's Historic Preservation Fund. This will be assessed annually until the property is successfully redeveloped. (OAR 660-023-0200(8)(a))
- 2. 619 NE Third Street, McMinnville Historic Resource Inventory D876 will be automatically removed from the McMinnville Historic Resource Inventory when the extant structure on the subject property is demolished. (OAR 660-023-0200(9)
- 3. The applicant shall evaluate the existing sanitary sewer system onsite for defects that allow inflow and infiltration (I&I) of rainwater into the sanitary sewer system. The city has an aggressive I&I program that specifically targets aging sewer laterals. Prior to the issuance of a building permit, the applicant shall revise the plans to show that the existing sewer laterals that serve the buildings, will be video inspected and any defects found in the lateral, will be repaired or replaced. Contact the City Engineering Department for further information and assistance. (Comprehensive Plan Policy #25.00)
- 4. The Applicant must demonstrate that its onsite excavation and building demolition activities do not degrade water quality in the area of the site, adjoining properties, the LUST site, the City's Right of Way and downstream users and properties. (Comprehensive Plan Policy 8.00)
- 5. The Applicant must demonstrate compliance with the Department of Environmental Quality and other appropriate agencies that its onsite excavation and building demolition activities do not degrade water quality in the area of the site, adjoining properties, the LUST site, the City's Right of Way and downstream users and properties. (Comprehensive Plan Policy 10.00)
- 6. The applicant shall evaluate the existing sanitary sewer system onsite for defects that allow inflow and infiltration (I&I) of rainwater into the sanitary sewer system. The city has an aggressive I&I program that specifically targets aging sewer laterals. Prior to the issuance of a building permit, the applicant shall revise the plans to show that the existing sewer laterals that serve the buildings, will be video inspected and any defects found in the lateral, will be repaired or replaced. Contact the City Engineering Department for further information and assistance. (Comprehensive Plan Policy #25.00)

Attachments: (Located at <u>Gwendolyn Hotel (HL 6-22, HL 7-22, HL 8-22, and DDR 2-22) - 609, 611 and 619 NE Third Street |</u> <u>McMinnville Oregon</u> and on file with the Planning Department)

- 7. Prior to submittal for a building demolition permit provide Engineering with detailed demolition plans for review and approval. (Comprehensive Plan Policy #25.00)
- 8. The Applicant shall demonstrate its design and construction methods will avoid, and then minimize negative impacts related to water and air quality given the onsite and off-site hazards caused by the known hazardous spills associated with the site. (Comprehensive Plan Policy #132.46.00)
- 9. The Applicant shall demonstrate that storm water collection, detention, and drainage is constructed and maintained to restrict negative consequences and minimize adverse effects from the known underground pollution onsite and off-site areas caused by the owner of the site. (Comprehensive Plan Policy #142.00)
- 10. The Applicant shall demonstrate how it will comply with all federal, state and local water and wastewater quality standards, given the DEQ LUST case regarding a hazardous gasoline spill on the site and the deficiencies noted in the Record. (Comprehensive Plan Policy 151.00)
- 11. Prior to the approval of a demolition permit, the applicant will commission a study on what needs to happen in McMinnville relative to market costs to achieve the community value of historic property rehabilitation/restoration with low lease rates to support local businesses. (McMinnville Municipal Code, 17.65.010(B)).
- 12. The replacement plan project must not only meet the minimum standards of Section 17.59, Downtown Design Guidelines, McMinnville Municipal Code, but it must enhance the overall historic sense of place of downtown McMinnville by replicating the form and design of the building stock on Third Street. (McMinnville Municipal Code 17.65.010(D))
- 13. The demolition of the historic resource will be delayed for one hundred twenty (120) days in the interest of exploring reasonable alternatives that include preservation of the buildings and a fair market sale for the property owner. The property will be posted with the pending demolition during the delay period to seek community engagement about reasonable alternatives. (McMinnville Municipal Code 17.65.050(B)(7))
- 14. Prior to demolition the applicant will allow the Yamhill County Historical Society to photo document the building and scavenge any historical artifact associated with the building for preservation as part of their collection. (McMinnville Municipal Code 17.65.050(B)(8))
- 15. Prior to demolition the applicant will provide the City with an archaeological plan describing how the applicant will undertake demolition and excavation with a sensitivity to the potentiality of archaeological resources and if any archaeological resources are discovered how they will be documented and preserved. (McMinnville Municipal Code 17.65.050(B)(8))

III. ATTACHMENTS:

HL 8-22 Application and Attachments

Original Submittal (August 9, 2022)

- Application Form
- Application Narrative
- Project Structural Analysis
- Project Site Plan and Concept Drawings
- Traffic Impact Analysis
- Memorandum
- Neighborhood Meeting Materials

Supplemental Submittal (November 4, 2022)

- Approvability Memorandum
- Structural Report
- Historic Resources Assessment
- Contaminated Media Management Plan (October 13, 2022)
- MAC Lease Rates
- 619 NE Third Street Tax Statement
- Third Party Contractor Assessment
- Historic Preservation Incentives Memorandum
- Economic Report
- Architectural Plans
- Traffic Impact Analysis Addendum

Supplemental Submittal (December 15, 2022)

- Letter to City with Additional Findings
- Exhibit 1, Historic Resources Assessment, Architectural Resource Group, November 2022
- Exhibit 2, Existing Building Structural Summary, HHPR, November 6, 2022
- Exhibit 3, Documentation of Existing Building Structures, HHPR, July 29, 2022
- Exhibit 4, Contaminated Media Management Plan (Draft)
- Exhibit 5, Economic Value of Structures in Downtown McMinnville, Oregon, Johnson Economics, November 2, 2022
- Exhibit 6, Construction Cost Estimate and Financial Model for Re-Use of Historic Buildings, Hugh Construction, November 2022
- Exhibit 7, McMinnville Lease rates, 609, 611 and 619 NE Third, McMinnville, Phillip Higgins, November 2, 2022
- Exhibit 8, Memorandum Regarding Historic Preservation Incentives, Otak, October 31, 2022.
- Exhibit 9, 2022 Tax Statements
- Exhibit 10, The Gwendolyn Financial Pro-Forma, December 15, 2022
- Department/Agency Comments
- Public Testimony

- Attachment 1:
 Application and Attachments (Provided August 9, 2022)

 Supplemental Materials (Provided November 4, 2022)

 Supplemental Materials (Provided December 15, 2022, and December 19, 2022)

 Attachment 2:
 Department/Agency Comments

 Attachment 3:
 Public Testimony
- ----

IV. COMMENTS:

Agency Comments

This matter was referred to the following public agencies for comment: McMinnville Fire Department, Police Department, Parks and Recreation Department, Engineering and Building Departments, City Manager, and City Attorney, McMinnville School District No. 40, McMinnville Water and Light, Yamhill County Public Works, Yamhill County Planning Department, Recology Western Oregon, Frontier Communications, Comcast, Northwest Natural Gas, Oregon Department of Transportation and Oregon State Historic Preservation Office. The following comments were received:

McMinnville Engineering Department

TRANSPORTATION

Comments and/or conditions of approval related to transportation include:

- ADA Sidewalk and Driveway Standards are now being applied to all new construction and remodels. These standards are intended to meet the current ADA Standards as shown in the "PROWAG" Design Guidelines. The standards can be found at the following webpage: https://www.access-board.gov/files/prowag/PROW-SUP-SNPRM-2013.pdf prior to final occupancy, the applicant shall construct new driveways and sidewalks in the right-of way that conform to these standards.
- Study shows that queue lengths exceed storage length at the eastbound thru and westbound all of 2nd St at Baker St. Queue lengths also exceed storage lengths at the westbound thru and southbound left at the intersection of Johnson St/Lafayette St & 3rd St.

SANITARY SEWER

Comments and/or conditions of approval related to sanitary sewer service include:

- The applicant shall evaluate the existing sanitary sewer system onsite for defects that allow inflow and infiltration (I&I) of rain water into the sanitary sewer system. The city has an aggressive I&I program that specifically targets aging sewer laterals. Prior to the issuance of a building permit, the applicant shall revise the plans to show that the existing sewer laterals that serve the buildings, will be video inspected and any defects found in the lateral, will be repaired or replaced. Contact the City Engineering Department for further information and assistance.
- 2. Sewer Capacity may be an issue with the change of use of the property, the developer shall enter into an agreement with the City to perform a sewer capacity analysis. The cost of this analysis shall be born by the developer.

MISCELLANEOUS

Additional comments and/or suggested conditions of approval:

 In the narrative, Part 4. B. Chapter 17.54.050 Yards part F. Response (Page 23) – 3rd St is listed as a Local Street. It is a Major Collector, please change to reflect the correct street classification.

- 2. Provide detailed plans for the parking structure, email correspondence has been provided by the developers engineer mentioning a possible encroachment into the city right-of-way for the structure of the underground parking. This needs to be reviewed prior to permit issuance.
- 3. Provide details for valet parking so the City can review the location and the size of the parking for approval prior to building permit issuance.
- 4. The engineering department will need to review building permit submittals that show in detail items that could be missing in the applications provided. These reviews will be prior to any issuance of building permits.
- 5. The Contaminated Media Management Plan dated July 20, 2022, is not included in this application. This is a key point of discussion and should be included in the application.
- 6. CPP (Comprehensive Plan Policy): 2.00 "The City of McMinnville shall continue to enforce appropriate development controls on lands with identified building constraints, including, but not limited to, excessive slope, limiting soil characteristics, and natural hazards."
 - a. The Applicant must demonstrate how construction activities regarding known pollutants residing under the structures onsite will not negatively affect development onsite, and not negatively affect the adjoining properties, including the city's right of ways.
- 7. CPP 8.00 "The City of McMinnville shall continue to seek the retention of high water quality standards as defined by federal, state, and local water quality codes, for all the water resources within the planning area."
 - a. The Applicant must demonstrate that its onsite excavation and building demolition activities do not degrade water quality in the area of the site, adjoining properties, the LUST site, the City's Right of Way and downstream users and properties.
- 8. CPP 132.40.05 Conditions of Approval–In accordance with the City's TSP and capital improvements plan (CIP), and based on the level of impact generated by a proposed development, conditions of approval applicable to a development application should include:
 - a. Improvement of on-site transportation facilities,
 - b. Improvement of off-site transportation facilities (as conditions of development approval), including those that create safety concerns, or those that increase a facility's operations beyond the City's mobility standards.
- 9. The Applicant shall demonstrate its demolition, excavation and onsite construction activities do not create safety concerns related to the DEQ LUST matter and its site and known polluted soil and water. Additionally, the Applicant shall demonstrate how its demolition and construction activities will improve the use of the city's off-site transportation facility, including but not limited to underground facility uses.
- 10. CPP 132.46.00 Low impact street design, construction, and maintenance methods should be used first to avoid, and second to minimize, negative impacts related to water quality, air quality, and noise in neighborhoods. (Ord. 4922, February 23, 2010).

- 11. CPP 142.00 The City of McMinnville shall insure that adequate storm water drainage is provided in urban developments through review and approval of storm drainage systems, and through requirements for connection to the municipal storm drainage system, or to natural drainage ways, where required.
 - a. The Applicant shall demonstrate that storm water collection, detention, and drainage is constructed and maintained to restrict negative consequences and minimize adverse effects from the known underground pollution onsite and off-site areas caused by the owner of the site.
- 12. CPP 151.00 The City of McMinnville shall evaluate major land use decisions, including but not limited to urban growth boundary, comprehensive plan amendment, zone changes, and subdivisions using the criteria outlined below:
 - a. Federal, state, and local water and waste water quality standards can be adhered to.
 - b. The Applicant shall demonstrate how it will comply with all federal, state and local water and wastewater quality standards, given the DEQ LUST case regarding a hazardous gasoline spill on the site and the deficiencies noted in the Record.

McMinnville Building Department

No building code concerns. Analysis of IEBC appears to be accurate and based on Oregon adopted code.

McMinnville Water and Light

Water: Please contact MW&L to turn off water meters and disconnect customer side of the meter – A16972894, C47575190 & A16972900 prior to demolition of property.

Power: Please contact MW&L to coordinate the removal of existing electric services prior to demolition. The Bindery Event space does not appear to have a dedicated electric service. There will need to be a provision for re-serving the Bindery Event Space with electricity during demolition.

Public Comments

Notice of this request was mailed to property owners located within 300 feet of the subject site on September 8, 2022 and notice of the public hearing was published in the News Register on Tuesday, September 20, 2022 and Friday, September 23, 2022. The following testimony has been received by the Planning Department.

- Email from Kira Barsotti, 09.16.22
- Email from Shanna Dixon, 09.16.22
- Email from Marianne Mills, 09.18.22
- Email from Megan McCrossin, 09.18.22

Attachments: (Located at <u>Gwendolyn Hotel (HL 6-22, HL 7-22, HL 8-22, and DDR 2-22) - 609, 611 and 619 NE Third Street</u>] <u>McMinnville Oregon</u> and on file with the Planning Department)

- Email from Courtney Cunningham, 09.20.22
- Email from Jordan Robinson, 09.20.22
- Email from Phyllice Bradner, 09.20.22
- Email from Victoria Anderson, 09.20.22
- Letter from Marilyn Kosel, 09.20.22
- Letter from Patti Webb, 09.20.22
- Email from Sylla McClellan, 09.21.22
- Email from Meg and Zach Hixson, 09.22.22
- Email from Sharon Julin, 09.25.22
- Email from Daniel Kiser, 09.27.22
- Letter from Carol Dinger, 09.28.22
- Letter from Carol Paddock, 09.28.22
- Letter from Katherine Huit, 09.28.22
- Letter from Jeb Bladine, 09.28.22
- Letter from Practice Hospitality, 09.28.22
- Email from Kellie Peterson, 09.28.22
- Letter from JP and Ames Bierly, 09.28.22
- Memo from Nathan Cooprider, 09.28.22
- Email from Elizabeth Goings, 09.29.22
- Email from Abigail Neilan, 09.29.22
- Letter from Ilsa Perse, 09.29.22
- Email from The Scott Family, 09.29.22
- Email from Mandee Tatum, 10.05.22
- Email from Crystal55dreams, 10.25.22
- Email from Peter and Linda Enticknap, 11.22.22
- Letter from Karen Saxberg, 11.17,22
- Letter from Jeb Bladine, 11.29.22
- Letter from Nathan Cooprider, 11.29.22
- Letter from Ernie Munch, 11.30.22
- Letter from Marilyn Kosel, 11.30.22

V. FINDINGS OF FACT - PROCEDURAL FINDINGS

- 1. The applicant, Mark Vuong, on behalf of HD McMinnville LLC submitted the Certificate of Approval application (HL 8-22) on August 9, 2022.
- 2. The application was deemed complete on September 7, 2022. Based on that date, the 120 day land use decision time limit expires on January 5, 2023.
- 3. Notice of the application was referred to the following public agencies for comment in accordance with Section 17.72.120 of the Zoning Ordinance: McMinnville Fire Department, Police Department, Parks and Recreation Department, Engineering and Building Departments, City Manager, and City Attorney, McMinnville School District No. 40, McMinnville Water and Light, Yamhill County Public Works, Yamhill County Planning Department, Recology Western Oregon, Frontier Communications, Comcast, Northwest Natural Gas, Oregon Department of Transportation and the Oregon State Historic Preservation Office on September 7, 2022.

- Attachment 1:Application and Attachments (Provided August 9, 2022)
Supplemental Materials (Provided November 4, 2022)
Supplemental Materials (Provided December 15, 2022, and December 19, 2022)Attachment 2:Department/Agency Comments
- Attachment 3: Public Testimony

Attachments: (Located at <u>Gwendolyn Hotel (HL 6-22, HL 7-22, HL 8-22, and DDR 2-22) - 609, 611 and 619 NE Third Street |</u> <u>McMinnville Oregon</u> and on file with the Planning Department)

- 4. Notice of the application and the September 29, 2022, Historic Landmarks Committee public hearing was mailed to property owners within 300 feet of the subject property in accordance with Section 17.65.070(C) of the Zoning Ordinance on Thursday, September 8, 2021.
- 5. A public hearing notice was published in the News Register on Tuesday, September 20, 2022 and Friday, September 23, 2022.
- On September 29, 2022, the Historic Landmarks Committee held a duly noticed public hearing to consider 6. the request.
- 7. At the public hearing on September 29, 2022, the Historic Landmarks Committee chose to continue the public hearing to December 8, 2022. The applicant requested to extend the 120-day decision deadline by 70 days.
- 8. On November 4, 2022, the applicant provided supplemental application materials based on the requests from the Historic Landmarks Committee.
- 9. On December 1, 2022, the applicant requested, with the concurrence of city staff, to continue the public hearing from December 8, 2022, to January 5, 2023, and to extend the 120-day decision deadline by an additional 30 days for a total extension of 100 days.
- 10. On December 8, the Historic Landmarks Committee continued the public hearing to January 5, 2023.
- 11. On December 15, 2022, and December 19, 2022, the applicant provided supplemental materials per the request of city staff.
- 12. On January 5, 2023, the Historic Landmarks Committee hosted a public hearing, closed the public hearing, deliberated, and rendered a decision.

VI. FINDINGS OF FACT – GENERAL FINDINGS

- 1. **Location:** 619 NE Third Street. The resource is located at the property that is identified as Tax Lot 4201, Section 21BC, T. 4 S., R. 4 W., W.M.
- 2. **Size:** The subject site and property is approximately 6,000 square feet.
- 3. **Comprehensive Plan Map Designation:** Commercial
- 4. **Zoning:** C-3, General Commercial
- 5. Overlay Zones/Special Districts: Downtown Overlay District, Section 17.59 of the McMinnville Municipal Code.
- Current Use: Office 6.

- Application and Attachments (Provided August 9, 2022) Attachment 1: Supplemental Materials (Provided November 4, 2022) Supplemental Materials (Provided December 15, 2022, and December 19, 2022) Attachment 2: Department/Agency Comments
- Attachment 3: Public Testimony

- a. Historic Resources: Historic Resources Inventory Resource Number D876.
- b. **Other:** Secondary Significant Contributing resource, McMinnville National Register of Historic Places Downtown Historic District

Page 24

8. **Other Features:** The building is property tight with no setbacks, one story, unreinforced brick.

9. Utilities:

- a. Water: Water service is available to the subject site.
- b. Electric: Power service is available to the subject site.
- c. Sewer: Sanitary sewer service is available to the subject site.
- 10. **Transportation:** The site is located on the northern side of Third Street in the middle of the block between Ford and Galloway Streets. Third Street is a major collector in the McMinnville Transportation System Plan.

VII. CONCLUSIONARY FINDINGS:

The Conclusionary Findings are the findings regarding consistency with the applicable criteria for the application. The applicable criteria for a Certificate of Approval for Demolition are specified in Section 17.65.050 of the McMinnville Municipal Code and Oregon Administrative Rule, Chapter 660 Division 23: Procedures and Requirements for Complying with Goal 5.

In addition, the goals, policies, and proposals in Volume II of the Comprehensive Plan are to be applied to all land use decisions as criteria for approval, denial, or modification of the proposed request. Goals and policies are mandated; all land use decisions must conform to the applicable goals and policies of Volume II. "Proposals" specified in Volume II are not mandated but are to be undertaken in relation to all applicable land use requests.

Compliance with Oregon State Land Use Goals:

OAR Chapter 660, Division 23, Procedures and Requirements for Complying with Goal 5:

(1) For purposes of this rule, the following definitions apply:

- (a) "Demolition" means any act that destroys, removes, or relocates, in whole or part, a significant historic resource such that its historic, cultural, or architectural character and significance is lost. This definition applies directly to local land use decisions regarding a National Register Resource. This definition applies directly to other local land use decisions regarding a historic resource unless the local comprehensive plan or land use regulations contain a different definition.
- (b) "Designation" is a decision by a local government to include a significant resource on the resource list.
- (c) "Historic context statement" is an element of a comprehensive plan that describes the important broad patterns of historical development in a community and its region during a specified time period. It also identifies historic resources that are representative of the important broad patterns of historical development.
- (d) "Historic preservation plan" is an element of a comprehensive plan that contains the local government's goals and policies for historic resource preservation and the processes for creating and amending the program to achieve the goal.

Attachments: (Located at <u>Gwendolyn Hotel (HL 6-22, HL 7-22, HL 8-22, and DDR 2-22) - 609, 611 and 619 NE Third Street |</u> <u>McMinnville Oregon</u> and on file with the Planning Department)

- (e) "Historic resources" are those buildings, structures, objects, sites, or districts that potentially have a significant relationship to events or conditions of the human past.
- (f) "Locally significant historic resource" means a building, structure, object, site, or district deemed by a local government to be a significant resource according to the requirements of this division and criteria in the comprehensive plan.
- (g) "National Register Resource" means buildings, structures, objects, sites, or districts listed in the National Register of Historic Places pursuant to the National Historic Preservation Act of 1966 (PL 89-665; 16 U.S.C. 470).
- (h) "Owner":
 - (A) Means the owner of fee title to the property as shown in the deed records of the county where the property is located; or
 - (B) Means the purchaser under a land sale contract, if there is a recorded land sale contract in force for the property; or
 - (C) Means, if the property is owned by the trustee of a revocable trust, the settlor of a revocable trust, except that when the trust becomes irrevocable only the trustee is the owner; and
 - (D) Does not include individuals, partnerships, corporations or public agencies holding easements or less than fee interests (including leaseholds) of any nature; or
 - (E) Means, for a locally significant historic resource with multiple owners, including a district, a simple majority of owners as defined in (A)-(D).
 - (F) Means, for National Register Resources, the same as defined in 36 CFR 60.3(k).
- (i) "Protect" means to require local government review of applications for demolition, relocation, or major exterior alteration of a historic resource, or to delay approval of, or deny, permits for these actions in order to provide opportunities for continued preservation.
- (j) "Significant historic resource" means a locally significant historic resource or a National Register Resource.
- (2) Relationship of Historic Resource Protection to the Standard Goal 5 Process.
 - (a) Local governments are not required to amend acknowledged plans or land use regulations in order to provide new or amended inventories, resource lists or programs regarding historic resources, except as specified in section (8). Local governments are encouraged to inventory and designate historic resources and must adopt historic preservation regulations to protect significant historic resources.
 - (b) The requirements of the standard Goal 5 process in <u>OAR 660-023-0030 (Inventory</u> <u>Process</u>) through <u>660-023-0050 (Programs to Achieve Goal 5</u>), in conjunction with the requirements of this rule, apply when local governments choose to amend acknowledged historic preservation plans and regulations.
 - (c) Local governments are not required to apply the ESEE process pursuant to <u>OAR 660-023-0040 (ESEE</u> <u>Decision Process</u>) in order to determine a program to protect historic resources.

APPLICANT'S RESPONSE: None.

FINDING: NOT APPLICABLE.

(3) Comprehensive Plan Contents. Local comprehensive plans should foster and encourage the preservation, management, and enhancement of significant historic resources within the jurisdiction in a manner conforming with, but not limited by, the provisions of <u>ORS 358.605 (Legislative findings)</u>. In developing local historic preservation programs, local governments should follow the recommendations in the Secretary of the Interior's Standards and Guidelines for Archeology and Historic Preservation, produced by the National

Attachments: (Located at <u>Gwendolyn Hotel (HL 6-22, HL 7-22, HL 8-22, and DDR 2-22) - 609, 611 and 619 NE Third Street |</u> <u>McMinnville Oregon</u> and on file with the Planning Department)

Park Service. Local governments should develop a local historic context statement and adopt a historic preservation plan and a historic preservation ordinance in conjunction with inventorying historic resources.

- (4) Inventorying Historic Resources. When a local government chooses to inventory historic resources, it must do so pursuant to <u>OAR 660-023-0030 (Inventory Process)</u>, this section, and sections
- (5) through (7).Local governments are encouraged to provide opportunities for community-wide participation as part of the inventory process. Local governments are encouraged to complete the inventory in a manner that satisfies the requirements for such studies published by the Oregon State Historic Preservation Office and provide the inventory to that office in a format compatible with the Oregon Historic Sites Database.
- (5) Evaluating and Determining Significance. After a local government completes an inventory of historic resources, it should evaluate which resources on the inventory are significant pursuant to <u>OAR 660-023-0030 (Inventory Process)(4)</u> and this section.
 - (a) The evaluation of significance should be based on the National Register Criteria for Evaluation, historic context statement and historic preservation plan. Criteria may include, but are not limited to, consideration of whether the resource has:
 - (A) Significant association with events that have made a significant contribution to the broad patterns of local, regional, state, or national history;
 - (B) Significant association with the lives of persons significant to local, regional, state, or national history;
 - (C) Distinctive characteristics of a type, period, or method of construction, or represents the work of a master, or possesses high artistic values, or represents a significant and distinguishable entity whose components may lack individual distinction;
 - (D) A high likelihood that, if preserved, would yield information important in prehistory or history; or
 - (E) Relevance within the local historic context and priorities described in the historic preservation plan.
 - (b) Local governments may delegate the determination of locally significant historic resources to a local planning commission or historic resources commission.
- (6) Designating Locally Significant Historic Resources. After inventorying and evaluating the significance of historic resources, if a local government chooses to protect a historic resource, it must adopt or amend a resource list (i.e., "designate" such resources) pursuant to <u>OAR 660-023-0030 (Inventory Process)</u>(5) and this section.
 - (a) The resource list must be adopted or amended as a land use decision.
 - (b) Local governments must allow owners of inventoried historic resources to refuse historic resource designation at any time during the designation process in subsection (a) and must not include a site on a resource list if the owner of the property objects to its designation on the public record. A local government is not required to remove a historic resource from an inventory because an owner refuses to consent to designation.
- (7) Historic Resource Protection Ordinances. Local governments must adopt land use regulations to protect locally significant historic resources designated under section (6). This section replaces <u>OAR 660-023-0050</u> (<u>Programs to Achieve Goal 5</u>). Historic protection ordinances should be consistent with standards and guidelines recommended in the Standards and Guidelines for Archeology and Historic Preservation published by the U.S. Secretary of the Interior, produced by the National Park Service.

APPLICANT'S RESPONSE: None.

- Attachment 1:
 Application and Attachments (Provided August 9, 2022)

 Supplemental Materials (Provided November 4, 2022)

 Supplemental Materials (Provided December 15, 2022, and December 19, 2022)

 Attachment 2:
 Department/Agency Comments
- Attachment 3: Public Testimony

FINDING: SATISFIED. The City of McMinnville has an acknowledged Historic Preservation program, including an adopted Historic Preservation Plan as a supplemental document to the McMinnville Comprehensive Plan, Comprehensive Plan policies, an adopted Historic Resources Inventory that is actively maintained, historic resource protection ordinances, and an appointed Historic Landmarks Committee that administers and manages the historic preservation program, and makes quasi-judicial decisions on historic landmarks land-use decisions.

- (8) National Register Resources are significant historic resources. For these resources, local governments are not required to follow the process described in <u>OAR 660-023-0030 (Inventory Process)</u> through <u>660-023-0050 (Programs to Achieve Goal 5)</u> or sections (4) through (6). Instead, a local government:
 - (a) Must protect National Register Resources, regardless of whether the resources are designated in the local plan or land use regulations, by review of demolition or relocation that includes, at minimum, a public hearing process that results in approval, approval with conditions, or denial and considers the following factors: condition, historic integrity, age, historic significance, value to the community, economic consequences, design or construction rarity, and consistency with and consideration of other policy objectives in the acknowledged comprehensive plan. Local jurisdictions may exclude accessory structures and non-contributing resources within a National Register nomination;

APPLICANT'S RESPONSE: For the reasons explained below, consideration of the several factors addressed herein demonstrates that the value of these buildings to the historic character of the Historic District is relatively low, that the buildings' values with their current or similar uses are very limited and likely insufficient to provide for needed repairs, that the buildings cannot be economically seismically-retrofitted in their current configuration to allow for a hospitality or other adaptive re-use, and that the public interest in preserving them is outweighed by the public and private benefits achieved by construction of the proposed Gwendolyn Hotel..

The above provision requires local governments to consider a number of factors when deciding whether to allow demolition of structures that are located within National Historic Districts. However, the obligation of the City is to consider these factors; the applicant is not required to prove that one or all of them are "met" as would be the case with a mandatory criterion begging a "yes or no" question. Frankton Neighborhood Association v. Hood River County, 25 Or LUBA 386, 395 (1993); Von lubken v. Hood River County, 18 Or LUBA 18, 21-22 (1989). No particular balancing of these factors is required, either. The Historic Landmarks Committee ("HLC") can find (I) that these factors have all been considered with respect to the three buildings proposed for demolition and (2) consideration of these factors supports the Applicant's demolition proposal for each building, which are addressed separately, below.

CITY RESPONSE: Oregon Administrative Rule (OAR) 660-023-0200(1)(g) defines districts listed in the National Register of Historic Places as a National Register Resource, therefore this state rule applies to all properties within the McMinnville Downtown Historic District unless the local jurisdiction has excluded non-contributing resources. Per Section 17.65.040(A)(1) of the McMinnville Municipal Code, accessory structures and non-contributing resources within a National Register of Historic Places nomination are excluded from the Certificate of Approval process. Per Figure 2 of this decision document, 609 NE Third Street is considered a Primary Significant Contributing resource in the McMinnville Downtown Historic District.

FINDING: The City concurs with the Applicant's response that the provision applies but that the administrative rule does not provide any objective standards for how the Historic Landmarks Committee must consider these factors.

Attachments: (Located at <u>Gwendolyn Hotel (HL 6-22, HL 7-22, HL 8-22, and DDR 2-22) - 609, 611 and 619 NE Third Street |</u> <u>McMinnville Oregon</u> and on file with the Planning Department)

OAR 660-023-0200(8)(a) Factors to Consider – Condition of the Property

APPLICANT RESPONSE (Original Application): All three of the buildings are constructed of unreinforced brick. The buildings at 611 and 619 NE 3rd Street have more significant challenges, including interior water damage, a shared wall between the two, and deterioration of the exterior wall.

As noted in the structural report included as Appendix C, the building at 619 NE 3rd Street has rotting bearing points at the roof trusses.

APPLICANT SUPPLEMENTAL RESPONSE (November 4, 2022): The applicant is not requesting demolition of the property due to significant structural issues or imminent public safety hazards. However, additional information from the structural engineer has been provided in response to HLC requests. See Attachment 1.

Attachment 1 – Memo from Jason Dhanens PE SE, Structural Manager, Harper Houf Peterson Righellis Inc. (HHPR) dated November 6, 2022.

Scope Summary:

What follows is a response to the structural components of the City of McMinnville Staff Report dated September 29, 2022. The Staff Report is a response to the information submitted by the design team that contain information prepared by the HHPR Structural Team in relation to the structural condition of the existing buildings. The initial report prepared by HHPR is dated July 29, 2022.

Response:

There is a common comment that is applied to each of the three buildings. This is:

"The structural analysis is very cursory and did not include any load test sites. Without load testing of the unreinforced masonry walls, the structural analysis did not indicate any structural issues that were significant or imminent public safety hazards, the condition of the building is not a significant determining factor requiring the demolition of the property."

- No analysis (structural calculations) was performed and would be premature based upon where we are in the process.
- Given that load testing of specific materials does not determine a building's seismic performance, and for the following additional reasons, HHPR's analysis does not include load testing of brick or other materials. Load testing the brick would be premature at this time and is typically used when the scope is to salvage the building. That scope would involve an ASCE Tier 1 Assessment and Tier 2 Retrofit. Industry knowledge regarding the shear capacity of brick-and-mortar assemblies is that they are known to be low strength in URM buildings, particularly older ones.
- An analysis of unreinforced masonry buildings (URM) is not required at this time to understand and convey the risks associated with URM buildings. We have used our knowledge and expertise as structural design professionals to convey the risks.
- Further, we have referenced FEMA documents below to further convey the risks associated with unreinforced masonry buildings.
- While our work did not find conditions that would require immediate demolition of the building structures, the list of previously presented Emergent Concerns do represent items that, if left unaddressed, could lead to a local failure or a partial collapse of the building structures.
- Items such as these are common across all buildings in that maintenance items, if left unaddressed, can become structural concerns that can lead to significant structural issues for a building. This varies across building type, age and environment. In general, the older the building and the longer without maintenance, the quicker the structural deterioration.

If we were in a position to advise the building owner, we would recommend that these items be addressed in the very near future. While the finding is that "The Historic Resource is not a hazard to the safety of the public," the emergent concerns are significant and should be addressed in the very near future.

APPLICANT SUPPLEMENTAL RESPONSE (December 15, 2022): The property at 619 NE 3rd Street is classified as a "Secondary Significant Contributing" building in the Downton Historic District. Exhibit 1 (Historic Resources Assessment, Architectural Resource Group, November 2022) explains that the property was developed as an automobile garage in 1923. Al all times within the secondary historic period, the property was used as an automobile garage and by 1940 was used as a car dealership. At that time, ground floor building openings included an entry at the westernmost bay, with five windows to the east. Each of these six bays has been modified, including substantial reconfiguration of masonry openings. There were not then, and arc not now, any upper-floor windows. According to Exhibit 1, the ground floor has been significantly modified.

<u>Condition</u>. The HRA notes that the roof and signage are in good condition, but identifies a number of issues:

- o The original white brick of the attic story/parapet remains, although it has been painted. Original unpainted white brick remains visible at the corner of the cast elevation. Significant areas of brick cracking and displacement were observed in the attic story al the southeast comer of the building.
- o Little remains of the original building materials at the ground floor. The original brick moulding at the westernmost opening remains, although the opening has been infilled with a new door.

Attachments: (Located at <u>Gwendolyn Hotel (HL 6-22, HL 7-22, HL 8-22, and DDR 2-22) - 609, 611 and 619 NE Third Street |</u> <u>McMinnville Oregon</u> and on file with the Planning Department)

The HHPR Existing Building Structural Summary (Exhibit 2, Existing Building Structural Summary, HHPR, November 6, 2022) identifies the following structural deficiency in the building:

"The bearing points of the trusses are deteriorated along the west wall and supplemental support has been framed under the trusses. This condition exists at the connection to the 611 Building and is the result of water penetration along the north south valley between the buildings."

Exhibit 2 also notes that there is cracking in the brick facade along the south exterior elevation.

HHPR's initial structural review of the building, dated July 29, 2022 (Exhibit 3), identified the following issues:

- o "The bearing points of the trusses are deteriorated (rotten) along the west wall and supplemental support has been framed under the trusses.
- o This condition exists at the connection to the 611 Building and is the result of water penetration along the north south valley between the buildings.
- o The brick and mortar at south elevation show signs of deterioration and diagonal cracks along the mortar lines.
- o The east wall exterior has significant deterioration and is exposed due to the separation between the 619 Building and the recently constructed building to the east."

CITY RESPONSE: The structural analysis does not indicate any structural issues that were significant or imminent public safety hazards, the condition of the building is not a significant determining factor requiring demolition of the property by itself as a factor.

The structural analysis focuses on maintenance issues that are compromising the structural integrity of the building and the overall structural integrity of all historic unreinforced masonry buildings. This would assume that all historic unreinforced masonry buildings that have not been maintained adequately are justification for demolition of historic resources.

The Structural Report, provided by Harper Houf Peterson Righellis Inc. (HHPR) dated July 29, 2022, provides an existing condition report of 609, 611, and 619 Third Street. It points out observed structural issues and concludes with emergent concerns.

Emergent Concerns

- Building 609 previously noted truss node that is out of plane over 6 inches
- Building 611 previously noted missing beams intended to spread load across floor below
- Building 619 previously noted rotten bearing condition at truss
- All Buildings previously noted overall condition of brick and mortar in locations in each building

Below is the detail on the rotten bearing condition at truss.

Attachments: (Located at <u>Gwendolyn Hotel (HL 6-22, HL 7-22, HL 8-22, and DDR 2-22) - 609, 611 and 619 NE Third Street</u> <u>McMinnville Oregon</u> and on file with the Planning Department)

- The bearing points of the trusses are deteriorated along the west wall and supplemental support has been framed under the trusses (see Image 8 and 9)
- This condition exists at the connection to the 611 Building and is the result of water penetration along the north south valley between the building



The report also examines three options for preserving the historic resources: 1) retain existing buildings and construct a new hotel over the top of the existing buildings; 2) retain and maintain the existing buildings, and relocate the existing buildings.

The report concludes that the first option to construct a new hotel over the top of the existing buildings would require a complete seismic and structural upgrade to the buildings, and would be problematic relative to the placement of needed structural supports in the existing buildings.

The second option to retain and maintain the existing buildings would require investment in general maintenance, repair and remediation of the spaces as well as repair of the emergent concerns described above.

And the third option to relocate the three buildings is impractical due to the unreinforced masonry structure of the buildings.

Attachments: (Located at <u>Gwendolyn Hotel (HL 6-22, HL 7-22, HL 8-22, and DDR 2-22) - 609, 611 and 619 NE Third Street |</u> <u>McMinnville Oregon</u> and on file with the Planning Department)

APPLICANT RESPONSE (Original Application): According to the HRI, the building at 619 NE 3rd Street (referred to as 641 East Third Street in the HRI and the National Register nomination) was constructed between 1912 and 1928, and was therefore classified as a Secondary Significant Contributing structure. The Oregon Historic Sites Database notes the date of construction as 1923 with a secondary construction date of 1975.

The HRI statement indicated that the building was constructed to house hardware and farm implements, but also notes that it has always accommodated garages. The HRI image shows a large garage entrance on the left side of the building and an enclosed storefront on the east side of the building.



619 NE 3rd Street in 1983

Source: City of McMinnville Historic Resources Survey, 1983.

Attachments: (Located at <u>Gwendolyn Hotel (HL 6-22, HL 7-22, HL 8-22, and DDR 2-22) - 609, 611 and 619 NE Third Street |</u> <u>McMinnville Oregon</u> and on file with the Planning Department)

Since 1983, the left side garage entrance has been enclosed to create another storefront. An awning has been added to the entrance, and the facade has been painted. According to the 1987 National Register nomination, the transom windows have been painted.



619 NE 3rd Street in 2014

Given the significant alterations since the time of its construction, the Committee can find that the building no longer retains historic integrity.

APPLICANT SUPPLEMENTAL RESPONSE (December 15, 2022): Historic Integrity. In this context, the "Historic Integrity" of the building refers to features that existed within the date range of secondary significance. While the building is largely in the same configuration as it was in 1983 when the Historic District was established, the Historic District Nominating Form did not identify any period after 1937 as historically significant; therefore, features added after that date are not considered historically significant.

As explained in Exhibit 1 (Historic Resources Assessment, Architectural Resource Group, November 2022) and the Staff Report, the historic integrity of the building has been substantially compromised since it was originally constructed, principally due to:

Insertion of paired doors with wood trim elements in westernmost bay. ο

Application and Attachments (Provided August 9, 2022) Attachment 1: Supplemental Materials (Provided November 4, 2022) Supplemental Materials (Provided December 15, 2022, and December 19, 2022) Attachment 2: Department/Agency Comments

Attachments: (Located at Gwendolyn Hotel (HL 6-22, HL 7-22, HL 8-22, and DDR 2-22) - 609, 611 and 619 NE Third Street | <u>McMinnville Oregon</u> and on file with the Planning Department)

- o Removal of all five windows and window openings that were originally east of the westernmost bay (four have been replaced with two double-wide storefront windows and one has been replaced with a door with sidelights and awning).
- o White brick has been painted.

Exhibit I (Historic Resources Assessment, Architectural Resource Group, November 2022) goes on to identify the following "character defining features" confirmed to be remaining with the building¹ include the following:

- o Brick cladding.
- o Flat parapet with corbelled cornice and six bays articulated by seven pilasters.
- o Metal flue at southeast corner of building.
- o The original wood brick mould and protective bollards at the westernmost opening (wood posts, entry and transom at this location are not original).
- o Wood trusses spanning east-west over the width of the interior space.

Note that the report, while helpful, does not address "historic integrity" specifically but only "character defining features."

The photo and caption from the HRA is illustrative of the magnitude of the alterations of the building from its characteristics during the period of signilicance:

¹ The HRA also lists the building's massing, flat roof, and structural members as "character-defining features," but loss of these features would only occur if the building had been demolished to some extent or added on to, and are not properly considered part of the building's "historic integrity," as they indicate no more than that the building still exists with the same number of stories. Indeed, all of these characteristics would be the same even if the building had been gutted and refinished entirely. Regardless, the above factor concerns "historic integrity," not "character defining features."

Attachments: (Located at <u>Gwendolyn Hotel (HL 6-22, HL 7-22, HL 8-22, and DDR 2-22) - 609, 611 and 619 NE Third Street |</u> <u>McMinnville Oregon</u> and on file with the Planning Department)

Attachment 3: Public Testimony



By the time of this 1983 historic survey photograph, the window to the east of the double-wide opening had been converted to an entry and the windows in the two easternmost bays had been replaced with a storefront window spanning both bays (Historic Resources Survey, City of McMinnville, Yamhill County, Oregon).

CITY RESPONSE: It appears that historic integrity is significantly compromised. The City agrees that the identification of primary and secondary contributing resources in the 1987 McMinnville Downtown National Register of Historic Places Historic District was based primarily on the estimated age of the structure and not the historic integrity of the extant structure. The City also agrees that the structure underwent significant modifications when the automobile bays were modified into storefronts (*See Figure 5, Series of Sanborn Maps and Figure 6, Series of Photos in this decision document*), however the parapet is still, for the most part, intact per the original building.

The HRA report clearly states that all three properties are important in terms of historic significance as they represent the time period of the McMinnville National Register of Historic Places Historic District context statement relative to the emergence of automobile transportation in McMinnville. It then describes that a building's historic integrity is different from its historic significance and is reflective of the materials, form and massing that are original to the building from the time period of its significance.

For 619 NE Third Street, little remains at the ground floor of the original materials and configuration. The parapet remains intact and the sign on the side has been restored/replicated.




Current view of 619 NE 3rd Street (ARG, October 2022). Paired doors with wood trim elements have been inserted into the westernmost bay, while the formerly double-wide opening has been replaced with a storefront window matching the window in the easternmost bays.



619 NE 3rd Street, Southwest corner, showing restored signage at east elevation (ARG, October 2022).

Attachments: (Located at <u>Gwendolyn Hotel (HL 6-22, HL 7-22, HL 8-22, and DDR 2-22) - 609, 611 and 619 NE Third Street |</u> <u>McMinnville Oregon</u> and on file with the Planning Department)

However, as the applicant points out, the historic integrity is based on the historic context of the National Register of Historic Places nomination which identified the emergence of the automobile industry for the historic context and integrity of this property. Unfortunately, the most significant changes to this property is the original ground floor that have been removed and modified.



1927 photograph showing the original configuration of 619 NE 3rd Street (News-Register Publishing Co).

OAR 660-023-0200(8)(a) Factors to Consider – Age of the Property

APPLICANT RESPONSE (Original Application): As noted, the building at 609 NE 3rd Street was constructed in 1904 and is 118 years old. The building at 619 NE 3rd Street was constructed in 1920 and is 102 years old. The building at 619 NE 3rd Street was constructed in 1923 and is 99 years old.

As noted in the structural report included as Appendix C, all three buildings are showing signs of their age.

APPLICANT SUPPLEMENTAL RESPONSE (December 15, 2022): <u>Age.</u> The Historic District Nominating Form identifies its construction year as 1923.

Attachments: (Located at <u>Gwendolyn Hotel (HL 6-22, HL 7-22, HL 8-22, and DDR 2-22) - 609, 611 and 619 NE Third Street</u> <u>McMinnville Oregon</u> and on file with the Planning Department)

CITY RESPONSE: The date of construction falls within the historic context statement of the McMinnville National Register of Historic Places context statement. However, the modifications are significant.



Photo: 1927, 4 years after construction

Current Structure

OAR 660-023-0200(8)(a) Factors to Consider – Historic Significance of the Property

APPLICANT RESPONSE (Original Application): As described in the McMinnville Historic Preservation Plan (Ord. 5068), the HRI defined the historic resource classes in the following way:

- Distinctive: Resources outstanding for architectural or historic reasons and potentially worthy of nomination to the National Register of Historic Places.
- Significant: Resources of recognized importance to the City due to historical association or architectural integrity, uniqueness, or quality.
- Contributory: Resources not in and of themselves of major significance, but which enhance the overall historic character of the neighborhood or City. Removal or alteration would have a deleterious effect on the quality of historic continuity experienced in the community.
- Environmental: This category includes all resources surveyed that were not classified as distinctive, significant, or contributory. The resources comprise an historic context within the community.

As noted in the 1987 National Register nomination, buildings on the McMinnville HRI were classified based on the building date, building style, type and number of alterations, building setback, and roof shape. At the time, there were 52 contributing (Primary and Secondary) and 14 non-contributing buildings in the district.

The National Register nomination describes the categories as such:

Attachments: (Located at <u>Gwendolyn Hotel (HL 6-22, HL 7-22, HL 8-22, and DDR 2-22) - 609, 611 and 619 NE Third Street |</u> <u>McMinnville Oregon</u> and on file with the Planning Department)

- 1. Primary Significant Contributing: Structures are classified as Primary Significant if they were built on or before 1912, or reflect the building styles, traditions, or patterns of structures typically constructed before this date. These buildings represent the primary period of construction and development in downtown McMinnville from initial settlement in 1881 to 1912, when city improvements and use of the Oregon Electric and Southern Pacific Railroad service prompted new construction in the downtown area.
- 2. Secondary Significant Contributing: Structures are classified as Secondary Significant if they were built in or between 1913 and 1937. These buildings represent the secondary period of construction and development from the increase of city improvements and auto traffic.
- 3. Historic Non-Contributing: Structures are classified as Historic Non-Contributing if they were built either during the primary or secondary periods of construction but have been so altered over time that their contributing elements (siding, windows, massing, entrances, and roof) have been lost or concealed. If their contributing elements were restored, these buildings could be reclassified as Primary of [sic] Secondary Significant.
- 4. Compatible Non-Historic and Non-Contributing: Structures are classified as Compatible Non-Contributing if they were built after 1937 (When the nomination was being prepared in 1987, buildings constructed in 1937 were then 50 years old and met the threshold for National Register eligibility). but are compatible architecturally (i.e. scale, materials, use) with the significant structures and the historic character of the district.
- 5. Non-Compatible Non-Contributing: Structures are classified as Non-Compatible Non-Contributing if they were built after 1937 and are incompatible architecturally (i.e. scale, materials, and use) with the significant structures and the historic character of the District.
- 6. Vacant: Properties are classified as Vacant if there are no buildings sited on them (i.e., vacant lots, alleys, parking lots).

The HRI statements of historical significance do not provide any detail about why the buildings were classified as Primary or Secondary resources, aside from the date of construction, so it is difficult to determine what features of the buildings warranted their classification. Arguably, as described below, each of these buildings could have met the criteria for designation as Historic Non-Contributing buildings, as they met the age threshold but had been substantially altered prior to their HRI designations.

The building at 619 NE 3rd Street has been substantially altered since its HRI designation. The applicant was unable to locate earlier photos of the building, perhaps because this end of 3rd Street consists of more modest and utilitarian structures than the more detailed Italianate buildings north of Ford Street. The 1940 News-Register photo appears to show an open garage entrance on the left side of the building and a storefront with transom windows on the east side of the building, with the entrance in the center. At some point after 1983, the garage bay was enclosed and converted to storefront/office area and faux transom windows were installed. While the renovation has resulted in an attractive and functional building, it has fully altered the façade.

APPLICANT SUPPLEMENTAL RESPONSE (December 15, 2022): <u>Historic Significance.</u> The City's Historic District's 1983 statement of historic significance is as follows:

This building is a one story brick structure facing south on Third street and extending north the entire depth of the block with a similar elevation on Fourth. A flat roof is concealed by parapet walls on either end and the facades each have seven stepped forward piers and corbelled cornice lines. The south facade has a large window and three doors. Two of them are large enough to accomodate automobiles. Three low gabled projection creating a partial second story, protrude from the roof toward the rear. The building has always accommodated garages.

"Historic Significance" is not defined in OAR 660-033-023. However, OAR 660-033-023(5)(a) explains that the "evaluation of significance" should be based on the following²:

"(A) Significant association with events that have made a significant contribution to the broad patterns of local. regional, state, or national history;

(B) Significant association with the lives of persons significant to local, regional, state, or national history;

(C) Distinctive characteristics of a type. period, or method of construction, or represents the work of a master, or possesses high artistic values, or represents a significant and distinguishable entity whose components may lack individual distinction;

(D) A high likelihood that, if preserved, would yield information. important in prehistory or history; or

(E) Relevance within the local historic context and priorities described in the historic preservation plan. "

With respect to (A), the Historic District's significance statement does not connect the building with any significant events. With respect to (B), the building is not noted as being associated with any particular person significant to local, regional, state, or national history. With respect to (C), there is no evidence that the building possessed a particularly distinctive or notable design, artistic values, "or represents a significant and distinguishable entity whose components may lack individual distinction." With respect to (D), given the substantial changes to the building significant and its historic use as an automobile garage and car dealership, it does not "yield information important in prehistory or history."

Attachment 1:Application and Attachments (Provided August 9, 2022)
Supplemental Materials (Provided November 4, 2022)
Supplemental Materials (Provided December 15, 2022, and December 19, 2022)Attachment 2:Department/Agency Comments

Attachment 3: Public Testimony

² Note that these are virtually identical to the National Register's "Criteria for Evaluation."

Attachments: (Located at <u>Gwendolyn Hotel (HL 6-22, HL 7-22, HL 8-22, and DDR 2-22) - 609, 611 and 619 NE Third Street |</u> <u>McMinnville Oregon</u> and on file with the Planning Department)

Finally, with respect to (E) the Historic District's nominating form describes the local historic context for primary contributing buildings as follows:

"Structures are classified as Secondary-Significant if they were built in or between 1913 and 1937. These buildings represent the secondary period of construction and development from the increase of city improvements and auto traffic."

All that is required to qualify a building as Secondary-Significant is construction within the date range above. According to its nomination form, the building was included because it was built in 1923.

CITY RESPONSE: Both the National Register of Historic Places and the City of McMinnville have adopted provisions that identify the property as historically significant per the National "Register of Historic Places McMinnville Historic District nomination and the City of McMinnville's classification of the property as a "D" (Environmental) historic resource on the McMinnville Historic Landmarks Inventory. Albeit the local "D" classification is the lowest classification of resources on the McMinnville Historic Landmarks Inventory.

Although, if reviewed now, the property could be classified differently, that does not negate the policy action that has occurred. With that said, the assigned historic significance is not a standalone factor for preservation or demolition.

The McMinnville Downtown Historic District National Register of Historic Places nomination provides the following as the overall summary of the statement of significance for the historic district for a time period of 1880 – 1937.

The McMinnville Historic District is an area of approximately 15 acres in which the unifying theme represented by the 51 contributing buildings is the parallel development of commerce and railroad and highway transportation in the bustling Willamette Valley farming community and county seat between 1880 and 1937. The district meets National Register Criteria A and C in the context of local history as the place where the community's largest, best preserved and most noteworthy historic commercial buildings are concentrated. The district extends 6½ blocks along Third Street, historically the main, east-west stem of the business district. Buildings along Third Street represent several phases of development but have a marked cohesion by virtue of their density, common scale, materials and overall design elements. While ground story storefronts have been altered over the years, distinguishing features of the upper stories are intact and provide visual continuity. Descendents of many of the community's early settlers are owners of property or businesses within the district today.

(McMinnville Downtown Historic District, Section Number 8, Page 1)

The McMinnville Historic Preservation Plan discusses has the following language for the historic context of McMinnville's historic resources for the time period that most influenced the building at 619 NE Third Street:

Motor Age, Boom and Bust (1903-1940)

This period marked the arrival of the automobile. Most of the garages added to the houses surveyed were built during this period. The city was amid a massive population growth extending from 1900 through 1910 and increased prosperity with industrial growth provided jobs and steady wages. By 1914 a spur from the main interurban railroad corridor along the Willamette Valley linked the city with Portland and cities to the south. Building construction grew considerably from 1900 to 1909 relative to pre-1900 construction, and then nearly doubled during the 1910s.⁵

Population growth continued between 1910 and 1940, increasing from 2,767 in 1920 to 3,706 in 1940.⁶ New industries established in the city and surrounding area included including a small foundry, a machine shop, a planning mill, a creamery, and an incandescent and arc light factory. The launch of Prohibition in 1919 devastated the hops industry, the area's second-most profitable crop, motivating farmers to diversify their products to include legumes, clover, and animal products.

(McMinnvIlle Historic Preservation Plan, page 16)

619 NE Third Street is not listed as a building as exemplary of this time period.

Commercial buildings from this period of construction (1913-1937) include:

- 226 E 3rd Street (ca. 1913), Commercial style
- 225 E 3rd Street (1918), Commercial style
- Spence Building, 425 E 3rd Street (1925), Commercial style
- 236 E 3rd Street (ca. 1930), Commercial style

(McMinnvIlle Historic Preservation Plan, page 18)

However, based on the methodology at the time (which appears to be relative to primarily the date the building was originally constructed and not the historic integrity of the building or how much the building actually reflects its original architecture), the subject property is listed as a "Secondary Significant Contributing" property in the McMinnville Downtown Historic District National Register of Historic Places nomination and is identified as an "Environmental" resource on the McMinnville Historic Resources Inventory, the lowest level of historic significance.

As discussed above, the historic integrity of the building has been significantly modified since its original construction.

OAR 660-023-0200(8)(a) Factors to Consider – Value to the Community

APPLICANT RESPONSE (Original Application): The value the buildings current(ly) provide to the community include providing a consistent edge along historic 3rd Street corridor, jobs for officebased employees, and a reminder of the community's past. The buildings provide minimal streetlevel activation due to their uses as offices, and deferred maintenance of the buildings has resulted in interior and exterior damage as noted in the structural report included as Appendix C.

The proposed development provides the same value to the community, and additional values. The building retains the 0 ft. setback along 3rd and Ford streets to provide a continuous street wall in accordance with historic downtown development patterns. The ground floor will be activated by retail and restaurant uses, and outdoor seating is anticipated to create a lively atmosphere during the warmer months. The new building will be energy- efficient and modern while nodding to the historic structures surrounding it. It will also provide employment for approximately 60 people, more than three times as many people currently employed on the site.

APPLICANT SUPPLEMENTAL RESPONSE (December 15, 2022): <u>Value to the Community.</u> Within living memory the building has been used as an automotive repair shop, car dealership, and small retail spaces. The building is not associated with any particularly meaningful community history, has never been used as a community gathering place, and does not appear to have any value to the community beyond its inclusion in the Historic District.

CITY RESPONSE: Balancing the assumptions that the subject structure does not retain much historic integrity, and is financially infeasible to rehabilitate, the replacement project has more value to the community than the preservation of the building.

619 NE Third Street does not appear to have the historic integrity or historic significance that many believe that it has due to the amount of modifications that have occurred. The City has received several letters from the public asking to save the historic properties. 619 NE Third Street is part of the historic building fabric of Third Street in McMinnville, a built environment which collectively has a lot of value to the community. Any replacement project would need to be able to become an asset to that built environment and not a disrupter. Presumably the downtown overlay district design standards was developed to ensure that infill on Third Street would compliment the existing built environment. And any replacement project would need to comply with those design standards (Section 17.59 of the McMinnville Municipal Code.

The applicant provided a cost analysis in their application that indicates that the cost of rehabilitating the structure and the return yield on the square footage of the rehabilitated space would not be financed as the project would not yield a positive return for 40 years.

The applicant has indicated that this cost to fully renovate the buildings would be approximately

\$12,025,000 inclusive of land cost, soft costs, and hard costs. Tenant improvements would cost an additional \$35 per sq. ft, for a total project cost of \$12,806,200. The achievable rents would be \$25 per sq. ft., with approximately 22,320 sq. ft. of rentable area, or \$558,000 effective gross income per year. Operating expenses are assumed at 38 percent of gross income, along with mortgage loan interest. The net operating income (NOI) including debt service would be (\$111,861) a year, or a loss of \$111,861 each year.

In this scenario, it would take the project approximately 40 years to recoup the initial rehabilitation cost and start making a profit. This would be unable to receive funding from a bank or investor and therefore is highly unlikely, if not impossible.

(Application Narrative, page 3)

The costs to rehabilitate the building will require higher lease rates than are currently in the McMinnville downtown market, which will either significantly impact the local lease market downtown negatively impacting existing businesses downtown or prevent a rehabilitation project from moving forward leading to further deterioration of the building. A hotel with revitalized ground floor commercial space will generate a downtown consumer market for downtown businesses and create more vitality on the street. The project will need to meet the Downtown Design Overlay District code criteria for new construction, including mimicking the character and scale of the existing structures downtown.

OAR 660-023-0200(8)(a) Factors to Consider – Economic Consequences

APPLICANT RESPONSE: The economic consequences of retaining the structures include cost, activity, and employment. The current use of all three buildings is office, which is a low activity use on McMinnville's main commercial street.

Theoretically one or more of the buildings could be renovated to house a more active use that made a greater contribution to the streetscape. However, most alternative uses would require seismic upgrades to meet current building code at a significant out-of-pocket cost. It is reasonable to assume that if the current property owners had the means or desire to make those upgrades, they would have done so. The office uses occupying these buildings are low-intensity and do not attract foot traffic. Typically, people visit offices to work or by appointment to meet with those working within. Though office employees will eat at nearby restaurants and coffee shops, many downtowns prefer to have office uses located on upper floors to allow more active uses at the street level.

The economic consequences of removing the structures are largely positive. Approximately 20 people are employed in the existing buildings. The Gwendolyn Hotel is expected to employ approximately 60 people, in addition to employees of the ground floor restaurant and retail uses. These employees will also eat at nearby restaurants and shop at nearby stores, while the street level will be activated.

In addition, the new hotel will pay the City's lodging tax and the value of the development will be much greater than the existing development, which will result in increased property tax revenue to support urban renewal area activities. There will be new lodging options in downtown McMinnville that are expected to draw visitors from the Portland metro region and beyond. These visitors will contribute to the economic vitality of downtown McMinnville and nearby areas.

CITY RESPONSE: The replacement plan for a multi-story hotel and ground floor retail would benefit McMinnville economically. McMinnville needs more Class A office space, especially in its city center. However, due to long-term disinvestment in the second story of this building the costs of stabilizing the building and providing Class A office space is more than the market will bear which would lead to continued disinvestment in the second story and no office vitality outside of the ground floor. A hotel and ground floor commercial space would not be detrimental to McMinnville economically, as the downtown economy is emerging as a tourism destination, with tourists and local residents combining to support local food and beverage establishments and retail boutiques. In recent years, several lodging enterprises in downtown McMinnville have flourished and contributed positively to the overall economy of McMinnville.

OAR 660-023-0200(8)(a) Factors to Consider – Design or Construction Rarity

APPLICANT RESPONSE (Original Application): Each of the buildings is fairly utilitarian in design and are not identified as examples of rare design or construction in the HRI or the National Register nomination. They are modest, functional structures that have been significantly altered over the years.

According to the McMinnville Historic Preservation Plan (Ord. 5068), as of May 2018 there were 558 properties listed on the HRI at the top three levels (Distinctive, Significant, and Contributing). Sixty-nine (or 12 percent) were classified as Distinctive; 200^3 (or 36 percent) were listed as Significant and 289 (or 52 percent) were listed as Contributory. Therefore, as none of the buildings proposed for demolition are listed as Distinctive, they are not rare structures within the City.

APPLICANT SUPPLEMENTAL RESPONSE (December 15, 2022): The building is not identified as being rare at all in terms of design or construction.

CITY RESPONSE: 619 NE Third Street does not possess any specific design or construction standard that would be described as rare or significant for McMinnville.

<u>OAR 660-023-0200(8)(a) Factors to Consider – Consistency and Consideration of other Policy Objectives</u> in the Comprehensive Plan.U

APPLICANT RESPONSE: Other relevant policy objectives of the McMinnville Comprehensive Plan include cultural, historical, and educational resources; economic development policies; and energy policies. Each of these policies is addressed in more detail in Section 5 of this narrative.

The relevant cultural and historical resource policies of Comprehensive Plan Chapter II include:

Goal III 2: To preserve and protect sites, structures, areas, and Objects of historical, cultural, architectural, or Archaeological significance to the city of McMinnville.

The relevant economic development policies of Comprehensive Plan Chapter IV include:

Goal IV 1: To encourage the continued growth and diversification of McMinnville's economy in order to enhance the general well-being of the community and provide employment opportunities for its citizens.

Goal IV 2: To encourage the continued growth of McMinnville as the commercial center of Yamhill County in order to provide employment opportunities, goods, and services for the city and county residents.

Goal IV 3: To ensure commercial development that maximizes efficiency of land use through utilization of existing commercially designated lands, through appropriately locating future neighborhood-serving and other commercial lands, and discouraging strip development.

Attachments: (Located at <u>Gwendolyn Hotel (HL 6-22, HL 7-22, HL 8-22, and DDR 2-22) - 609, 611 and 619 NE Third Street |</u> <u>McMinnville Oregon</u> and on file with the Planning Department)

Goal IV 4: To promote the downtown as a cultural, administrative, service, and retail center of McMinnville.

The relevant energy policies of Comprehensive Plan Chapter VIII include:

Goal VIII 2: To conserve all forms of energy through utilization of Land use planning tools.

178.00 The City of McMinnville shall encourage a compact urban development pattern to provide for conservation of all forms of energy.

179.00 The City of McMinnville shall amend pertinent ordinances to allow for design techniques which increase the efficient utilization of land and energy. Areas to examine shall include, but not be limited to:

- 1. The zoning ordinance requirements, including density, lot areas, and setbacks to increase utilizable space in lots, while maintaining health and safety standards.
- 2. The geographic placement of various uses (commercial, industrial, residential) on the Comprehensive Plan Map to encourage energy-efficient locations.

[...]

180.50 The City of McMinnville supports local sustainability and endorses the utilization of proven and innovative energy efficient design and construction technologies to reduce building heat-gain, lower energy consumption, and lessen pollutant output. (Ord. 4903, December 9, 2008)

Collectively, these policies call for balancing the protection of important historic and cultural resources with the efficient use of limited land within existing commercial centers, including downtown, and further establishing downtown as the cultural, employment, and retail center of McMinnville.

The subject site is currently occupied by three heavily altered low-rise buildings that are underutilized in terms of floor area, employment, and services. New construction on this site would advance all the City's Comprehensive Plan goals while avoiding negative impacts to "Distinctive" buildings elsewhere in the downtown.

CITY RESPONSE: Please see below for a discussion of compliance with the City o **McMinnville's Comprehensive Plan policies.** In summary, the proposed demolition of 619 NE Third Street does not meet the City's Comprehensive Plan goals for preservation of historic resources, however the demolition of the subject structure coupled with the redevelopment of the site does meet many of the City's economic development comprehensive plan policies.

OAR 660-023-0200, Section 8(a):

OVERALL FINDING, SATISFIED WITH CONDITION OF APPROVAL: OAR 660-023-0200, Section 8(a) does apply to this land-use application. OAR 660-023-0200, Section 8(a) states that the following factors must be considered when making a decision to approve, approve with conditions or deny an application for a historic resource on the National Register of Historic Places: condition, historic integrity, age, historic significance, value to the community, economic consequences, design or construction rarity, and consistency with and consideration of other policy

Attachments: (Located at <u>Gwendolyn Hotel (HL 6-22, HL 7-22, HL 8-22, and DDR 2-22) - 609, 611 and 619 NE Third Street |</u> <u>McMinnville Oregon</u> and on file with the Planning Department)

Attachment 1:
 Application and Attachments (Provided August 9, 2022)

 Supplemental Materials (Provided November 4, 2022)

 Supplemental Materials (Provided December 15, 2022, and December 19, 2022)

 Attachment 2:
 Department/Agency Comments

 Attachment 3:
 Public Testimony

objectives in the acknowledged comprehensive plan. But OAR 660-023-0200, Section 8(a) does not provide clear and objective criteria as to how to consider the factors and how many factors need to support an approval, approval with conditions or denial. Per the analysis above, 619 NE Third Street does not appear to be in bad structural condition and has lost all of its historic integrity on the ground floor, however the second floor and roofline appear to be historically original to the building. The value to the community could be described in two ways – historic value and overall value.

However, some of the factors are dependent upon a redevelopment plan that fits within the existing Third Street built environment as a complimentary attraction and asset and not a disrupter. The City of McMinnville has adopted Design Guidelines and Standards for New Construction in the Downtown Overlay District (Section 17.59 of the McMinnville Municipal Code), as a means to ensure that new development will build upon the overall sense of place on Third Street. A condition of approval needs to be established that the demolition of 619 NE Third Street will not be approved without the successful approval of a replacement plan for the site that meets all of the city's local regulations, state regulations and federal regulations.

CONDITION OF APPROVAL #1: The Certificate of Approval for Demolition of 619 NE Third Street is contingent upon a replacement project that meets all of the city's local regulations, state regulations, and federal regulations, including DEQ requirements, directions and guidance related to any DEQ LUST case contained in a Contaminated Media Management Plan (CMMP) or instrument such as an Easement and Equitable Servitudes. A demolition permit will not be issued until that has been established. The penalty for demolition without a permit will be equal to the real market value of the most recent assessor's statement for both the structure and the land paid to the City's Historic Preservation Fund. This will be assessed annually until the property is successfully redeveloped.

OAR 660-023-0200, Section 8

(b) May apply additional protection measures. for a National Register Resource listed in the National Register of Historic Places after the effective date of this rule, additional protection measures may be applied only upon considering, at a public hearing, the historic characteristics identified in the National Register nomination; the historic significance of the resource; the relationship to the historic context statement and historic preservation plan contained in the comprehensive plan, if they exist; the goals and policies in the comprehensive plan; and the effects of the additional protection measures on the ability of property owners to maintain and modify features of their property. Protection measures applied by a local government to a National Register resource listed before the effective date of this rule continue to apply until the local government amends or removes them; and

APPLICANT'S RESPONSE: None.

FINDING: NOT APPLICABLE. The analysis above demonstrates that the structure at 619 NE Third Street does not have significant historic integrity except for in the bulkhead, and the structure does not have a relationship to the historic context statement of the National Register of Historic Places nomination outside of the year in which it was originally built, that would merit a need for additional protection measures outside of the City of McMinnville's Historic Preservation Code, Chapter 17.65 of the McMinnville Municipal Code.

Attachments: (Located at <u>Gwendolyn Hotel (HL 6-22, HL 7-22, HL 8-22, and DDR 2-22) - 609, 611 and 619 NE Third Street |</u> <u>McMinnville Oregon</u> and on file with the Planning Department)

OAR 660-023-0200, Section 8

(c) Must amend its land use regulations to protect National Register Resources in conformity with subsections (a) and (b). Until such regulations are adopted, subsections (a) and (b) shall apply directly to National Register Resources.

APPLICANT'S RESPONSE: The City of McMinnville is in the process of amending its zoning code to comply with these provisions. Until those amendments are effective (anticipated in Summer/Fall 2022) the provisions of this section are applicable.

FINDING: SATISFIED. The City concurs with the applicant's response.

- (9) Removal of a historic resource from a resource list by a local government is a land use decision and is subject to this section.
 - (a) A local government must remove a property from the resource list if the designation was imposed on the property by the local government and the owner at the time of designation:
 - (A) Has retained ownership since the time of the designation, and
 - (B) Can demonstrate that the owner objected to the designation on the public record, or
 - (C) Was not provided an opportunity to object to the designation, and
 - (D) Requests that the local government remove the property from the resource list.
 - (b) Except as provided in subsection (a), a local government may only remove a resource from the resource list if the circumstances in paragraphs (A), (B), or (C) exist.
 - (A) The resource has lost the qualities for which it was originally recognized;
 - (B) Additional information shows that the resource no longer satisfies the criteria for recognition as a historic resource or did not satisfy the criteria for recognition as a historic resource at time of listing;
 - (C) The local building official declares that the resource poses a clear and immediate hazard to public safety and must be demolished to abate the unsafe condition.

APPLICANT'S RESPONSE: None.

FINDING: SATISFIED WITH CONDITON OF APPROVAL #2. If the structure at 619 NE Third Street is demolished it will automatically be removed from the McMinnville Historic Resources Inventory.

CONDITION OF APPROVAL #2: 619 NE Third Street, McMinnville Historic Resource Inventory D876 will be automatically removed from the McMinnville Historic Resource Inventory when the extant structure on the subject property is demolished.

- (10) A local government shall not issue a permit for demolition or modification of a locally significant historic resource during the 120-day period following:
 - (a) The date of the property owner's refusal to consent to the historic resource designation, or
 - (b) The date of an application to demolish or modify the resource if the local government has not designated the locally significant resource under section (6).

APPLICANT'S RESPONSE: None.

FINDING: NOT APPLICABLE. The structure at 619 NE Third Street has already been designated a McMinnville Historic Resource.

Attachments: (Located at <u>Gwendolyn Hotel (HL 6-22, HL 7-22, HL 8-22, and DDR 2-22) - 609, 611 and 619 NE Third Street |</u> <u>McMinnville Oregon</u> and on file with the Planning Department)

Comprehensive Plan Volume II:

The following Goals, Policies, and Proposals from Volume II of the Comprehensive Plan provide criteria applicable to this request:

The implementation of most goals, policies, and proposals as they apply to this application are accomplished through the provisions, procedures, and standards in the city codes and master plans, which are sufficient to adequately address applicable goals, polices, and proposals as they apply to this application.

The following additional findings are made relating to specific Goals and Policies:

GOAL II 1: TO PRESERVE THE QUALITY OF THE AIR, WATER, AND LAND RESOURCES WITHIN THE PLANNING AREA.

2.00 The City of McMinnville shall continue to enforce appropriate development controls on lands with identified building constraints, including, but not limited to, excessive slope, limiting soil characteristics, and natural hazards.

APPLICANT RESPONSE (Original Application): None

APPLICANT RESPONSE (December 15, 2022): A draft Contaminated Media Management Plan (CMMP) that addresses all three properties has been included (Contaminated Media Management Plan, October 13, 2022). The CMMP is a requirement of the Prospective Purchaser Agreement between the Applicant and Oregon Department of Environmental Quality ("DEQ"). As a practical matter, former automotive shops and fuel stations are routinely redeveloped and there is nothing about these buildings that presents a unique risk. The draft CMMP requires removal and safe disposal of any contaminated media (i.e. soil or ground water), and recommends only standard protective measures to mitigate the limited identified risk of petroleum contamination.

This is sufficient to satisfy Goal II of the City's Comprehensive Plan, which implements Statewide Planning Goal 6. Goal 6 requires that the local government establish that there is a reasonable expectation that the use for which land use approval is requested will also be able to comply with the state and federal environmental quality standards that it must satisfy to be built. Hess v. City of Corvallis, 70 Or LUBA 283 (2014). The City's comprehensive plan does not address soil contamination, and with respect to water, Policy 10.00 of the Comprehensive Plan provides that "The City of McMinnville shall cooperate with the Oregon Department of Environmental Quality, the Mid-Willamette Valley Council of Governments, and other appropriate agencies and interests to maintain water quality and lo implement agreed upon programs for management of the water resources within the planning area." The Applicant's ongoing work with DEQ through the PPA process is evidence not only that DEQ will provide sufficient oversight to ensure the safety of workers and the public, but also demonstrates that the Application will be able to comply with DEQ's standards.

FINDING: SATISFIED WITH CONDITION OF APPROVAL #3

CONDITION OF APPROVAL #3: The applicant must demonstrate how construction activities regarding known pollutants residing under the structures onsite will not negatively affect development onsite, and not negatively affect the adjoining properties, including the city's right of ways.

8.00 The City of McMinnville shall continue to seek the retention of high water quality standards as defined by federal, state, and local water quality codes, for all the water resources within the planning area.

APPLICANT RESPONSE: None

FINDING: SATISFIED WITH CONDITION OF APPROVAL #4.

CONDITION OF APPROVAL #4: The Applicant must demonstrate that its onsite excavation and building demolition activities do not degrade water quality in the area of the site, adjoining properties, the LUST site, the City's Right of Way and downstream users and properties.

10.00 The City of McMinnville shall cooperate with the Oregon Department of Environmental Quality, the Mid-Willamette Valley Council of Governments, and other appropriate agencies and interests to maintain water quality and to implement agreed upon programs for management of the water resources within the planning area.

APPLICANT RESPONSE: None

FINDING: SATISFIED WITH CONDITION OF APPROVAL #5.

CONDITION OF APPROVAL #5: The Applicant must demonstrate compliance with the Department of Environmental Quality and other appropriate agencies that its onsite excavation and building demolition activities do not degrade water quality in the area of the site, adjoining properties, the LUST site, the City's Right of Way and downstream users and properties.

GOAL III 2: TO PRESERVE AND PROTECT SITES, STRUCTURES, AREAS, AND OBJECTS OF HISTORICAL, CULTURAL, ARCHITECTURAL, OR ARCHAEOLOGICAL SIGNIFICANCE TO THE CITY OF McMINNVILLE.

APPLICANT RESPONSE: The proposed development will provide short-term lodging and retail services for the downtown McMinnville community. These services will both meet an identified demand and provide employment to local residents. The current businesses on the site employ approximately 20 people; the proposed development is expected to employ approximately 60 people. These employment opportunities will include hospitality, service industry, and management positions.

The subject site is currently occupied by three heavily altered low-rise buildings that are underutilized in terms of floor area, employment, and services. New construction on this site would advance all the City's Comprehensive Plan goals while avoiding negative impacts to "Distinctive" buildings elsewhere in the downtown.

FINDING: NOT SATISFIED. The focus of this comprehensive plan goal is to preserve and protect structures that have special historical or architectural significance. A demolition clearly does not meet

Attachments: (Located at <u>Gwendolyn Hotel (HL 6-22, HL 7-22, HL 8-22, and DDR 2-22) - 609, 611 and 619 NE Third Street</u> <u>McMinnville Oregon</u> and on file with the Planning Department)

that intent. The Historic Landmarks Committee, after reviewing the application materials and receiving testimony, decided that other applicable criteria for the consideration of the demolition were met and therefore the demolition was approved. Findings for those other applicable review criteria are provided below.

16.00 The City of McMinnville shall support special assessment programs as well as federal grants-in-aid programs and other similar legislation in an effort to preserve structures, sites, objects, or areas of significance to the City.

FINDING: SATISFIED. The City is supportive of all of these programs to aid historic preservation.

17.00 The City of McMinnville shall enact interim measures for protection of historic sites and structures. Those measures are identified in the McMinnville Comprehensive Plan, Volume I, Chapter III.

FINDING: SATISFIED. Chapter III of Volume 1 of the McMinnville Comprehensive Plan states the following:

A viable preservation program for the city will involve four steps: (1) the adoption of goals and policies in the Comprehensive Plan supporting the preservation of historic resources and establishing a process to achieve stated objectives; (2) the formation of a historic preservation/landmarks committee; (3) the completion of a comprehensive inventory of the historic resources in the planning area; and (4) the implementation of preservation techniques, possibly through an historic preservation ordinance, to protect and conserve the identified resources.

Based on the information contained herein, and the work of the Citizens' Advisory Committee Community Needs Subcommittee, the City finds that:

- 1. There are sites, structures, objects, and areas that are of importance to McMinnville because of their historical, cultural, architectural archeological significance at the local, state, or national level. Some of the sites and structures are (or are in the process of being) designated to state and national historical lists.
- 2. There may be pressure to destroy or alter historically significant sites and structures in the future. There is no active historical, or preservation program in McMinnville at this time to resolve conflicts between historical resources and developmental proposals.

- 3. Completion of Phase I of the inventory of the historic resources in McMinnville has been completed. Approximately 0.9 of a square mile of the McMinnville core (the area bounded by Fifteenth Street on the north, Fellows Street on the south, Elmwood Avenue on the west, and Kirby Street on the east) has been surveyed and some 500 potential historic resources have been identified. The survey, under the direction of Janice Rutherford, involved the efforts of some 30 volunteers, who, after attending training sessions by professional preservationists, conducted the field work and research necessary to identify the resources. Completion of this survey for the remainder of the city should be a priority concern in the historic preservation program established by the City.
- 4. Historical structures should be recognized as underutilized resources that could potentially be restored and/or adapted for beneficial urban uses. Preservation techniques applicable to the historical structures identified in the core area of the city could assist in the continued redevelopment of the central business district.
- 5. The historical designation of sites and structures within the core business area could involve large economic ramifications for the city and property owners. A variety of incentives for rehabilitiation of

historically designated properties does exist. A feasibility analysis of the economic advantages and disadvantages of establishing historical sites and/or districts downtown needs to be made.

- 6. Preservation of historical sites and structures will necessarily involve procedures that regulate the alteration, and/or demolition of historically designated properties. The cooperation of owners of potential historical sites and structures will, therefore, be necessary for a viable preservation program.
- 7. A number of local groups and citizens, including the Chamber of Commerce, Committee on Redevelopment, various civic and social groups, and local historical groups, have expressed interest in an historical preservation program. Enlistment of volunteers for the completion of the comprehensive inventory of historical resources and other preservation projects should be explored.

- 9. The involvement of the private sector of the city is of paramount importance to the development of a preservation program. The primary initiative for setting up such a program will come from the governmental sector. However, it is only through the cooperation of property owners, volunteer workers, knowledgeable citizens, and governmental leaders that such a program will be made workable.
- 10. A program involving creation of an Historical Landmark Committee, a local Historical Landmarks Register, and an Historical Ordinance is being proposed by the City to establish a historical presentation program. Implementation of the program is expected to take a considerable amount of study, discussion, and therefore, time. Interim preservation measures shall be enforced until formal adoption and implementation of a preservation program.

The City of McMinnville has implemented most of the programs outlined above.

GOAL IV 1: TO ENCOURAGE THE CONTINUED GROWTH AND DIVERSIFICATION OF McMINNVILLE'S ECONOMY IN ORDER TO ENHANCE THE GENERAL WELL-BEING OF THE COMMUNITY AND PROVIDE EMPLOYMENT OPPORTUNITIES FOR ITS CITIZENS.

APPLICANT RESPONSE: The proposed development will provide short-term lodging and retail services for the downtown McMinnville community. These services will both meet an identified demand and provide employment to local residents. The current businesses on the site employ approximately 20 people; the proposed development is expected to employ approximately 60 people. These employment opportunities will include hospitality, service industry, and management positions

COMMERCIAL DEVELOPMENT

TO ENCOURAGE THE CONTINUED GROWTH OF MCMINNVILLE AS THE COMMERCIAL GOAL IV 2: CENTER OF YAMHILL COUNTY IN ORDER TO PROVIDE EMPLOYMENT OPPORTUNITIES. GOODS. AND SERVICES FOR THE CITY AND COUNTY RESIDENTS.

APPLICANT RESPONSE: This Comprehensive Plan policy is supplemented by several documents including the 2013 Urban Renewal Area Plan (Area Plan), the 2013 Economic Opportunities Analysis (EOA), the 2019 MAC-Town 2032 Economic Development Strategic Plan⁷ (MAC-Town 2032), and the 2020 McMinnville Growth Management and Urbanization Plan (MGMUP). The site is within the McMinnville Urban Renewal Area and downtown McMinnville is the focus of MAC-Town 2032.

Infrastructure Improvements

The Area Plan includes reconstruction of the 3rd Street Streetscape, which is currently in the conceptual design phase. Depending on the timing of the development, the project may be able to participate in construction of the streetscape improvements.

Economic Opportunities

Attachments: (Located at Gwendolyn Hotel (HL 6-22, HL 7-22, HL 8-22, and DDR 2-22) - 609, 611 and 619 NE Third Street | <u>McMinnville Oregon</u> and on file with the Planning Department)

Attachment 1: Application and Attachments (Provided August 9, 2022) Supplemental Materials (Provided November 4, 2022) Supplemental Materials (Provided December 15, 2022, and December 19, 2022) Attachment 2: Department/Agency Comments

The EOA identifies limited durations of tourism visitation as a factor affecting community economic development. The analysis found that visitors tend not to stay overnight, but rather are often day visitors, and do not appear to be making substantial expenditures while in the area. A key challenge for the future, as identified in this analysis, is to provide more and better value-added opportunities for visitors to spend more time and money while visiting the McMinnville area.

Hospitality and Tourism

As noted above, the application is consistent with the 2019 MAC-Town 2032 Economic Development Strategic Plan. Goal 6 of MAC-Town 2032 particularly encourages downtown McMinnville to "Be a leader in Hospitality and Place-Based Tourism" and identifies hotel stays and retail sales as performance measures. Action items within that goal identify additional high-quality hospitality offerings and additional conference space. Focus groups participating in MAC Town

GOAL IV 3: TO ENSURE COMMERCIAL DEVELOPMENT THAT MAXIMIZES EFFICIENCY OF LAND USE THROUGH UTILIZATION OF EXISTING COMMERCIALLY DESIGNATED LANDS, THROUGH APPROPRIATELY LOCATING FUTURE NEIGHBORHOOD-SERVING AND OTHER COMMERCIAL LANDS, AND DISCOURAGING STRIP DEVELOPMENT.

22.00 The maximum and most efficient use of existing commercially designated lands will be encouraged as will the revitalization and reuse of existing commercial properties.

APPLICANT RESPONSE: The proposed development is a commercial development on properties zoned C-3 and designated for commercial uses and development. The building meets the applicable development standards for the zone and site will intensify the uses on the site and maximize the efficiency of a key site within downtown McMinnville.

The site is located within the McMinnville Urban Renewal Area (Area). The City's Urban Renewal Plan notes that the programs and infrastructure improvements proposed within the Area will "maximize the efficient use of land by encouraging more intense uses on lands already developed or designated for urban development, will help keep the urban pattern compact, and will prevent sprawl and strip development."⁸ The Gwendolyn Hotel, along with its associated retail and restaurant spaces, will redevelop three, one- to two-story buildings, while enhancing the adjacent pedestrian environment. This aids in achieving Goal III of the Area which is to encourage a unique district identity through enhancing the physical appearance of the district and providing active use opportunities within the Area. The redevelopment of the site will intensify the use of a key site within the downtown McMinnville commercial area and enhance its status as the retail center of McMinnville.

In addition to urban renewal policies, Principle #5 of the Growth Management and Urbanization Plan calls for "Density. Adopt policies that allow the market to increase densities, and push it to do so in some instances." The plan notes that "activity centers" are the appropriate locations for these increases in density, and the Framework Plan identifies downtown McMinnville as one of four "activity centers," and the largest. Though this Framework Plan is not an adopted Comprehensive Plan map, it does illustrate the City's plans to meet its housing and employment needs during the planning horizon.

FINDING: SATISFIED. The proposed project maximizes the existing commercially designated lands by building a higher density commercial program on the site, which will also serve to revitalize the east side of Third Street that was identified as a redevelopment area in the adopted 2000 Downtown Improvement Plan.

Attachments: (Located at <u>Gwendolyn Hotel (HL 6-22, HL 7-22, HL 8-22, and DDR 2-22) - 609, 611 and 619 NE Third Street |</u> <u>McMinnville Oregon</u> and on file with the Planning Department)

25.00 Commercial uses will be located in areas where conflicts with adjacent land uses can be minimized and where city services commensurate with the scale of development are or can be made available prior to development.

FINDING: SATISFIED WITH CONDITIONS OF APPROVAL #6 and #7. Higher density commercial development in the city center utilizes existing infrastructure efficiencies. The following conditions of approval will need to be met to ensure that the existing infrastructure will support the development.

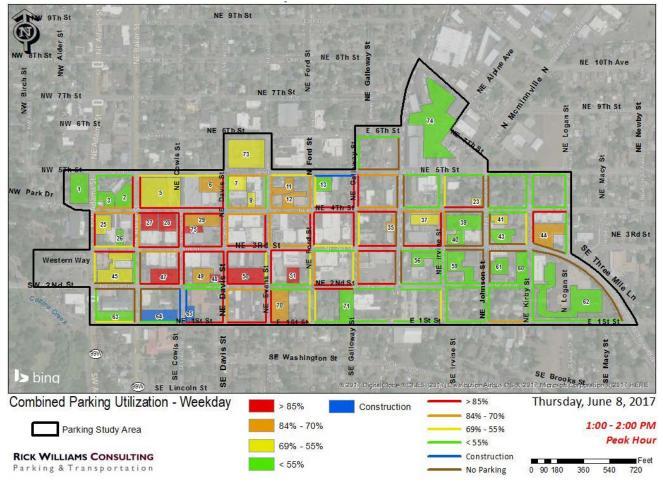
CONDITION OF APPROVAL #6: The applicant shall evaluate the existing sanitary sewer system onsite for defects that allow inflow and infiltration (I&I) of rain water into the sanitary sewer system. The city has an aggressive I&I program that specifically targets aging sewer laterals. Prior to the issuance of a building permit, the applicant shall revise the plans to show that the existing sewer laterals that serve the buildings, will be video inspected and any defects found in the lateral, will be repaired or replaced. Contact the City Engineering Department for further information and assistance.

CONDITION OF APPROVAL #7: Prior to submittal for building demo permit provide Engineering wit detailed demolition plans for review and approval.

26.00 The size of, scale of, and market for commercial uses shall guide their locations. Large-scale, regional shopping facilities, and heavy traffic-generating uses shall be located on arterials or in the central business district, and shall be located where sufficient land for internal traffic circulation systems is available (if warranted) and where adequate parking and service areas can be constructed.

FINDING: SATISFIED. The replacement plan project will be located in the Central Business District. The Transportation Impact Analysis provided as part of the application indicates that all intersections studied perform within mobility standards with the project as developed. No mitigation measures were identified.

Parking in the core downtown area is limited. However, a utilization study conducted in 2017 identified that parking on Ford Street between 3rd and 4th Streets was maximized at the peak hour of a weekday. Although the McMinnville Municipal Code does not require the provision of off-street parking for new developments on this site, the replacement project is providing 67 off-street parking stalls in an underground parking structure.



(City of McMinnville, Oregon, Downtown Strategic Parking Management Plan, March 27, 2018, page 17)

GOAL IV 4: TO PROMOTE THE DOWNTOWN AS A CULTURAL, ADMINISTRATIVE, SERVICE, AND RETAIL CENTER OF McMINNVILLE.

Downtown Development Policies:

36.00 The City of McMinnville shall encourage a land use pattern that:

- 1. Integrates residential, commercial, and governmental activities in and around the core of the city;
- 2. Provides expansion room for commercial establishments and allows dense residential development;
- 3. Provides efficient use of land for adequate parking areas;
- 4. Encourages vertical mixed commercial and residential uses; and,

Attachments: (Located at <u>Gwendolyn Hotel (HL 6-22, HL 7-22, HL 8-22, and DDR 2-22) - 609, 611 and 619 NE Third Street |</u> <u>McMinnville Oregon</u> and on file with the Planning Department)

5. Provides for a safe and convenient auto-pedestrian traffic circulation pattern. (Ord.4796, October 14, 2003)

FINDING: SATISFIED.

37.00 The City of McMinnville shall strongly support, through technical and financial assistance, the efforts of the McMinnville Downtown Steering Committee to implement those elements of Phase II of the "Downtown Improvement Plan" that are found proper, necessary, and feasible by the City. (Ord.4796, October 14, 2003)

FINDING: NOT APPLICABLE. Phase II of the Downtown Improvement Plan is a list of public improvement projects that are not associated with this application.

38.00 The City of McMinnville shall encourage the renovation and rehabilitation of buildings in the downtown area, especially those of historical significance or unique design.

FINDING: SATISFIED. The City provides grants and loans to encourage the renovation and rehabilitation of buildings in the downtown area.

The extant structure at 619 NE Third Street is not of historical significance or unique design.

44.00 The City of McMinnville shall encourage, but not require, private businesses downtown to provide offstreet parking and on-site traffic circulation for their employees and customers.

FINDING: SATISFIED. The replacement plan project is providing an off-street underground parking structure with 67 parking stalls.

GOAL VI 1: TO ENCOURAGE DEVELOPMENT OF A TRANSPORTATION SYSTEM THAT PROVIDES FOR THE COORDINATED MOVEMENT OF PEOPLE AND FREIGHT IN A SAFE AND EFFICIENT MANNER.

127.00 The City of McMinnville shall encourage the provision of off-street parking where possible, to better utilize existing and future roadways and rights-of-way as transportation routes.

FINDING: SATISFIED. The replacement plan project is providing an off-street underground parking structure with 67 parking stalls.

- 132.40.05 Conditions of Approval–In accordance with the City's TSP and capital improvements plan (CIP), and based on the level of impact generated by a proposed development, conditions of approval applicable to a development application should include:
 - 1. Improvement of on-site transportation facilities,
 - 2. Improvement of off-site transportation facilities (as conditions of development approval), including those that create safety concerns, or those that increase a facility's operations beyond the City's mobility standards; and
 - 3. Transportation Demand Management strategies. (Ord. 4922, February 23, 2010)

Attachments: (Located at <u>Gwendolyn Hotel (HL 6-22, HL 7-22, HL 8-22, and DDR 2-22) - 609, 611 and 619 NE Third Street |</u> <u>McMinnville Oregon</u> and on file with the Planning Department)

FINDING: SATISFIED. Due to the size of the replacement plan project, the City required the applicant to provide a Transportation Impact Analysis that identified no need for mitigating measures with the development of the project.

132.46.00 Low impact street design, construction, and maintenance methods should be used first to avoid, and second to minimize, negative impacts related to water quality, air quality, and noise in neighborhoods. (Ord. 4922, February 23, 2010)

FINDING: SATISFIED WITH CONDITION OF APPROVAL #8:

CONDITION OF APPROVAL #8: The Applicant shall demonstrate its design and construction methods will avoid, and then minimize negative impacts related to water and air quality given the onsite and off-site hazards caused by the known hazardous spills associated with the site.

142.00 The City of McMinnville shall insure that adequate storm water drainage is provided in urban developments through review and approval of storm drainage systems, and through requirements for connection to the municipal storm drainage system, or to natural drainage ways, where required.

FINDING: SATISFIED WITH CONDITION OF APPROVAL #9:

CONDITION OF APPROVAL #9: The Applicant shall demonstrate that storm water collection, detention, and drainage is constructed and maintained to restrict negative consequences and minimize adverse effects from the known underground pollution onsite and off-site areas caused by the owner of the site.

- 151.00 The City of McMinnville shall evaluate major land use decisions, including but not limited to urban growth boundary, comprehensive plan amendment, zone changes, and subdivisions using the criteria outlined below:
 - 1. Sufficient municipal water system supply, storage and distribution facilities, as determined by McMinnville Water and Light, are available or can be made available, to fulfill peak demands and insure fire flow requirements and to meet emergency situation needs.
 - 2. Sufficient municipal sewage system facilities, as determined by the City Public Works Department, are available, or can be made available, to collect, treat, and dispose of maximum flows of effluents.
 - 3. Sufficient water and sewer system personnel and resources, as determined by McMinnville Water and Light and the City, respectively, are available, or can be made available, for the maintenance and operation of the water and sewer systems.
 - 4. Federal, state, and local water and waste water quality standards can be adhered to.
 - 5. Applicable policies of McMinnville Water and Light and the City relating to water and sewer systems, respectively, are adhered to.

FINDING: SATISFIED WITH CONDITION OF APPROVAL #10:

Attachments: (Located at <u>Gwendolyn Hotel (HL 6-22, HL 7-22, HL 8-22, and DDR 2-22) - 609, 611 and 619 NE Third Street |</u> <u>McMinnville Oregon</u> and on file with the Planning Department)

CONDITION OF APPROVAL #10: The Applicant shall demonstrate how it will comply with all federal, state and local water and wastewater quality standards, given the DEQ LUST case regarding a hazardous gasoline spill on the site and the deficiencies noted in the Record.

GOAL X 1: TO PROVIDE OPPORTUNITIES FOR CITIZEN INVOLVEMENT IN THE LAND USE DECISION MAKING PROCESS ESTABLISHED BY THE CITY OF McMINNVILLE.

- GOAL X 2: TO MAKE EVERY EFFORT TO ENGAGE AND INCLUDE A BROAD CROSS SECTION OF THE COMMUNITY BY MAINTAINING AN ACTIVE AND OPEN CITIZEN INVOLVEMENT PROGRAM THAT IS ACCESSIBLE TO ALL MEMBERS OF THE COMMUNITY AND ENGAGES THE COMMUNITY DURING DEVELOPMENT AND IMPLEMENTATION OF LAND USE POLICIES AND CODES.
- Policy 188.00 The City of McMinnville shall continue to provide opportunities for citizen involvement in all phases of the planning process. The opportunities will allow for review and comment by community residents and will be supplemented by the availability of information on planning requests and the provision of feedback mechanisms to evaluate decisions and keep citizens informed.

APPLICANT'S RESPONSE: None.

FINDING: SATISFIED. The process for a Certificate of Approval for Demolition provides an opportunity for citizen involvement throughout the process through the public notice and the public hearing process. Throughout the process, there are opportunities for the public to review and obtain copies of the application materials and the completed staff report prior to the advertised public meeting(s). All members of the public have access to provide testimony and ask questions during the public review and meeting process.

McMinnville Municipal Code

The following Sections of the McMinnville Municipal Code (MMC) provide criteria applicable to the request:

Chapter 17.03. General Provisions

17.03.020 Purpose. The purpose of this ordinance is to encourage appropriate and orderly physical development in the City through standards designed to protect residential, commercial, industrial, and civic areas from the intrusions of incompatible uses; to provide opportunities for establishments to concentrate for efficient operation in mutually beneficial relationship to each other and to shared services; to provide adequate open space, desired levels of population densities, workable relationships between land uses and the transportation system, and adequate community facilities; to provide assurance of opportunities for effective utilization of the land resource; and to promote in other ways public health, safety, convenience, and general welfare.

APPLICANT'S RESPONSE: None.

FINDING: SATISFIED. The purpose of the Zoning Ordinance is met by the proposal as described in the Conclusionary Findings contained in this Decision Document.

Attachments: (Located at <u>Gwendolyn Hotel (HL 6-22, HL 7-22, HL 8-22, and DDR 2-22) - 609, 611 and 619 NE Third Street</u> <u>McMinnville Oregon</u> and on file with the Planning Department)

Page 60

<u>17.65.010</u> Purpose. Districts, buildings, objects, structures, and sites in the City having special historical, architectural, or cultural significance should be preserved as a part of the City's heritage. To this end, regulatory controls and administrative procedures are necessary for the following reasons:

A. Stabilize and improve property values through restoration efforts;

APPLICANT RESPONSE: The applicant proposes to make a substantial investment in downtown McMinnville through the development of a new luxury lodging option. See Table 2 for current assessed value and market value of the buildings. Note that Assessed Value is lower than Real Market Value due to Measures 5 and 50, which limit the increase in assessed value to 3 percent per year. As a result, there is a difference of almost \$500,000 between the assessed value and the real market value of these buildings. See Table 2.

Site	2021 Assessed Value	2021 Real Market Value
609 NE 3 rd Street	\$515,480	\$664,643
611 NE 3 rd Street	\$742,760	\$1,010,601
611 NE 3 rd Street BPP	\$41,333	\$41,333
619 NE 3 rd Street	\$482,993	\$556,964
Total	\$1,782,566	\$2,273,541

 Table 2
 2021 Assessed and Market Value of Buildings

Source: Yamhill County Assessor

The assessed value "resets" at the time of redevelopment. The applicant estimates that the new development will have a real market value of approximately \$60,000,000, which would result in a significant increase in taxes paid to the City and funding for urban renewal area projects. In addition, the hotel would increase the lodging taxes collected by the City.

The proposed development will increase the value of the subject properties; it is reasonable to assume that nearby properties will also see an increase in value.

FINDING: NOT SATISFIED. This application is for a demolition permit and not a restoration project.

B. Promote the education of local citizens on the benefits associated with an active historic preservation program;

APPLICANT RESPONSE: The proposed development will attempt to incorporate significant components of the existing building at 619 NE 3rd Street. The applicant team intends to promote the history of the site and its importance to the development of McMinnville. The specific approach is to be determined and will be defined in coordination with community members and groups.

FINDING: SATISFIED WITH CONDITION OF APPROVAL #11. One of the challenges of restoring historic properties in downtown McMinnville is the differential between the market value of the land/property and the costs of rehabilitating a historic structure that has experienced minimal code upgrades over its lifetime with the community value of maintaining low lease rates to support local businesses. In many cases, the proforma is not yielding the necessary returns for a successful project.

Attachments: (Located at <u>Gwendolyn Hotel (HL 6-22, HL 7-22, HL 8-22, and DDR 2-22) - 609, 611 and 619 NE Third Street</u>] <u>McMinnville Oregon</u> and on file with the Planning Department)

CONDITION OF APPROVAL #11: Prior to the approval of a demolition permit, the applicant will commission a study on what needs to happen in McMinnville relative to market costs to achieve the community value of historic property rehabilitation/restoration with low lease rates to support local businesses.

C. Foster civic pride in the beauty and noble accomplishments of the past;

APPLICANT RESPONSE: The existing buildings are utilitarian and were originally developed as functional structures. The applicant intends to incorporate components of the original buildings into the new building as appropriate and as determined through coordination with community members and groups. Examples of information that could be incorporated into the new development include plaques or other historic markers with information about the builders of the structures.

FINDING: SATISFIED.

D. Protect and enhance the City's attractions for tourists and visitors; and

APPLICANT RESPONSE: As noted elsewhere in this narrative, The Gwendolyn is intended to advance the City's economic development goals by expanding the lodging options in downtown McMinnville. A signature restaurant is planned for the ground floor, which may be an additional draw for visitors who are not spending the night. The proposed building will establish a gateway effect at NE 3rd and Ford streets and complement the three-story buildings on each corner.

FINDING: SATISFIED WITH CONDITION OF APPROVAL #12.

CONDITION OF APPROVAL #12: The replacement plan project must not only meet the minimum standards of Section 17.59, Downtown Design Guidelines, McMinnville Municipal Code, but it must enhance the overall historic sense of place of downtown McMinnville by replicating the form and design of the building stock on Third Street.

E. Strengthen the economy of the City.

APPLICANT RESPONSE: The proposed development is intended to enhance the City's attractions for tourists and visitors by providing space for new specialty retail and commercial services, creating a destination for visitors to nearby wineries, and providing employment opportunities for up to 60 employees. The proposed hotel will provide a luxury boutique lodging option along with a meeting/conference room that will serve guests and community members.

FINDING: SATISFIED

<u>17.65.040</u> <u>Certificate of Approval Process</u>. A property owner shall obtain a Certificate of Approval from the Historic Landmarks Committee, subject to the procedures listed in Section 17.65.050 and Section 17.65.060 of this chapter, prior to any of the following activities:

A. The alteration, demolition, or moving of any historic landmark, or any resource that is listed on the

Attachments: (Located at <u>Gwendolyn Hotel (HL 6-22, HL 7-22, HL 8-22, and DDR 2-22) - 609, 611 and 619 NE Third Street |</u> <u>McMinnville Oregon</u> and on file with the Planning Department)

National Register for Historic Places;

- 1. Accessory structures and non-contributing resources within a National Register for Historic Places nomination are excluded from the Certificate of Approval process.
- B. New construction on historical sites on which no structure exists;
- C. The demolition or moving of any historic resource.

APPLICANT RESPONSE: The proposal includes the demolition of a historic landmark (619 NE 3rd Street) and two contributing buildings within the McMinnville Downtown Historic District, and replacement of all three structures with a new building. As such, the provisions of this section are applicable.

FINDING: SATISFIED. The proposal includes the demolition of a resource on the National Register of Historic Places that is considered a Primary Significant Contributing Resource. Per 17.65.040(A), section 17.65.050 of the McMinnville Municipal Code applies. The applicant has applied for a Certificate of Demolition.

17.65.050 Demolition, Moving, or New Construction. The property owner shall submit an application for a Certificate of Approval for the demolition or moving of a historic resource, or any resource that is listed on the National Register for Historic Places, or for new construction on historical sites on which no structure exists. Applications shall be submitted to the Planning Department for initial review for completeness as stated in Section 17.72.040 of the McMinnville Zoning Ordinance. The Historic Landmarks Committee shall meet within thirty (30) days of the date the application was deemed complete by the Planning Department to review the request. A failure to review within thirty (30) days shall be considered as an approval of the application.

APPLICANT'S RESPONSE: None.

FINDING: SATISFIED. The applicant filed an application and request to demolish 619 NE Third Street that is designated as a Significant resource on the Historic Resources Inventory. The application was reviewed by the Historic Landmarks Committee within 30 days of the application being deemed complete.

17.65.050 Demolition, Moving, or New Construction.

A. The Historic Landmarks Committee may approve, approve with conditions, or deny the application.

APPLICANT'S RESPONSE: None.

FINDING: SATISFIED. The Historic Landmarks Committee issued a decision that approved, approved with conditions or denied the application.

B. The Historic Landmarks Committee shall base its decision on the following criteria:

17.65.050(B)(1). The City's historic policies set forth in the comprehensive plan and the purpose of this ordinance;

APPLICANT'S RESPONSE: The purpose of this ordinance is addressed in the responses to subsection 17.65.010 (in the narrative). The relevant Comprehensive Plan policies are addressed in Section 5 of the narrative. The applicant has demonstrated that the proposed development meets this criterion.

FINDING: NOT SATISFIED. Most of the City's historic policies in the comprehensive plan focus on the establishment of the Historic Landmarks Committee, public awareness of historic preservation, and other activities for the City to pursue to increase documentation of historic resources. However, the goal most specifically related to historic preservation is as follows:

Goal III 2: To preserve and protect sites, structures, areas, and objects of historical, cultural, architectural, or archaeological significance to the City of McMinnville.

Per the analysis above, this application achieves some of the purpose statements but not all due to the fact that it is a demolition project and not a preservation/rehabilitation/restoration project.

The focus of the comprehensive plan goal and the purpose of the Historic Preservation chapter are to preserve structures that have special historical or architectural significance through restoration efforts. A demolition clearly does not meet that intent. The Historic Landmarks Committee, after reviewing the evidence and hearing the public testimony, decided that other criteria for the consideration of the demolition were satisfied and therefore the demolition was approved with conditions.

17.65.050(B)(2). The economic use of the historic resource and the reasonableness of the proposed action and their relationship to the historic resource preservation or renovation;

APPLICANT'S RESPONSE (Original Application): There are three potential approaches to using or repurposing the site:

- Do nothing: continue to operate the buildings as currently operated
- Renovation/Change of use: upgrade the buildings to accommodate a change of use to commercial or retail uses
- Redevelop: Replace the existing buildings with a new development.

Each approach is described in more detail below.

Do Nothing

The current amount of income from the tenants is unknown, but it is assumed that the owners' land costs are lower than the eventual purchase price, as they have owned the properties for many years.

If a buyer were to purchase the properties and retain the current tenants at the current rents, it is likely that the new owner would face challenges keeping up with the maintenance needs of these buildings. As noted in the structural report included as Appendix C, there are areas of damage that have not been repaired to date, presumably due to cost and availability of financial resources.

Attachments: (Located at <u>Gwendolyn Hotel (HL 6-22, HL 7-22, HL 8-22, and DDR 2-22) - 609, 611 and 619 NE Third Street |</u> <u>McMinnville Oregon</u> and on file with the Planning Department)

Renovation/Change of Use

The applicant has indicated that this cost to fully renovate the buildings would be approximately \$12,025,000 inclusive of land cost, soft costs, and hard costs. Tenant improvements would cost an additional \$35 per sq. ft, for a total project cost of \$12,806,200. The achievable rents would be \$25 per sq. ft., with approximately 22,320 sq. ft. of rentable area, or \$558,000 effective gross income per year. Operating expenses are assumed at 38 percent of gross income, along with mortgage loan interest. The net operating income (NOI) including debt service would be (\$111,861) a year, or a loss of \$111,861 each year.

In this scenario, it would take the project approximately 40 years to recoup the initial rehabilitation cost and start making a profit. This would be unable to receive funding from a bank or investor and therefore is highly unlikely, if not impossible.

Redevelopment

The applicant proposes redevelopment of the site with a mixed-use commercial building. This cost is estimated at approximately \$60,000,000 including land cost, soft costs, hard costs, finance fees, broker fees, pre-opening costs, marketing, etc. Lease rates are estimated at \$25 per sq. ft. triple-net/NNN, the same as in the renovation/change of use scenario, but most of the income would be generated by the hotel uses on upper floors

APPLICANT SUPPLEMENTAL RESPONSE (November 4, 20220: The applicant has provided the following additional information as described in Attachments 4-8:

- Phillip Higgins, a licensed commercial real estate broker, has provided a memo addressing existing net income, net income of a fully-leased building at market rate, and an evaluation of the existing rental/lease market. This memo includes high-level profit and loss information. See Attachment 4.
- 2022 Yamhill County Tax Assessor data including Assessed Value, Taxable Value, and Real Market Value and property taxes paid between 2018 and 2022 has been provided. See Attachment 5.
- An estimate of the cost of rehabilitation of the property from Hugh Construction, which is an
 entity separate from Hugh Development, provided the enclosed pro-forma showing the costs
 and likely returns from rehabilitation of the three structures. While no other contractors could
 provide an estimate without a more developed renovation plan set, the contractors Hugh
 consulted confirmed that Hugh Construction's estimate was reasonable. See Attachment 6.
- A report of available economic incentives for rehabilitation of the existing buildings is included as Attachment 7.
- A report by Johnson Economics comparing the economic value of the project vs. preservation of the buildings is enclosed as Attachment 8.

The following table, provided by Hugh Construction, further defines the findings included in Attachment 6:

Attachments: (Located at <u>Gwendolyn Hotel (HL 6-22, HL 7-22, HL 8-22, and DDR 2-22) - 609, 611 and 619 NE Third Street</u> <u>McMinnville Oregon</u> and on file with the Planning Department)

	Current Results	ldeal Results (Gwendolyn Hotel)		
Cash on Cash return	3%	23%		
Unlevered IRR	-9.10%	13%		
Levered IRR	0%	26.80%		
Equity Multiple	0.82x	4.11x		

APPLICANT'S RESPONSE (December 15, 2022): The Application proposes demolition of the three structures discussed above in order to allow it to construct the Gwendolyn Hotel. The economic value of the three buildings and their future use case are substantially limited. When compared to the potential economic value of the proposed hotel, the economic factors weight in favor of demolition for all three buildings.

While certainly not a model of linguistic clarity, 17.65.050(8)(2) appears to get at the comparative economic value when compared to the historic value of the buildings proposed for demolition. It appears to also evaluate the comparative economic value of the buildings if preserved or renovated.

The potential economic value of the Gwendolyn Hotel is addressed in Exhibit 5 (Economic Value of Structures in Downtown McMinnville, Oregon, Johnson Economics, November 2, 2022), and can be summarized as follows:

- Total project value: \$59,735,000
- Construction cost: \$36,500,000
- Annualized property tax project: \$576,197 (2026), \$590,602 (2027), \$605,367 (2028).

In comparison, a preservation use case (with similar occupancies and no renovation) are of very limited future value. Phillip Higgins, a licensed commercial real estate broker, has provided a memo addressing existing net income, net income of a fully-leased building at market rate, and an evaluation of the existing rental/lease market. This memorandum includes projected profit and loss information. Exhibit 7 (McMinnville Lease rates, 609, 611 and 619 NE Third, McMinnville, Phillip Higgins, November 2, 2022). Mr. Higgins findings are summarized below:

"Combined rents across all 3 properties are \$11,365 (assuming fully occupied) or \$136,380 annual gross. The owners did not report taxes, insurance, utility costs, but an easy assumption is that a buildings operating costs are 45-55% of the gross revenue. Using the lower ratio: \$243,280 -45% = \$75,009 Net operating income. At a 6% CAP rate this would result in a [current] Market Value of \$1,250,150."

Mr. Higgins notes that the lease rates result in a net operating income is roughly \$75,000 annually, before any loan service, tenant improvements, or major repairs:

"The Current Market Valuation excludes any debt service, excludes tenant improvements, excludes any cost to bring the buildings up to current occupancy standards/ code compliance,

Attachments: (Located at <u>Gwendolyn Hotel (HL 6-22, HL 7-22, HL 8-22, and DDR 2-22) - 609, 611 and 619 NE Third Street |</u> <u>McMinnville Oregon</u> and on file with the Planning Department)

with the addition of these line items the [net operating income] would shrink significantly below lender underwriting standards for OCR/ Debt Coverage Ratios for income to payments."

Based on this analysis, the buildings in their current form are of little or no net economic value to a new owner, given the need to service acquisition debt at their current value. Stated simply, the cost of debt and tenant improvements is likely so near the net operating income that a sound financial institution is unlikely to lend on such an acquisition with an as-is use case.

Even so, the July 29, 2022 HHPR Report (Exhibit 3) demonstrates that significant work must be done on these buildings in order for them to remain viable even for this use case. Necessary repairs would include the following:

- "The 2nd level of the 609 Building would require repair and remediation should that space be occupied.
- The 2nd level of the 611 Building would require repair and remediation should that space be occupied.
- As noted in the General Conditions section, each of the three buildings have structural conditions that we recommend be further analyzed for possible remedial actions should they remain.

o This includes the roof truss node that is out of plane in the 609 Building, the removed built up floor beam in the 611 Building, and the rotten truss bearing in the 619 Building.

• Additionally, all three buildings have sections of the roof framing that is deteriorated and requires repair."

While there are some grants and historic preservation tax credits that may be available, work to bring the buildings back into a sound condition is likely in the hundreds of thousands of dollars. The primary historic tax benefit, the "Special Assessment of Historic Property Program" is no longer available for the 609 and 611 Buildings. The most beneficial available federal program, the Federal Historic Tax Preservation Tax Incentive Program, provides a 20% income tax credit. With a current federal income tax rate of 21%, this would yield only about \$5,700 per year for all three buildings collectively, and this assumes that the gross income from these properties would otherwise be fully taxable. State grants for particular historic buildings generally yield a maximum \$20,000. Exhibit 8 (Memorandum Regarding Historic Preservation Incentives, Otak, October 31, 2022.) All of this assumes successful competition for such grants, which is certainly not a guarantee given the diminished historic character of these buildings. In summary, there is no reason to believe that historic grant programs and tax credits will be even close to sufficient to provide the repairs identified in the HHPR report.

Upgrading the buildings to a different use would almost certainly require seismic upgrades. To explore an alternative use case that would preserve but reuse the buildings for a hotel, the Applicant engaged its subsidiary Hugh Construction Company to prepare a financial pro-forma for re-use of the buildings as a hotel with ground-floor retail.³ This is enclosed as Exhibit 6 (Construction Cost Estimate and Financial

Attachment 1:Application and Attachments (Provided August 9, 2022)
Supplemental Materials (Provided November 4, 2022)
Supplemental Materials (Provided December 15, 2022, and December 19, 2022)Attachment 2:Department/Agency Comments

³ While no other contractors could provide an estimate without a more developed renovation plan set, the contractors Hugh consulted confirmed that Hugh Construction's estimate was reasonable.

Attachments: (Located at <u>Gwendolyn Hotel (HL 6-22, HL 7-22, HL 8-22, and DDR 2-22) - 609, 611 and 619 NE Third Street |</u> <u>McMinnville Oregon</u> and on file with the Planning Department)

Model for Re-Use of Historic Buildings, Hugh Construction, November 2022). The key findings are as follows:

- The base construction costs are anticipated to be \$11,430,000, with a total project cost of roughly \$20,000,000, excluding land acquisition.
- The total construction costs, along with soft costs and land acquisition costs are anticipated to be \$24,994,838.
- Due to the limited number of rooms, high cost of historic rehabilitation and retrofit, and debt service, the total net operating income from the project will be approximately \$813,419, with an annual cash flow of only \$516,922. Note that this is before debt service. Net cash flow from the property as a whole is negative, with cash investments in the negative throughout the period to fiscal year 2032, as demonstrated by the cash income statement on pg. 8 of Exhibit 6 (Construction Cost Estimate and Financial Model for Re-Use of Historic Buildings, Hugh Construction, November 2022).

Considering this alternative program, the Johnson Economic Study dated Nov. 2, 2022 analyzed the potential returns as follows:

"Renovation of the site for lodging uses would require a significant investment in restoration to bring the structure into conformance with current code. The estimated current costs to develop this program is just under \$20 million in current dollars (excluding acquisition), with an overall cost of roughly \$25 million. The projected net operating income at stabilization is estimated at \$580,500, representing a 2.3% return on cost."

"The estimated capitalization rate for this type of project is likely in the 6.5% to 7 .5% range. Assuming a 7 .0% cap rate, the estimated value of the project would only be \$8.3 million in this configuration, roughly a third of estimated costs.

While the assumptions may shift, renovation of the current structure for retail and hotel space is highly unfeasible."

"Renovation of the structure does not provide the owner with a "reasonable economic use". There would be no expectation that the property owner or a rational developer would pursue this project as a renovation."

The upshot of the above discussions is that there is no rational economic value to a rehabilitation and reuse case for the buildings.

CITY RESPONSE: The applicant has provided the requested information to determine if rehabilitation of the structure is financially feasible within the existing McMinnville market. Based on the structure's construction needs (not just to meet existing building codes but to structurally maintain the existing uses within the building), the amount of leasable space within the existing McMinnville market does not support the acquisition and rehabilitation of the property.

Attachments: (Located at <u>Gwendolyn Hotel (HL 6-22, HL 7-22, HL 8-22, and DDR 2-22) - 609, 611 and 619 NE Third Street |</u> <u>McMinnville Oregon</u> and on file with the Planning Department)

17.65.050(B)(3). The value and significance of the historic resource;

APPLICANT'S RESPONSE: An evaluation of the significance of the buildings is provided in Section 3 of this narrative. This section provides additional information.

The McMinnville Downtown Historic District was evaluated in 1983/1984 and was listed on the National Register of Historic Places in 1987. The Historic District nomination included a description of each property including its date of construction, initial use, changes (alterations) over time, and mention of multiple owners up to the time of nomination. Each building was deemed to be distinctive, significant, contributing, or noncontributing to the historic significance of the District. The individual building descriptions describe the significance of the historic resource and the role of each building in the larger context of specific timeframes.

As described in the McMinnville HRI and the Historic District nomination, the greatest period of downtown development occurred from approximately 1884-1905. The buildings from this period are still easy to identify to this day. Their size, style (often Italianate), quality of materials, and intricate detailing set them apart from buildings that came later. The second period of downtown development occurred between 1904-1928. Many buildings constructed during this time were functional, pragmatic buildings that were intended to serve the automobile. Many of the buildings in the eastern part of downtown, including the three buildings proposed for demolition, were initially constructed as automobile garages or service shops.

The proposal requests demolition of 3 buildings within the McMinnville Downtown Historic District. The building at 619 NE 3rd Street is listed as a Primary Significant Contributing resource on the City's HRI, and is defined by that designation as a Historic Landmark. The applicant is requesting the demolition of these 3 buildings for a replacement building that will implement and advance the future vision for Downtown McMinnville.

Building Descriptions

619 NE Third Street

The building at 619 NE 3rd Street (641 East Third Street at the time of the HRI) was previously known as the AAMCO Building and is now known as the Bennette Building. It is identified as Secondary Resource #436 in the HRI. Its original use was as a garage and the architect is unknown. The HRI estimates its date of construction at between 1912 and 1928; the Historic District nomination identifies the date of construction as ca. 1923 and notes that moderate alterations occurred in 1975 and that the Bennette family had an auto agency in this building from 1936 to 1977. There is no information in either description about when the building was converted from garage to office uses.

According to the HRI:

"This building is a one-story brick structure facing south on Third Street and extending north the entire depth of the block with a similar elevation on Fourth. A flat roof is concealed by parapet walls on either end and the facades each have seven stepped forward piers and corbelled cornice lines. The south façade has a large window and three doors. Two of them are large enough to accommodate automobiles. Three low gabled

Attachments: (Located at Gwendolyn Hotel (HL 6-22, HL 7-22, HL 8-22, and DDR 2-22) - 609, 611 and 619 NE Third Street <u>McMinnville Oregon</u> and on file with the Planning Department)

Application and Attachments (Provided August 9, 2022) Attachment 1: Supplemental Materials (Provided November 4, 2022) Supplemental Materials (Provided December 15, 2022, and December 19, 2022) Attachment 2: Department/Agency Comments

projection [sic] creating a partial second story, protrude from the roof toward the rear. The building has always accommodated garages."

FINDING: SATISFIED. THE HISTORIC SIGNIFICANCE OF THE PROPERTY IS QUESTIONABLE DUE TO THE AMOUNT OF MODIFICATIONS THAT HAVE OCCURRED. The City concurs that the attributed historic significance identified in the McMinnville Downtown Historic District National Register of Historic Places nomination for 619 NE Third Street as a Primary Significant Contributing resource in the district is misrepresented due to the amount of modifications that have occurred on the property.

17.65.050(B)(4). The physical condition of the historic resource;

APPLICANT'S RESPONSE (Original Application): As described in the structural evaluation included as Appendix C, existing buildings are in adequate physical condition for their existing uses as offices. However, a change of occupancy of these buildings from office to commercial and/or lodging uses would likely require costly seismic updates to each of these buildings.

APPLICANT'S RESPONSE (December 15, 2022): HHPR 's Existing Building Summary identified a number of structural issues with these buildings, which are explained in detail below. Its general conclusions are that the buildings need significant work soon: "If we were in a position to advise the building owner, we would recommend that these items be addressed in the very near future." Exhibit 2 (Existing Building Structural Summary, HHPR, November 6, 2022). This is just to get the building back to something resembling their original design structural capacity. All have significant structural issues. For example, the 609 Building has a major truss that must be replaced. The 611 Building has load-bearing laminated beams that have been cut. Most of the roof trusses in the 619 Building are rotten where they intersect the party wall along the 611 Building. All of these conditions must be addressed.

The buildings are also all constructed of unreinforced masonry. Exhibit 2 (Existing Building Structural Summary, HHPR, November 6, 2022) provides a detailed literature review explaining why seismic reinforcement of these buildings is advisable, and concludes as follows:

"Like other similar URM buildings, the three buildings under review in this repo1t would have the potential for similar failure points. Generally, these failure points could be attributed to the lack of ductility associated with URM construction and the lack of positive connections between the floor and roof framing and the walls of the structure. The anticipated failure points could be:

- · In plane shear failure of the URM walls
- Out of plane bending failure of the URM walls
- · URM walls pulling away from the roof or floor framing resulting in roof or floor collapse

Given their higher risk profile, URM buildings represent a unique and complicated challenge to the structural engineering community, to the building owners and to the community at large."

Attachments: (Located at <u>Gwendolyn Hotel (HL 6-22, HL 7-22, HL 8-22, and DDR 2-22) - 609, 611 and 619 NE Third Street</u> <u>McMinnville Oregon</u> and on file with the Planning Department)

It is important to recognize that any significant changes to these buildings (such as significant tenant improvement) would likely trigger seismic retrofit to some degree. This is a likely scenario, for example, if the upper floors of the 609 and 611 Buildings are put back into use and qualify as an "alteration." Also, changes in occupancy and structural alterations (such as those required to address the buildings' identified structural problems) would likely trigger additional upgrades under the Existing Building Structural Code, as adopted by the State Building Codes division.

The costs of such upgrades are likely infeasible for these buildings in their current occupancy; as explained by the Western States Seismic Policy Council, "upgrading existing buildings to resist earthquake forces is more expensive than meeting code requirements for new construction." https://www.wsspc.org/public-policv/legislation/oregon//. This is also demonstrated by the memorandum provided by Mr. Higgins (Exhibit 7, McMinnville Lease rates, 609, 611 and 619 NE Third, McMinnville, Phillip Higgins, November 2, 2022), which demonstrates that such improvements are not financially feasible.

The physical condition of certain building elements-particularly those from the historic period of significance-is provided in the HRA. Exhibit 1 (Historic Resources Assessment, Architectural Resource Group, November 2022). However, the HRA does not characterize the general condition of the buildings as a whole. The physical condition of the building is explained below:

<u>619 NE Third Street:</u> Exhibit 1 (Historic Resources Assessment, Architectural Resource Group, November 2022) notes that the roof and signage are in good condition, but identifies a number of issues:

- o "The original white brick of the attic story/parapet remains, although it has been painted. Original unpainted white brick remains visible at the corner of the east elevation. Significant areas of brick cracking and displacement were observed in the attic story at the southeast comer of the building.
- o Little remains of the original building materials at the ground floor. The original brick mould at the westernmost opening remains, although the opening has been infilled with a new door."

The HHPR Existing Building Summary (Exhibit 2, Existing Building Structural Summary, HHPR, November 6, 2022) identifies the following structural deficiency in the building:

"The bearing points of the trusses are deteriorated along the west wall and supplemental support has been framed under the trusses. This condition exists at the connection to the 611 Building and is the result of water penetration along the north south valley between the building."

Exhibit 2 also notes that there is cracking in the brick fa ade along the south exterior elevation.

HHPR 's initial structural review of the building, dated July 29, 2022 (Exhibit 3), identified the following issues:

Attachments: (Located at <u>Gwendolyn Hotel (HL 6-22, HL 7-22, HL 8-22, and DDR 2-22) - 609, 611 and 619 NE Third Street</u>] <u>McMinnville Oregon</u> and on file with the Planning Department)

- o "The bearing points of the trusses are deteriorated (rotten) along the west wall and supplemental support has been framed under the trusses.
- o This condition exists at the connection to the 611 Building and is the result or water penetration along the north south valley between the building.
- o The brick and mortar at south elevation show signs of deterioration and diagonal cracks along the mortar lines.
- o The east wall exterior has significant deterioration and is exposed due to the separation between the 619 Building and the recently constructed building to the east."

The July 29, 2022 HHPR report describes the general condition of the buildings as follows:

- o "Each of the three buildings has portions of brick wall that are in poor condition that would require significant work to remediate including new mortar and the replacement of bricks.
- o Each of the three buildings has portions of the roof structure that are rotting and are in poor condition. While it may be that the roofing has been repaired, it does not appear that in certain areas the supporting structure has been repaired. These areas also coincide with areas of the brick wall that are in poor condition
- o The most southern roof truss in the 609 Building has a top chord node that is out of plane by over 6 inches. This represents a significant structural concern and should be evaluated further with possible remedial actions should the building remain. The remedial action includes installing a new girder and columns to support the truss thereby removing mezzanine and roof loading from the truss
- o The removed floor beams distributing roof load in the 611 Building represent a significant structural concern and should be evaluated further with possible remedial actions should the building remain.
- o The rotting bearing points of the roof trusses in the 619 Building represent a significant structural concern and should be evaluated further with possible remedial actions should the building remain."

Based on the information provided in Exhibits 1 (Historic Resources Assessment, Architectural Resource Group, November 2022), 2 (Existing Building Structural Summary, HHPR, November 6, 2022), and 3 (Documentation of Existing Building Structures, HHPR, July 29, 2022), the general condition of the buildings is best characterized as poor or marginal at best, depending on the proposed use case. While the buildings are not "dangerous" (which condition would require removal of the existing tenants), it is clear that significant work must be undertaken to ensure these buildings' future preservation, even if they are not seismically upgraded. Bear in mind that this is the requirement for continued use of the buildings for ground-floor retail or limited-occupancy offices; any more intensive uses will require substantially more structural upgrades. It is also important to note that, under both state and local criteria, the buildings need not be considered "dangerous" in order for their condition to be a major factor in allowing their demolition.

Attachments: (Located at <u>Gwendolyn Hotel (HL 6-22, HL 7-22, HL 8-22, and DDR 2-22) - 609, 611 and 619 NE Third Street |</u> <u>McMinnville Oregon</u> and on file with the Planning Department)

CITY RESPONSE: The applicant argues that the combination of structural issues associated with a lack of building maintenance and investment and the structural costs of reinforcing unreinforced masonry buildings is a significant cost burden for a one or two-story building to overcome. And the city concurs. However, unreinforced masonry buildings are rehabilitated all of the time and lack of maintenance should not be justification for demolition of a historic resource.

FINDING: The physical condition of the building is not a stand-alone reason to allow demolition of the property but however it is part of a collective consideration.

17.65.050(B)(5). Whether the historic resource constitutes a hazard to the safety of the public or its occupants;

APPLICANT'S RESPONSE: Each of the buildings is currently occupied and is assumed to not constitute a hazard to the safety of the public or its occupants.

FINDING: The historic resource is not a hazard to the safety of the public.

17.65.050(B)(6). Whether the historic resource is a deterrent to an improvement program of substantial benefit to the City which overrides the public interest in its preservation;

APPLICANT'S RESPONSE (Original Application): The current structures are 1- and 2-stories in height and are occupied by office uses. The Gwendolyn Hotel development addresses many of the City's identified economic development needs. The applicant proposes a development program that includes numerous benefits to the City:

- 90-95 luxury hotel rooms designed to accommodate visitors to nearby wineries and tasting rooms
- A ground-floor restaurant
- Ground-floor commercial/retail spaces
- 67 vehicular parking spaces
- A ground-floor meeting room for use by guests and local groups
- A reservable rooftop bar and patio
- A luxury soaking pool on the level 6 roof terrace

On March 12, 2019, the Common Council of the City of McMinnville voted unanimously to adopt the MAC-Town 2032 Economic Development Strategic Plan. The plan established eight important goals. Goal 6 is "Be a leader in hospitality and place-based tourism," and includes a number of goals which are addressed below.

Goal 6.1: Make Downtown the best it can be.

 Evaluate current zoning, historical districts and designations, and existing land use patterns, including underutilized parcels, to ensure that key downtown parcels offer the highest and best use for their location.

As noted in Section 5 below, the MAC-Town 2032 plan further implements the Comprehensive Plan policies related to the economy. Following adoption of this plan, City staff presented zoning amendments

Attachments: (Located at <u>Gwendolyn Hotel (HL 6-22, HL 7-22, HL 8-22, and DDR 2-22) - 609, 611 and 619 NE Third Street |</u> <u>McMinnville Oregon</u> and on file with the Planning Department)

to remove minimum parking requirements from downtown properties to allow new development to maximize the use of downtown parcels. Though not explicitly stated in the plan, allowing redevelopment of the subject site would also allow a key downtown parcel to offer the highest and best use for its location. The permitted height is 80 ft. and a broad range of commercial and residential uses are allowed, which indicates that the subject site was anticipated to be used more intensively in the future.

Goal 6.2: Become the preferred destination for wine related tourism.

 Connect hoteliers and other hospitality professionals in Oregon and elsewhere to local opportunities for high quality additions to McMinnville's current hospitality offerings.

The applicant intends to develop a luxury hotel on this site, which expands McMinnville's current hospitality offerings and addresses this goal.

Goal 6.4: Market and promote McMinnville.

• Work with visit McMinnville and local hoteliers to identify gaps in available conference space and to establish a plan to expand McMinnville's offerings for small and large conferences.

Though the hotel is not intended to be a conference hotel, it will provide a meeting room on the ground floor for hotel guests and members of the community. This addresses a gap in the existing offerings in downtown McMinnville.

In addition to moving the MAC-Town 2032 goals forward, the proposed development will significantly expand the assessed value of the site, which will result in additional tax income for the community and additional funding for the urban renewal area.

The hotel and supportive commercial spaces are anticipated to employ 60 community members, and visitors to the hotel will eat in nearby restaurants and shop in nearby stores. Wine enthusiasts are expected to use the Gwendolyn Hotel as a home base for weekend wine tasting trips in the surrounding areas and for visiting local tasting rooms. Though not required, the proposed development includes below-grade vehicular parking spaces for use by hotel guests.

The corner of NE 3rd and Ford streets is a key corner of downtown McMinnville. The Gwendolyn will provide additional downtown lodging opportunities for people seeking an urban wine country experience.

APPLICANT SUPPLEMENTAL RESPONSE (November 4, 2022): As noted in the land use application narrative dated August 6, 2022, the MAC-Town 2032 Economic Development Strategic Plan includes several relevant goals. The application to these goals focused on the potential of the proposed new Gwendolyn Hotel to implement the MAC-Town 2032 Plan.

Per staff's request, these addition responses focus on how the existing buildings could, or could not, implement the Plan.

Goal 6 : Be a leader in hospitality and place-based tourism

Goal 6.1: Make downtown the best it can be.

Evaluate current zoning, historical districts and designations, and existing land use patterns,

Attachments: (Located at <u>Gwendolyn Hotel (HL 6-22, HL 7-22, HL 8-22, and DDR 2-22) - 609, 611 and 619 NE Third Street |</u> <u>McMinnville Oregon</u> and on file with the Planning Department)

including underutilized parcels, to ensure that key downtown parcels offer the highest and best use for their location.

[...]

Following the adoption of the MAC-Town 2032 plan, the City revised its off-street parking and site landscaping requirements to exempt large portions of downtown, allowing more efficient use of the limited area in the downtown core.

Staff does not dispute that the current 1- and 2-story buildings do not represent the highest and best use of the site. The C-3 zone is applied to downtown McMinnville and other commercial areas, and includes a height allowance of 80 ft. The zero setback requirements, off-street parking exemptions, and landscaping exemptions encourage buildings that occupy the entire site. The proposed development will intensify the use of the corner of NE Third and Ford streets and will offer the highest and best use for the site under current zoning regulations.

Goal 6.2: Become the preferred destination for wine-related tourism.

[...]

Connect hoteliers and other hospitality professionals in Oregon and elsewhere to local opportunities for high-quality additions to McMinnville's current hospitality offerings.

"Hospitality" generally includes housing and entertaining visitors, including lodging, food and drink, and activities. Likewise, "local opportunities" typically refer to available properties with willing sellers.

The proposed development includes hotel, restaurant, and retail uses, as well as a rooftop deck and lap pool. The rooftop space will be available for rent for special events and gatherings, filling an identified need in downtown McMinnville.

The existing buildings are available for sale by willing sellers. They do not currently include hospitality uses and cannot be upgraded to accommodate them without triggering substantial seismic and building code upgrades.

As noted in Attachment 6, upgrading the buildings to add 13 hotel guestrooms would cost almost \$25 million, which is not financially feasible. The building could be converted to a wine tasting or food service use, which would trigger the same seismic and building code upgrades noted above and would provide even less income.

Goal 6.4: Market and promote McMinnville.

[...]

Work with Visit McMinnville and local hoteliers to identify gaps in available conference space and to establish a plan to expand McMinnville's offerings for small and large conferences.

Attachments: (Located at <u>Gwendolyn Hotel (HL 6-22, HL 7-22, HL 8-22, and DDR 2-22) - 609, 611 and 619 NE Third Street |</u> <u>McMinnville Oregon</u> and on file with the Planning Department) The current buildings include small meeting areas to serve the tenants. They do not include conference space or lodging for conference attendees. In order to accommodate conference space, the existing uses would need to be removed or downsized.

APPLICANT SUPPLEMENTAL RESPONSE (December 15, 2022): The HLC can find that this factor favors demolition for the following reasons.

• As explained in detail in response to OAR 660-023-0200(8)(a), the buildings are listed as contributing to the district primarily due to their dates of construction. All appear to have been constructed (or at least re-constructed) for use as automobile garages and a car dealership and, in the case of the 609 Building, a gas station. The buildings were designed and adapted to this purpose. The buildings have each lost at least half of their historic facades (indeed, the 609 Building has lost its entire original facade), and the upper floors of the 609 and 6II Buildings are unoccupied and have few remaining interior historic finishes. Remaining historic features generally include some window casings on the 609 Building, the parapets on the 611 and 619 Buildings, and some interior features. Otherwise, their remaining characteristics are simply their masses and structural elements. For this reason, their historic value is low after having been substantially compromised prior to establishment of the Downtown Historic District.

There is no evidence that any of these buildings are connected with important historical events. While the 609 Building was built by McMinnville resident Frank W. Fenton, Mr. Fenton was a developer and built several buildings, and there is no evidence that he made personal use of the building for long, if at all. And, this building does not resemble at all its original exterior during the period in which Mr. Fenton might have made use of it. There is also no evidence that these buildings served as community gathering spaces during their periods of historic significance.

Based on the above, the public interest in preservation of these buildings is confined to the fact that they are listed as contributing structures within the Historic District. There are no other factors that reasonably weigh in favor of preservation. On the other hand, they are not remarkable in relation to the other contributing buildings within the Historic District and they retain very little of their respective historically-relevant features, most of which have been covered with stucco or removed. For all of the above reasons, the HLC can find that the public interest in their preservation is low.

- The buildings will require substantial structural repairs to continue to be used for the limited retail and office uses they have been used for since the establishment of the Historic District. Seismic retrofit of the buildings is unaffordable if their current configuration is maintained, and there is no positive return on investment if they were to be rehabilitated for use as a hotel.
- As explained in the HRA, the primary historical value of these buildings is their location, massing, and roof configuration. Assuming that the buildings' massing must be retained for that reason, no owner will be able to meaningfully intensify their uses. This is a further headwind against any substantial repair or seismic upgrade. Therefore, the economic value of the buildings to the City is represented by their current uses, with a Current Market Value of \$1,250,150 for all three buildings, collectively. Exhibit 7 (McMinnville

Attachments: (Located at <u>Gwendolyn Hotel (HL 6-22, HL 7-22, HL 8-22, and DDR 2-22) - 609, 611 and 619 NE Third Street |</u> <u>McMinnville Oregon</u> and on file with the Planning Department)

Lease rates, 609, 611 and 619 NE Third, McMinnville, Phillip Higgins, November 2, 2022). This is less than the combined assessed value of the buildings, noted below. Even excluding debt service obligations and tenant improvements, the collective market value of the buildings is only \$2,230,066. On the other hand, the projected market value of the Gwendolyn after construction and occupancy in FY 2025 is roughly \$64M after an investment of approximately \$61 M. Exhibit 10 (The Gwendolyn Financial Pro-Forma, December 15, 2022).

The combined assessed value of all three buildings in 2022 is \$1,793,470; at a combined rate of 16.4925 these collectively generate roughly \$29,500 in annual property tax revenue, with roughly \$10,670 of that amount going to the City of McMinnville. Exhibit 9 (2022 Tax Statements). Assuming a standard rate (non-historic) of 16.5854, property taxes after completion and occupancy of the Gwendolyn in 2025 would be \$327,917. Exhibit 10 (The Gwendolyn Financial Pro-Forma, December 15, 2022).

Construction of the Gwendolyn will be a significant draw to McMinnville's downtown, increasing traffic to businesses within the Historic District. Given that this will increase the value of the other buildings in the Historic District, construction of the hotel is likely not only a benefit to the City from a financial perspective, but also a long-term benefit to the district itself. According to the Nov. 2, 2022 Johnson Economics Report, "[t]he proposed new hotel would provide significant economic value on the site, supporting the ongoing positive investment patterns in downtown McMinnville. Keeping the existing structures would effectively preclude new investment on the site, and result in underutilization of the parcels while yielding no economic return.'

• For the above reasons, the HLC can find that the proposed Gwendolyn Hotel is an "an improvement program of substantial benefit to the City." Preservation of these buildings presents a substantial barrier to this program because these buildings must be removed to allow for construction of the Gwendolyn, because they have little to no economic viability for adaptive re-use, and because their value under their current use case is miniscule compared to the proposed development. It is also worth considering that the value of the buildings is likely to decline even in their current or similar tenancies unless structural repairs are made; as explained above, such repairs are likely not financially rational without a more intensive use case for the buildings, which itself may trigger seismic upgrades.

FINDING: The preservation of the buildings would be a deterrent to advancing several goals of the MAC Town 2032 Economic Development Strategic Plan.

17.65.050(B)(7). Whether retention of the historic resource would cause financial hardship to the owner not outweighed by the public interest in the resource's preservation; and

APPLICANT'S RESPONSE (Original Application): As noted in the response to 17.65.050.B.2 above, the cost to retain and renovate the existing buildings to current building code, including seismic upgrades, is significant and unlikely to be undertaken by any purchaser of the property. Retention of the buildings as-is will be unsustainable given the asking sale price, and the cost of renovation of the properties for new or different uses will take 40 years to recoup.

Attachments: (Located at <u>Gwendolyn Hotel (HL 6-22, HL 7-22, HL 8-22, and DDR 2-22) - 609, 611 and 619 NE Third Street |</u> <u>McMinnville Oregon</u> and on file with the Planning Department)

APPLICANT'S RESPONSE (December 15 Application): The public interest in the resource's preservation is not clearly articulated in any adopted document. However, the HLC can find that the public interest in preservation of these buildings is related to their ability to reflect their historical period of significance. As explained above, these buildings do so to only a limited degree because their facades have been largely replaced. Therefore, the public interest in their preservation should be viewed as reduced as compared to buildings that have not been substantially altered, and such interest is largely a factor of their year of construction.

The public interest in their preservation must necessarily include their ability to serve an economic function to McMinnville's historic Downtown. As explained above, the current economic viability of these buildings and their future prospects are poor. Adaptive re-use is not a realistic option because of the significant structural upgrades that would be required, and re-use of the buildings for the hotel use proposed by the Applicant is not economically feasible.

In view of both of these factors, the public's interest in these buildings' preservation seems limited at best, and low when compared to buildings in the District which have better future economic use prospects or better reflect their original appearance, or both.

The question posed by this criterion was directly evaluated in the Johnson Economics Report (Exhibit 5). This report concludes as follows:

"Keeping the buildings in their current use would negate the requirement to upgrade the structures but would also limit the amount of investment that could be made within triggering the requirement. The buildings have structural deficiencies and obvious deterioration that would need to be addressed prior to re-tenanting in any of the buildings.

Building the hotel above the existing structures would require a complete seismic upgrade of the structures, and new columns to support the hotel would need to penetrate the structures. The cost of this type of structure would be substantially higher than new construction and the resulting development would be significantly less efficient.

As a result of these myriad factors, the retention of the existing structures would cause substantial financial hardship to the owners. Based on our previous experience, the likely cost of the necessary improvements and upgrades would render the cost of space to likely be hundreds of dollars more per square foot than new construction. If the redevelopment was not done and the buildings were kept in their current use without significant upgrades, they would pose a life safety hazard and may not be insurable. The structures are depreciated to a point in which Investments in the structures would be unlikely over time as they would not yield an economic return. As a result the properties would be likely to face an extended period of declining condition and underutilization for the foreseeable future."

This conclusion is consistent with the other information discussed above, which generally demonstrates that the buildings are not likely to generate a meaningful return for Hugh Development with a current or similar tenant mix. This is reflected by the fact that the actual market value when accounting for debt service is actually less than the assessed value of the property. See Exhibits 7 (McMinnville Lease rates, 609, 611 and 619 NE Third, McMinnville, Phillip Higgins, November 2, 2022) and 9 (2022 Tax Statements).

Attachments: (Located at <u>Gwendolyn Hotel (HL 6-22, HL 7-22, HL 8-22, and DDR 2-22) - 609, 611 and 619 NE Third Street |</u> <u>McMinnville Oregon</u> and on file with the Planning Department)

For the above reasons, the HLC can find that retention of the buildings in their current configurations would not just be a financial hardship to the owner, but will likely result in the eventual degradation of the buildings to the point where demolition for safety reasons becomes increasingly likely. These practical headwinds against continued use of the buildings in their current configurations far outweigh the buildings' relative contribution to the objectives of the Historic District, as discussed above, and therefore outweighs the public's interest in preservation.

FINDING. SATISFIED WITH CONDITION OF APPROVAL #13: Based on the data provided, the City concurs with the applicant, unless another solution can be provided.

CONDITION OF APPROVAL #13: The demolition of the historic resource will be delayed for one hundred twenty (120) days in the interest of exploring reasonable alternatives that include preservation of the buildings and a fair market sale for the property owner. The property will be posted with the pending demolition during the delay period to seek community engagement about reasonable alternatives.

17.65.050(B)(8). Whether retention of the historic resource would be in the best interests of a majority of the citizens of the City, as determined by the Historic Landmarks Committee, and, if not, whether the historic resource may be preserved by an alternative means such as through photography, item removal, written description, measured drawings, sound retention or other means of limited or special preservation.

APPLICANT'S RESPONSE (Original Application): Given the economic and physical benefits of the proposed development, as described elsewhere in this narrative, the HLC can find that the retention of the existing buildings is not in the best interests of a majority of community residents and that redevelopment of the site advances the goals of the community related to the economy, tourism, and energy efficiency. On balance, the proposed development meets or exceeds all relevant policies and regulations.

The architectural and structural team have examined the three buildings extensively, and have listed their deficiencies. See the structural report included as Appendix C. All the alternative means of preservation listed here are possible and acceptable, if directed by the HLC.

As noted previously in this narrative, retaining the buildings in their current state is likely to result in continuing decline in their condition, and renovation of the buildings is cost-prohibitive and will result in a substantial loss for the development team. As noted in the structural report, relocating one or more of these buildings, which technically possible, is extremely complicated and costly and has a high potential for failure due to their construction of unreinforced brick.

APPLICANT'S RESPONSE (December 15, 2022 Application). For the above reasons, the HLC can find that the retention of these three buildings would not be in the best interests of the citizens of the City. These reasons can be summarized as follows:

• The buildings do not reflect their appearance or use during their respective periods of significance.

Attachments: (Located at <u>Gwendolyn Hotel (HL 6-22, HL 7-22, HL 8-22, and DDR 2-22) - 609, 611 and 619 NE Third Street |</u> <u>McMinnville Oregon</u> and on file with the Planning Department)

- The building have few remaining residual historic features charactering the Historic District, aside from their masses, structural frames, and roof lines.
- The buildings have limited value under current uses.
- Current or similar uses are probably unable to generate sufficient value to repair the buildings.
- Adaptive re-use would require seismic upgrades and the buildings cannot be economically used for hospitality.

On the other hand, the economic opportunity for the Historic District presented by the proposed Gwendolyn Hotel far outweighs the limited benefits of building preservation, as discussed above.

Historic features identified by the HRA, such as belt courses and cornices, are emulated by the proposed architectural design of the Gwendolyn. Any moveable historic features of these buildings, such as windows, can be incorporated into the proposed building. The remaining characteristics of the buildings-their massing and roof line-can be easily documented with photographs.

For these reasons, the HLC can find that on balance, retention of these buildings would not be in the best interest of the City's citizens when weighed against the benefits of the proposed Gwendolyn Hotel.

FINDING. SATISFIED WITH CONDITIONS OF APPROVAL #14 and #15: The City concurs with the applicant's findings.

CONDITION OF APPROVAL #14: Prior to demolition the applicant will allow the Yamhill County Historical Society to photo document the building and scavenge any historical artifact associated with the building for preservation as part of their collection.

CONDITION OF APPROVAL #15: Prior to demolition the applicant will provide the City with an archaeological plan describing how the applicant will undertake demolition and excavation with a sensitivity to the potentiality of archaeological resources and if any archaeological resources are discovered how they will be documented and preserved. (Comprehensive Plan Goal III 2 – Historic Preservation)

17.65.070 Public Notice.

- A. After the adoption of the initial inventory, all new additions, deletions, or changes to the inventory shall comply with subsection (c) of this section.
- B. Any Historic Landmark Committee review of a Certificate of Approval application for a historic resource or landmark shall comply with subsection (c) of this section.
- C. Prior to the meeting, owners of property located within 300 feet of the historic resource under consideration shall be notified of the time and place of the Historic Landmarks Committee meeting and the purpose of the meeting. If reasonable effort has been made to notify an owner, failure of the owner to receive notice shall not impair the validity of the proceedings

APPLICANT'S RESPONSE: None.

Attachments: (Located at <u>Gwendolyn Hotel (HL 6-22, HL 7-22, HL 8-22, and DDR 2-22) - 609, 611 and 619 NE Third Street |</u> <u>McMinnville Oregon</u> and on file with the Planning Department)

FINDING: SATISFIED. Notice of the Historic Landmarks Committee's consideration of the Certificate of Approval application was mailed to property owners located within 300 feet of the historic resource. A copy of the written notice provided to property owners is on file with the Planning Department.

17.72.020 Application Submittal Requirements.

Applications shall be filed on forms provided by the Planning Department and shall be accompanied by the following;

- A. A scalable site plan of the property for which action is requested. The site plan shall show existing and proposed features, such as access, lot and street lines with dimensions in feet, distances from property lines, existing and proposed buildings and significant features (slope, vegetation, adjacent development, drainage etc.)
- B. An explanation of intent, nature and proposed use of the development, and any pertinent background information.
- C. Property description and assessor map parcel numbers(s).
- D. A legal description of the property when necessary.
- E. Signed statement indicating that the property affected by the application is in the exclusive ownership or control of the applicant, or that the applicant has the consent of all partners in ownership of the affected property.
- F. Materials required by other sections of the McMinnville Zoning Ordinance specific to the land use application.
- G. Other materials deemed necessary by the Planning Director to illustrate compliance with applicable review criteria, or to explain the details of the requested land use action.

APPLICANT'S RESPONSE: This submittal includes the required materials.

FINDING: SATISFIED.

17.72.095 Neighborhood Meetings.

- A. A neighborhood meeting shall be required for:
 - 1. All applications that require a public hearing as described in Section 17.72.120, except that neighborhood meetings are not required for the following applications:
 - a. Comprehensive plan text amendment; or
 - b. Zoning ordinance text amendment; or
 - c. Appeal of a Planning Director's decision; or
 - d. Application with Director's decision for which a public hearing is requested.
 - 2. Tentative Subdivisions (up to 10 lots)
 - 3. Short Term Rental
- B. Schedule of Meeting.
 - 1. The applicant is required to hold one neighborhood meeting prior to submitting a land use application for a specific site. Additional meetings may be held at the applicant's discretion.
 - 2. Land use applications shall be submitted to the City within 180 calendar days of the neighborhood meeting. If an application is not submitted in this time frame, the applicant shall be required to hold a new neighborhood meeting.
- C. Meeting Location and Time.
 - 1. Neighborhood meetings shall be held at a location within the city limits of the City of McMinnville.
 - 2. The meeting shall be held at a location that is open to the public and must be ADA accessible.

Attachments: (Located at <u>Gwendolyn Hotel (HL 6-22, HL 7-22, HL 8-22, and DDR 2-22) - 609, 611 and 619 NE Third Street</u> <u>McMinnville Oregon</u> and on file with the Planning Department)

- 3. An 8 ½ x 11" sign shall be posted at the entry of the building before the meeting. The sign will announce the meeting, state that the meeting is open to the public and that interested persons are invited to attend.
- 4. The starting time for the meeting shall be limited to weekday evenings between the hours of 6 pm and 8 pm or Saturdays between the hours of 10 am and 4 pm. Neighborhood meetings shall not be held on national holidays. If no one arrives within 30 minutes after the scheduled starting time for the neighborhood meeting, the applicant may leave.
- D. Mailed Notice.
 - 1. The applicant shall mail written notice of the neighborhood meeting to surrounding property owners. The notices shall be mailed to property owners within certain distances of the exterior boundary of the subject property. The notification distances shall be the same as the distances used for the property owner notices for the specific land use application that will eventually be applied for, as described in Section 17.72.110 and Section 17.72.120.
 - 2. Notice shall be mailed not fewer than 20 calendar days nor more than 30 calendar days prior to the date of the neighborhood meeting.
 - 3. An official list for the mailed notice may be obtained from the City of McMinnville for an applicable fee and within 5 business days. A mailing list may also be obtained from other sources such as a title company, provided that the list shall be based on the most recent tax assessment rolls of the Yamhill County Department of Assessment and Taxation. A mailing list is valid for use up to 45 calendar days from the date the mailing list was generated.
 - 4. The mailed notice shall:
 - a. State the date, time and location of the neighborhood meeting and invite people for a conversation on the proposal.
 - b. Briefly describe the nature of the proposal (i.e., approximate number of lots or units, housing types, approximate building dimensions and heights, and proposed land use request).
 - c. Include a copy of the tax map or a GIS map that clearly identifies the location of the proposed development.
 - d. Include a conceptual site plan.
 - 5. The City of McMinnville Planning Department shall be included as a recipient of the mailed notice of the neighborhood meeting.
 - 6. Failure of a property owner to receive mailed notice shall not invalidate the neighborhood meeting proceedings.
- E. Posted Notice.
 - 1. The applicant shall also provide notice of the meeting by posting one 18 x 24" waterproof sign on each frontage of the subject property not fewer than 20 calendar days nor more than 30 calendar days prior to the date of the neighborhood meeting.
 - 2. The sign(s) shall be posted within 20 feet of the adjacent right-of-way and must be easily viewable and readable from the right-of-way.
 - 3. It is the applicant's responsibility to post the sign, to ensure that the sign remains posted until the meeting, and to remove it following the meeting.
 - 4. If the posted sign is inadvertently removed (i.e., by weather, vandals, etc.), that shall not invalidate the neighborhood meeting proceedings.
- F. Meeting Agenda.
 - 1. The overall format of the neighborhood meeting shall be at the discretion of the applicant.
 - 2. At a minimum, the applicant shall include the following components in the neighborhood meeting agenda:
 - a. An opportunity for attendees to view the conceptual site plan;

Attachments: (Located at <u>Gwendolyn Hotel (HL 6-22, HL 7-22, HL 8-22, and DDR 2-22) - 609, 611 and 619 NE Third Street |</u> <u>McMinnville Oregon</u> and on file with the Planning Department)

- b. A description of the major elements of the proposal. Depending on the type and scale of the particular application, the applicant should be prepared to discuss proposed land uses and densities, proposed building size and height, proposed access and parking, and proposed landscaping, buffering, and/or protection of natural resources;
- c. An opportunity for attendees to speak at the meeting and ask questions of the applicant. The applicant shall allow attendees to identify any issues that they believe should be addressed.
- *G.* Evidence of Compliance. In order for a land use application that requires a neighborhood meeting to be deemed complete, the following evidence shall be submitted with the land use application:
 - 1. A copy of the meeting notice mailed to surrounding property owners;
 - 2. A copy of the mailing list used to send the meeting notices;
 - 3. One photograph for each waterproof sign posted on the subject site, taken from the adjacent right-of-way;
 - 4. One 8 $\frac{1}{2} \times 11^{\circ}$ copy of the materials presented by the applicant at the neighborhood meeting; and
 - 5. Notes of the meeting, which shall include:
 - a. Meeting date;
 - b. Meeting time and location;
 - c. The names and addresses of those attending;
 - d. A summary of oral and written comments received; and
 - e. A summary of any revisions made to the proposal based on comments received at the meeting. (Ord. 5047, §2, 2018, Ord. 5045 §2, 2017).

APPLICANT'S RESPONSE: A virtual neighborhood meeting was held on April 25, 2022. The appropriate procedures were followed and the materials detailed in G above are included as Appendix A.

FINDING: SATISFIED.

Attachments: (Located at <u>Gwendolyn Hotel (HL 6-22, HL 7-22, HL 8-22, and DDR 2-22) - 609, 611 and 619 NE Third Street |</u> <u>McMinnville Oregon</u> and on file with the Planning Department)



www.mcminnvilleoregon.gov

DECISION, CONDITIONS, FINDINGS OF FACT AND CONCLUSIONARY FINDINGS OF THE MCMINNVILLE HISTORIC LANDMARKS COMMITTEE FOR THE APPROVAL OF A NEW BUILDING AT 609, 611 AND 619 NE THIRD STREET WITHIN THE DOWNTOWN DESIGN AREA

DOCKET: DDR 2-22 (Downtown Design Review)

- **REQUEST:** Approval of the exterior design of a proposed new five-story hotel with ground floor commercial, and an underground parking garage and an active roof deck, to be constructed on a property located within the Downtown Design Overlay District
- LOCATION AND609 NE Third Street. Tax Lot R4421BC04500PROPERTYProperty Owner, Jon Bladine, Oregon Lithoprint, Inc.OWNER:OWNER

611 NE Third Street, Tax Lot R4421BC04300 Property Owner, Jon Bladine, Bladine Family Limited Partnership

619 NE Third Street, Tax Lot R4421BC04201 Property Owner, Phillip Frischmuth, Wild Haven, LLC

- **ZONING:** C-3 General Commercial (Downtown Overlay District)
- APPLICANT: Mark Vuong, HD McMinnville LLC
- **STAFF:** Heather Richards, Community Development Director

DATE DEEMEDCOMPLETE:September 7, 2022

HEARINGS BODY & ACTION: McMinnville Historic Landmarks Committee

HEARING DATE & LOCATION:

FION: September 29, 2022, 3:00 PM. In person at Kent Taylor Civic Hall 200 NE 2nd St and online via Zoom. Zoom Online Meeting ID: 859 9565 0539, Meeting Password: 661305

Hearing continued to December 8, 2022, 4;00 PM. In person at Kent Taylor Civic Hall 200 NE 2nd St and online via Zoom. Zoom Online Meeting ID: 892 5565 1124, Meeting Password: 257277

Attachments: (Located at <u>Gwendolyn Hotel (HL 6-22, HL 7-22, HL 8-22, and DDR 2-22) - 609, 611 and 619 NE Third Street</u> <u>McMinnville Oregon</u> and on file with the Planning Department)

Hearing continued to January 5, 2023, 4;00 PM. In person at Kent Taylor Civic Hall 200 NE 2nd St and online via Zoom. Zoom Online Meeting ID: 831 7965 5545, Meeting Password: 725658

- **PROCEDURE:** An application for a Downtown Design Review is processed in accordance with the procedures in Section 17.59.030(A) of the McMinnville Municipal Code.
- **CRITERIA:** The applicable criteria for a Downtown Design Review are specified in Section 17.59.040 of the McMinnville Municipal Code. In addition, the goals, policies, and proposals in Volume II of the Comprehensive Plan are to be applied to all land use decisions as criteria for approval, denial, or modification of the proposed request. Goals and policies are mandated; all land use decisions must conform to the applicable goals and policies of Volume II. "Proposals" specified in Volume II are not mandated, but are to be undertaken in relation to all applicable land use requests.
- APPEAL: As specified in Section 17.59.030(E) of the McMinnville Municipal Code, the Historic Landmarks Committee's decision may be appealed to the Planning Commission within fifteen (15) days of the date written notice of decision is mailed. The City's final decision is subject to a 120 day processing timeline, including resolution of any local appeal. The 120-day deadline is January 5, 2023. Per an email dated September 29, 2022 from Garrett H. Stephenson, the applicant requested a 70-day extension to the 120 day decision deadline. The 190-day deadline is March 16, 2023. Per an email dated December 1, 2022 from Garrett H. Stephenson, the applicant requested an additional 30-day extension for a total of 100 days added to the 120 day decision deadline. The 220 day deadline is April 15, 2023.
- **COMMENTS:** This matter was referred to the following public agencies for comment: McMinnville Fire Department, Police Department, Engineering Department, Building Department, Parks Department, City Manager, and City Attorney; McMinnville Water and Light; McMinnville School District No. 40; Yamhill County Public Works; Yamhill County Planning Department; Frontier Communications; Comcast; Northwest Natural Gas; and Oregon Department of Transportation. Their comments are provided in this document.

Based on the findings and conclusionary findings, the Historic Landmarks Committee finds the applicable criteria are **SATISFIED / NOT SATISFIED** and **APPROVES / APPROVES WITH CONDITIONS / DENIES** the Downtown Design Review for the Gwendolyn Hotel (DDR 2-22).

Historic Landmarks Committee: John Mead, Chair	Date:				
Planning Department: Heather Richards, Community Development Director	Date:				
Attachments: (Located at <u>Gwendolyn Hotel (HL 6-22, HL 7-22, HL 8-22, and DDR 2</u> <u>McMinnville Oregon</u> and on file with the Planning Department)	2-22) - 609, 611 and 619 NE Third Street				

I. APPLICATION SUMMARY:

The applicant has provided information in their application narrative and findings (attached as Attachment 1) regarding the history of the subject site(s) and the request(s) under consideration. Staff has found the information provided to accurately reflect the current land use request, and excerpted portions are provided below to give context to the request, in addition to the City's findings.

Proposed Project

Below is an excerpt from the application describing the proposed improvement program. The applicant would like to demolish the structures at 609, 611 and 619 NE Third Street and redevelop the property with a mixed-use hotel project that includes ground floor commercial amenities and dedicated underground parking for the project.

Within the last year, the properties at 609, 611, and 619 NE 3rd Street were listed for sale by the Bladine family and Wild Haven LLC. After analyzing the opportunity and studying both the history and potential of downtown McMinnville, the applicant saw an opportunity to greatly enhance both the economic and experiential vitality of 3rd Street.

McMinnville is in an early stage of responding to its goal of being the Willamette Valley's leader in hospitality and place-based tourism. The most recent renovation and redevelopment on the south side of 3rd Street, with new lodging, dining, and wine tasting, has been encouraging. However, the same opportunity for renovation for hospitality, commercial, and retail uses is not available to the subject buildings. As noted in the structural analysis included as Appendix C, changing the occupancy of these buildings from office to commercial, retail, or hospitality is likely to trigger significant seismic upgrades.

The applicant has indicated that this cost to fully renovate the buildings would be approximately \$12,025,000 inclusive of land cost, soft costs, and hard costs. Tenant improvements would cost an additional \$35 per sq. ft, for a total project cost of \$12,806,200. The achievable rents would be \$25 per sq. ft., with approximately 22,320 sq. ft. of rentable area, or \$558,000 effective gross income per year. Operating expenses are assumed at 38 percent of gross income, along with mortgage loan interest. The net operating income (NOI) including debt service would be (\$111,861) a year, or a loss of \$111,861 each year.

In this scenario, it would take the project approximately 40 years to recoup the initial rehabilitation cost and start making a profit. This would be unable to receive funding from a bank or investor and therefore is highly unlikely, if not impossible.

The proposal is to replace the three underutilized buildings at 609, 611, and 619 NE 3rd Street with a 90-95 room boutique hotel. The ground floor will include the hotel lobby, a signature restaurant at the corner of 3rd and Ford streets, with seasonal sidewalk dining, and small retail shop(s). The entire rooftop will be a mix of public uses, anchored by a small restaurant/bar opening onto a large terrace of seating and raised-bed landscaping. Though parking is not required in this location, a below-grade parking garage accommodating 67 parking stalls is proposed. The garage ramp will be at the north end of the property, mid-block on Ford Street, to avoid interrupting the 3rd Street pedestrian experience.

(Application Narrative, page 3)

Attachments: (Located at Gwendolyn Hotel (HL 6-22, HL 7-22, HL 8-22, and DDR 2-22) - 609, 611 and 619 NE Third Street McMinnville Oregon and on file with the Planning Department)

Application and Attachments (Provided August 9, 2022) Attachment 1: Supplemental Materials (Provided November 4, 2022) Supplemental Materials (Provided December 15, 2022, and December 19, 2022) Attachment 2: Department/Agency Comments

Subject Property & Request

The subject property is located at 609, 611 and 619 NE Third Street. The property is identified as Tax Lots 4500, 4300, and 4201, Section 21BC, T. 4 S., R. 4 W., W.M.

The site is at the northeast corner of NE 3rd Street and NE Ford Street and consists of three buildings: two tax lots addressed as 609 NE 3rd Street and 619 NE 3rd Street, and the southern portion of the tax lot addressed as 611 NE 3rd Street. All three tax lots are currently developed with buildings.

The property to the east of the development site, the Kaos Building at 645 NE 3rd Street, is developed with restaurant and other commercial uses. The sites south of NE 3rd Street are developed with a variety of commercial uses. The Tributary Hotel is on the southeast corner of NE 3rd Street and NE Ford Street. The site to the northwest is in use as a surface parking lot; the site north of 611 NE 3rd Street is the location of The Bindery event space.

See Vicinity Map and Proposed Site Plan (Figure 1 and Figure 2) below, which identifies the approximate location of the development site in question.

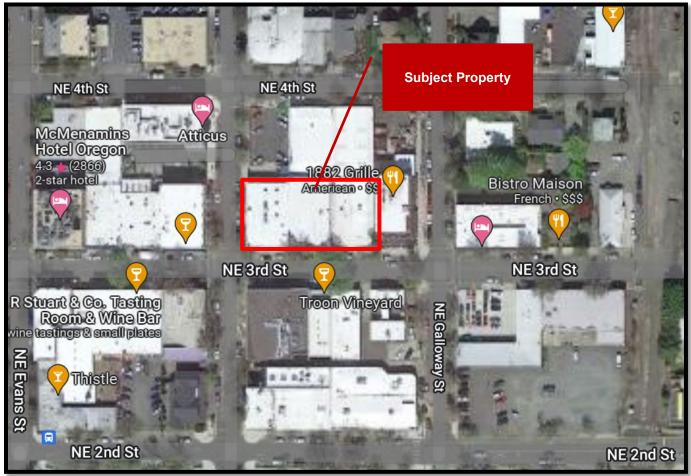
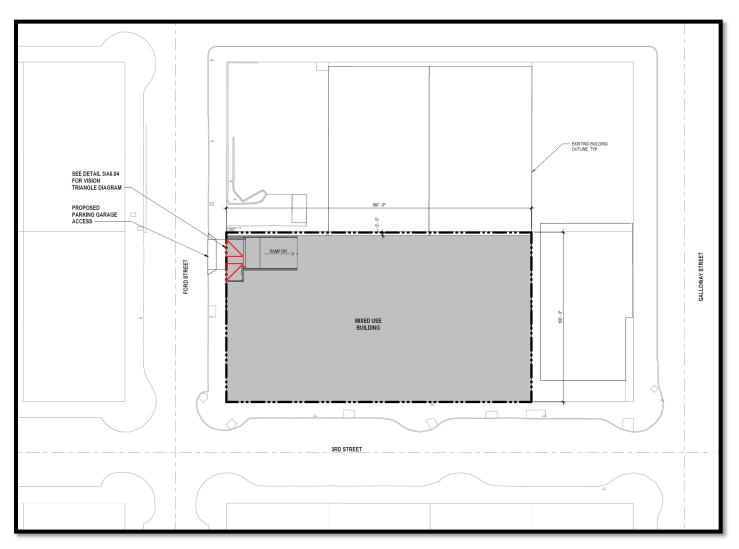


Figure 1. Vicinity Map (Approximate Development Site)

Attachments: (Located at <u>Gwendolyn Hotel (HL 6-22, HL 7-22, HL 8-22, and DDR 2-22) - 609, 611 and 619 NE Third Street |</u> <u>McMinnville Oregon</u> and on file with the Planning Department)

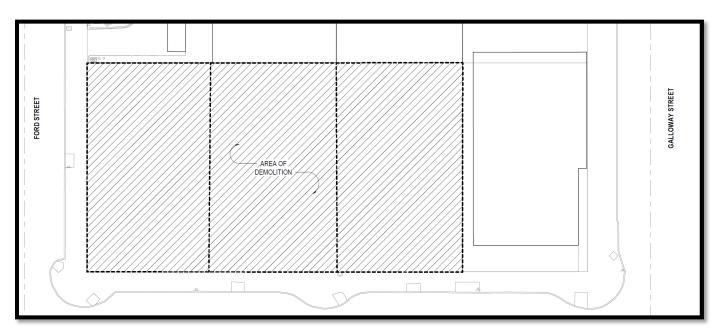




There are currently three structures on the properties. Each structure is listed on the McMinnville Historic Resources Inventory and is a contributing property to the Downtown McMinnville National Register of Historic Places District. The applicant has requested the consideration of three Certificates of Approval for the demolition of the structures at 609, 611 ad 619 NE Third Street concurrently with this application. This application is contingent upon the successful approval of those applications, HL 6-22 (609 NE Third Street), HL 7-22 (611 NE Third Street) and HL 8-22 (619 NE Third Street). *Please see Figure 3 below.*

Attachments: (Located at <u>Gwendolyn Hotel (HL 6-22, HL 7-22, HL 8-22, and DDR 2-22) - 609, 611 and 619 NE Third Street</u> <u>McMinnville Oregon</u> and on file with the Planning Department)

Figure 3, Demolition Site and Historic Resources to be Demolished





The proposed project is a five-story building with ground floor commercial and retail space, four floors of hotel rooms (90-95 rooms), a roof-top deck and an underground parking structure (67 parking stalls). The building has a series of setbacks designed into the different floors to reduce height impact. The tallest point of the building is in the northeast corner where the elevator shaft Is located for a total height of 79 feet. The total width of the building is 180 feet on the ground floor and 98 feet in depth on the ground floor. *Please see Figures 4 and 5 for exterior elevation renderings and series of floor plans.*

Attachments: (Located at <u>Gwendolyn Hotel (HL 6-22, HL 7-22, HL 8-22, and DDR 2-22) - 609, 611 and 619 NE Third Street |</u> <u>McMinnville Oregon</u> and on file with the Planning Department)

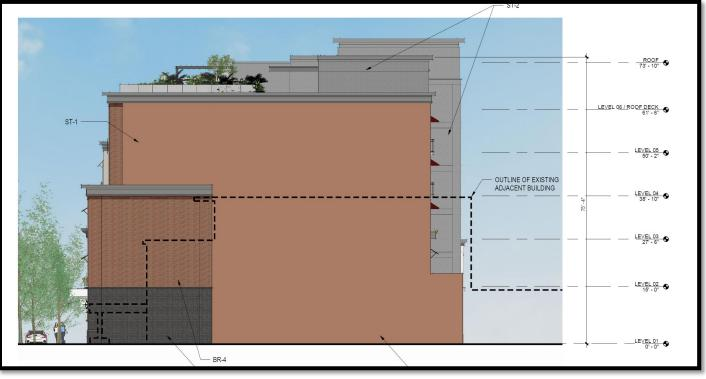


West Elevation Rendering



South Elevation Rendering

Attachments: (Located at <u>Gwendolyn Hotel (HL 6-22, HL 7-22, HL 8-22, and DDR 2-22) - 609, 611 and 619 NE Third Street</u> <u>McMinnville Oregon</u> and on file with the Planning Department)



East Elevation Rendering



North Elevation Rendering

Attachments: (Located at Gwendolyn Hotel (HL 6-22, HL 7-22, HL 8-22, and DDR 2-22) - 609, 611 and 619 NE Third Street McMinnville Oregon and on file with the Planning Department)

Attachment 1: Application and Attachments (Provided August 9, 2022) Supplemental Materials (Provided November 4, 2022) Supplemental Materials (Provided December 15, 2022, and December 19, 2022) Department/Agency Comments Attachment 2: Public Testimony

Attachment 3:



Attachments: (Located at <u>Gwendolyn Hotel (HL 6-22, HL 7-22, HL 8-22, and DDR 2-22) - 609, 611 and 619 NE Third Street |</u> <u>McMinnville Oregon</u> and on file with the Planning Department)



AXONOMETRIC - CORNER OF 3RD AND FORD

Attachments: (Located at <u>Gwendolyn Hotel (HL 6-22, HL 7-22, HL 8-22, and DDR 2-22) - 609, 611 and 619 NE Third Street |</u> <u>McMinnville Oregon</u> and on file with the Planning Department)

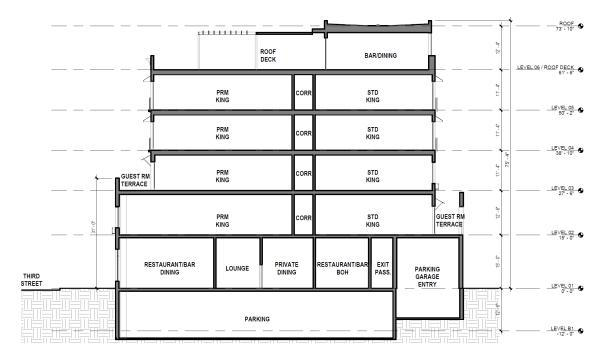
Application and Attachments (Provided August 9, 2022) Supplemental Materials (Provided November 4, 2022) Supplemental Materials (Provided December 15, 2022, and December 19, 2022) Department/Agency Comments Attachment 1: Attachment 2: Public Testimony Attachment 3:

ITES

				Ē		_				-					
	SPA				ELEV LOBBY	DINING BOH			BAR/DINING			j j		LEVEL 06 / ROOF DECK	
	STUDIO SUITE	STD QUEEN	STD QUEEN			STD KING	STD KING	STD KING	STD King	STD King	STD KING	STD KING	PRM KING	11-4°	
	STUDIO SUITE	STD QUEEN	STD QUEEN			STD KING	STD KING	STD KING	STD KING	STD KING	STD KING	STD KING	PRM KING	11. - 47	<u>LEVEL 05</u> 50'-2"
	STUDIO SUITE	STD QUEEN ADA	STD QUEEN			STD KING	STD KING	STD KING	STD KING	STD KING	STD KING	STD KING	PRM KING	11-4	<u>LEVEL 04</u> 38'-10"
	STUDIO SUITE	STD QUEEN	STD QUEEN			STD KING	STD King	STD KING	STD KING	STD KING	STD KING	STD KING	PRM KING	12 -6'	<u>LEVEL 03</u> 27'-6"
	STAIR PASS		HOTEL LOBBY	EMP BREAK RM	EMP RR	RESTAURANT BOH	'/BAR EXIT PASS.	1	PARKING	GARAGE RAMP	b	FORD STREET	<u>LEVEL 02</u> 15'-0"		
	STAIR	PARKING			PARKING									<u>LEVEL 01</u> 0'- 0*	
													=	;;;;;;;;;;;;;;;;;;;;;;;;;;;;;;;;;;;;;	<u>LEVEL B1</u> -12' - 0"

1

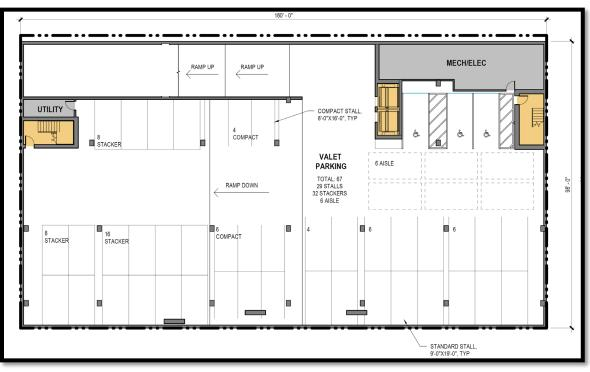
East – West Section



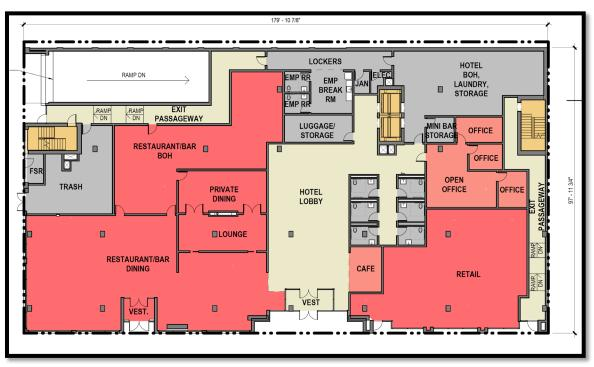
North – South Section

Attachments: (Located at <u>Gwendolyn Hotel (HL 6-22, HL 7-22, HL 8-22, and DDR 2-22) - 609, 611 and 619 NE Third Street |</u> <u>McMinnville Oregon</u> and on file with the Planning Department)

Figure 5, Series of Floor Plans

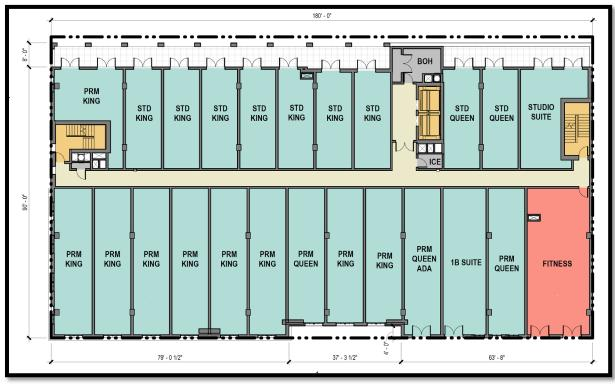


Basement – Underground Parking Structure

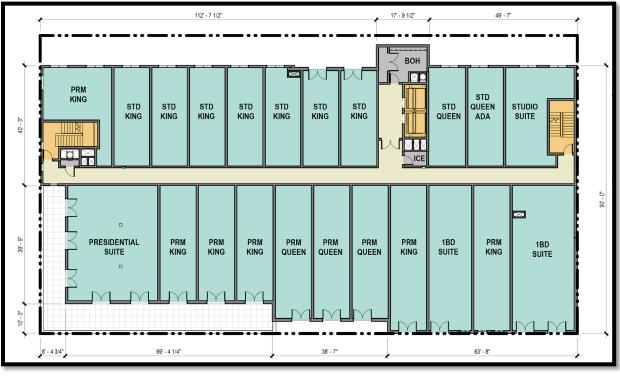


Ground Floor – Restaurant, Retail, Hotel Lobby

Attachments: (Located at <u>Gwendolyn Hotel (HL 6-22, HL 7-22, HL 8-22, and DDR 2-22) - 609, 611 and 619 NE Third Street |</u> <u>McMinnville Oregon</u> and on file with the Planning Department)

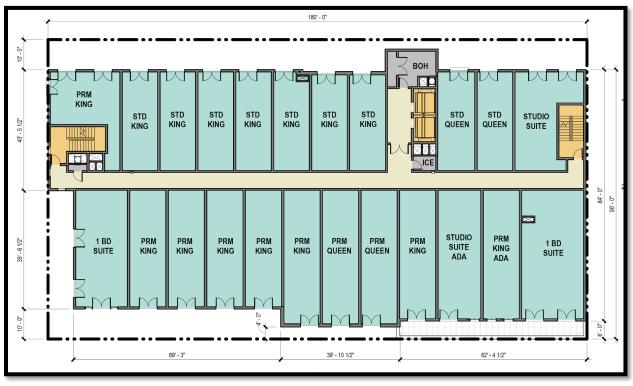


Second Floor – Hotel Rooms

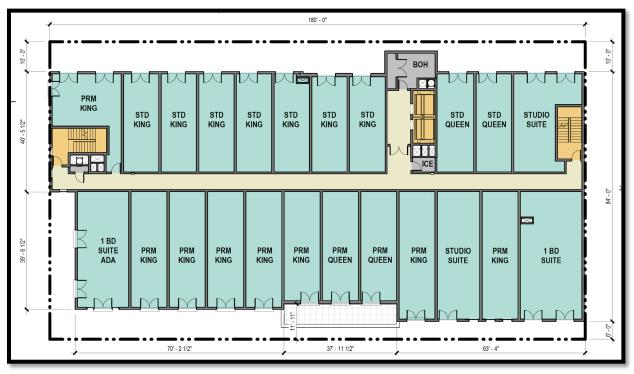


Third Floor – Hotel Rooms

Attachments: (Located at <u>Gwendolyn Hotel (HL 6-22, HL 7-22, HL 8-22, and DDR 2-22) - 609, 611 and 619 NE Third Street |</u> <u>McMinnville Oregon</u> and on file with the Planning Department)



Fourth Floor – Hotel Rooms



Fifth Floor – Hotel Rooms

Attachments: (Located at <u>Gwendolyn Hotel (HL 6-22, HL 7-22, HL 8-22, and DDR 2-22) - 609, 611 and 619 NE Third Street |</u> <u>McMinnville Oregon</u> and on file with the Planning Department)



Roof Deck with Pool, Spa and Dining

Summary of Criteria & Issues

This Downtown Design Review request was submitted for review concurrently with three other land use applications, as allowed by Section 17.72.070 of the MMC. The requested new construction is being reviewed concurrently with a Certificate of Approval for Demolition of a historic resource at 609, 611, and 619 NE Third Street. The Downtown Design Review request is being reviewed following the review and decision on the three Certificates of Approval for Demolition and is contingent upon those applications being approved.

The application (DDR 2-22) is subject to review criteria in Sections 17.33, 17.57, 17.59 and 17.60 of the McMinnville Municipal Code. The goals and policies in Volume II of the Comprehensive Plan are also independent approval criteria for all land use decisions.

The applicant has provided findings to support the request for a Downtown Design Review approval. These will be discussed in detail in Section VII (Conclusionary Findings) below.

II. CONDITIONS:

1. The applicant must demonstrate how construction activities regarding known pollutants residing under the structures onsite will not negatively affect development onsite, and not negatively affect the adjoining properties, including the city's right of ways. (Comprehensive Plan Policy 2.00)

Attachments: (Located at Gwendolyn Hotel (HL 6-22, HL 7-22, HL 8-22, and DDR 2-22) - 609, 611 and 619 NE Third Street McMinnville Oregon and on file with the Planning Department)

Application and Attachments (Provided August 9, 2022) Attachment 1: Supplemental Materials (Provided November 4, 2022) Supplemental Materials (Provided December 15, 2022, and December 19, 2022) Attachment 2: Department/Agency Comments

- 2. The Applicant must demonstrate that its onsite excavation and building demolition activities do not degrade water quality in the area of the site, adjoining properties, the LUST site, the City's Right of Way and downstream users and properties. (Comprehensive Plan Policy 8.00)
- 3. The Applicant must demonstrate compliance with the Department of Environmental Quality and other appropriate agencies that its onsite excavation and building demolition activities do not degrade water quality in the area of the site, adjoining properties, the LUST site, the City's Right of Way and downstream users and properties. (Comprehensive Plan Policy 10.00)
- 4. The applicant shall evaluate the existing sanitary sewer system onsite for defects that allow inflow and infiltration (I&I) of rainwater into the sanitary sewer system. The city has an aggressive I&I program that specifically targets aging sewer laterals. Prior to the issuance of a building permit, the applicant shall revise the plans to show that the existing sewer laterals that serve the buildings, will be video inspected and any defects found in the lateral, will be repaired or replaced. Contact the City Engineering Department for further information and assistance. (Comprehensive Plan Policy #25.00)
- 5. The applicant shall enter into an agreement with the City to perform a sewer capacity analysis. The cost of this analysis shall be borne by the developer. The developer will be responsible for any necessary improvements identified by the capacity analysis. (Comprehensive Plan Policy #25.00)
- Provide detailed plans for the parking structure, email correspondence has been provided by the developers engineer mentioning a possible encroachment into the city right-of-way for the structure of the underground parking. This needs to be reviewed prior to permit issuance. (Comprehensive Plan Policy #33.00)
- 7. Provide details for valet parking so the City can review the location and the size of the parking for approval prior to building permit issuance. (Comprehensive Plan Policy #33.00)
- 8. The Applicant shall demonstrate its design and construction methods will avoid, and then minimize negative impacts related to water and air quality given the onsite and off-site hazards caused by the known hazardous spills associated with the site. (Comprehensive Plan Policy #132.46.00)
- 9. The Applicant shall demonstrate that storm water collection, detention, and drainage is constructed and maintained to restrict negative consequences and minimize adverse effects from the known underground pollution onsite and off-site areas caused by the owner of the site. (Comprehensive Plan Policy #142.00)
- 10. The Applicant shall demonstrate how it will comply with all federal, state and local water and wastewater quality standards, given the DEQ LUST case regarding a hazardous gasoline spill on the site and the deficiencies noted in the Record. (Comprehensive Plan Policy #151.00)
- 11. That the applicant shall include window details in the construction plans submitted for building permit review that depict how all of the windows on the building will be recessed. (McMinnville Municipal Code, 17.59.050(B)(6))

Attachments: (Located at <u>Gwendolyn Hotel (HL 6-22, HL 7-22, HL 8-22, and DDR 2-22) - 609, 611 and 619 NE Third Street</u> <u>McMinnville Oregon</u> and on file with the Planning Department)

- 12. That the applicant shall provide samples or examples of the exterior building colors to the Planning Department for review and approval by the Planning Director prior to application on the building. (McMinnville Municipal Code, 17.59.050(C)(3))
- 13. The applicant will need to submit a sign permit for review and approval prior to the application of any signs to the project. (McMinnville Municipal Code, 17.59.080)

III. ATTACHMENTS:

Due to size, the following documents are located on the project website at <u>Gwendolyn Hotel (HL 6-22, HL 7-22,</u> <u>HL 8-22, and DDR 2-22) - 609, 611 and 619 NE Third Street | McMinnville Oregon</u> and are on file with the Planning Department.

DDR 2-22 Application and Attachments

Original Submittal (August 9, 2022)

- Application Form
- Application Narrative
- Project Structural Analysis
- Project Site Plan and Concept Drawings
- Traffic Impact Analysis
- Memorandum
- Neighborhood Meeting Materials

Supplemental Submittal (November 4, 2022)

- Architectural Plans
- DDR 2-22 OTAK Approvability Memorandum
- Contaminated Media Management Plan (October 13, 2022)
- Traffic Impact Analysis Addendum

Supplemental Submittal (December 15, 2022)

- Letter to City with Additional Findings
- Additional Findings (Exhibits 1 3)
- Additional Findings (Exhibits 4 10)

Supplemental Submittal (December 19, 2022)

- Supplemental Findings, DDR 2-22
- Department/Agency Comments
- Public Testimony

Attachments: (Located at <u>Gwendolyn Hotel (HL 6-22, HL 7-22, HL 8-22, and DDR 2-22) - 609, 611 and 619 NE Third Street</u> <u>McMinnville Oregon</u> and on file with the Planning Department)

IV. COMMENTS:

Agency Comments

This matter was referred to the following public agencies for comment: McMinnville Fire Department, Police Department, Parks and Recreation Department, Engineering and Building Departments, City Manager, and City Attorney, McMinnville School District No. 40, McMinnville Water and Light, Yamhill County Public Works, Yamhill County Planning Department, Recology Western Oregon, Frontier Communications, Comcast, Northwest Natural Gas and Oregon Department of Transportation. The following comments were received:

McMinnville Engineering Department

TRANSPORTATION

Comments and/or conditions of approval related to transportation include:

- ADA Sidewalk and Driveway Standards are now being applied to all new construction and remodels. These standards are intended to meet the current ADA Standards as shown in the "PROWAG" Design Guidelines. The standards can be found at the following webpage: https://www.access-board.gov/files/prowag/PROW-SUP-SNPRM-2013.pdf prior to final occupancy, the applicant shall construct new driveways and sidewalks in the right-of way that conform to these standards.
- Study shows that queue lengths exceed storage length at the eastbound thru and westbound all of 2nd St at Baker St. Queue lengths also exceed storage lengths at the westbound thru and southbound left at the intersection of Johnson St/Lafayette St & 3rd St.

SANITARY SEWER

Comments and/or conditions of approval related to sanitary sewer service include:

- The applicant shall evaluate the existing sanitary sewer system onsite for defects that allow inflow and infiltration (I&I) of rain water into the sanitary sewer system. The city has an aggressive I&I program that specifically targets aging sewer laterals. Prior to the issuance of a building permit, the applicant shall revise the plans to show that the existing sewer laterals that serve the buildings, will be video inspected and any defects found in the lateral, will be repaired or replaced. Contact the City Engineering Department for further information and assistance.
- 2. Sewer Capacity may be an issue with the change of use of the property, the developer shall enter into an agreement with the City to perform a sewer capacity analysis. The cost of this analysis shall be born by the developer.

MISCELLANEOUS

Additional comments and/or suggested conditions of approval:

 In the narrative, Part 4. B. Chapter 17.54.050 Yards part F. Response (Page 23) – 3rd St is listed as a Local Street. It is a Major Collector, please change to reflect the correct street classification.

- 2. Provide detailed plans for the parking structure, email correspondence has been provided by the developers engineer mentioning a possible encroachment into the city right-of-way for the structure of the underground parking. This needs to be reviewed prior to permit issuance.
- 3. Provide details for valet parking so the City can review the location and the size of the parking for approval prior to building permit issuance.
- 4. The engineering department will need to review building permit submittals that show in detail items that could be missing in the applications provided. These reviews will be prior to any issuance of building permits.
- 5. The Contaminated Media Management Plan dated July 20, 2022 is not included in this application. This is a key point of discussion and should be included in the application.
- 6. CPP (Comprehensive Plan Policy): 2.00 "The City of McMinnville shall continue to enforce appropriate development controls on lands with identified building constraints, including, but not limited to, excessive slope, limiting soil characteristics, and natural hazards."
 - a. The Applicant must demonstrate how construction activities regarding known pollutants residing under the structures onsite will not negatively affect development onsite, and not negatively affect the adjoining properties, including the city's right of ways.
- 7. CPP 8.00 "The City of McMinnville shall continue to seek the retention of high water quality standards as defined by federal, state, and local water quality codes, for all the water resources within the planning area."
 - a. The Applicant must demonstrate that its onsite excavation and building demolition activities do not degrade water quality in the area of the site, adjoining properties, the LUST site, the City's Right of Way and downstream users and properties.
- 8. CPP 132.40.05 Conditions of Approval–In accordance with the City's TSP and capital improvements plan (CIP), and based on the level of impact generated by a proposed development, conditions of approval applicable to a development application should include:
 - a. Improvement of on-site transportation facilities,
 - b. Improvement of off-site transportation facilities (as conditions of development approval), including those that create safety concerns, or those that increase a facility's operations beyond the City's mobility standards.
- 9. The Applicant shall demonstrate its demolition, excavation and onsite construction activities do not create safety concerns related to the DEQ LUST matter and its site and known polluted soil and water. Additionally, the Applicant shall demonstrate how its demolition and construction activities will improve the use of the city's off-site transportation facility, including but not limited to underground facility uses.
- 10. CPP 132.46.00 Low impact street design, construction, and maintenance methods should be used first to avoid, and second to minimize, negative impacts related to water quality, air quality, and noise in neighborhoods. (Ord. 4922, February 23, 2010).

- a. The Applicant shall demonstrate its design and construction methods will avoid, and then minimize negative impacts related to water and air quality given the onsite and off-site hazards caused by the known hazardous spills associated with the site.
- 11. CPP 142.00 The City of McMinnville shall insure that adequate storm water drainage is provided in urban developments through review and approval of storm drainage systems, and through requirements for connection to the municipal storm drainage system, or to natural drainage ways, where required.
 - a. The Applicant shall demonstrate that storm water collection, detention, and drainage is constructed and maintained to restrict negative consequences and minimize adverse effects from the known underground pollution onsite and off-site areas caused by the owner of the site.
- 12. CPP 151.00 The City of McMinnville shall evaluate major land use decisions, including but not limited to urban growth boundary, comprehensive plan amendment, zone changes, and subdivisions using the criteria outlined below:
 - a. Federal, state, and local water and waste water quality standards can be adhered to.
 - b. The Applicant shall demonstrate how it will comply with all federal, state and local water and wastewater quality standards, given the DEQ LUST case regarding a hazardous gasoline spill on the site and the deficiencies noted in the Record.

McMinnville Building Department

No building code concerns. Analysis of IEBC appears to be accurate and based on Oregon adopted code.

McMinnville Water and Light

Water: Please contact MW&L to turn off water meters and disconnect customer side of the meter – A16972894, C47575190 & A16972900 prior to demolition of property.

Power: Please contact MW&L to coordinate the removal of existing electric services prior to demolition. The Bindery Event space does not appear to have a dedicated electric service. There will need to be a provision for re-serving the Bindery Event Space with electricity during demolition.

Public Comments

Notice of this request was mailed to property owners located within 300 feet of the subject site on September 8, 2022 and notice of the public hearing was published in the News Register on Tuesday, September 20, 2022 and Friday, September 23, 2022. The following testimony has been received by the Planning Department.

- Email from Kira Barsotti, 09.16.22
- Email from Shanna Dixon, 09.16.22
- Email from Marianne Mills, 09.18.22
- Email from Megan McCrossin, 09.18.22

Attachments: (Located at <u>Gwendolyn Hotel (HL 6-22, HL 7-22, HL 8-22, and DDR 2-22) - 609, 611 and 619 NE Third Street |</u> <u>McMinnville Oregon</u> and on file with the Planning Department)

- Email from Courtney Cunningham, 09.20.22
- Email from Jordan Robinson, 09.20.22
- Email from Phyllice Bradner, 09.20.22
- Email from Victoria Anderson, 09.20.22
- Letter from Marilyn Kosel, 09.20.22
- Letter from Patti Webb, 09.20.22
- Email from Sylla McClellan, 09.21.22
- Email from Meg and Zach Hixson, 09.22.22
- Email from Sharon Julin, 09.25.22
- Email from Daniel Kiser, 09.27.22
- Letter from Carol Dinger, 09.28.22
- Letter from Carol Paddock, 09.28.22
- Letter from Katherine Huit, 09.28.22
- Letter from Jeb Bladine, 09.28.22
- Letter from Practice Hospitality, 09.28.22
- Email from Kellie Peterson, 09.28.22
- Letter from JP and Ames Bierly, 09.28.22
- Memo from Nathan Cooprider, 09.28.22
- Email from Elizabeth Goings, 09.29.22
- Email from Abigail Neilan, 09.29.22
- Letter from Ilsa Perse, 09.29.22
- Email from The Scott Family, 09.29.22
- Email from Mandee Tatum, 10.05.22
- Email from Crystal55dreams, 10.25.22
- Email from Peter and Linda Enticknap, 11.22.22
- Letter from Karen Saxberg, 11.17,22
- Letter from Jeb Bladine, 11.29.22
- Letter from Nathan Cooprider, 11.29.22
- Letter from Ernie Munch, 11.30.22
- Letter from Marilyn Kosel, 11.30.22

V. FINDINGS OF FACT - PROCEDURAL FINDINGS

- 1. The applicant, Mark Vuong, on behalf of HD McMinnville LLC submitted the Downtown Design Review application (DDR 2-22) on August 9, 2022.
- 2. The application was deemed complete on September 7, 2022. Based on that date, the 120-day land use decision time limit expires on January 5, 2023.
- 3. Notice of the application was referred to the following public agencies for comment in accordance with Section 17.72.120 of the Zoning Ordinance: McMinnville Fire Department, Police Department, Parks and Recreation Department, Engineering and Building Departments, City Manager, and City Attorney, McMinnville School District No. 40, McMinnville Water and Light, Yamhill County Public Works, Yamhill County Planning Department, Recology Western Oregon, Frontier Communications, Comcast, Northwest Natural Gas, and the Oregon Department of Transportation on September 7, 2022.

Attachments: (Located at <u>Gwendolyn Hotel (HL 6-22, HL 7-22, HL 8-22, and DDR 2-22) - 609, 611 and 619 NE Third Street</u> <u>McMinnville Oregon</u> and on file with the Planning Department)

Comments received from agencies are addressed in the Decision Document.

- 4. Notice of the application and the September 29, 2022, Historic Landmarks Committee public hearing was mailed to property owners within 300 feet of the subject property in accordance with Section 17.65.070(C) of the Zoning Ordinance on Thursday, September 8, 2021.
- 5. A public hearing notice was published in the News Register on Tuesday, September 20, 2022, and Friday, September 23, 2022.
- 6. On September 29, 2022, the Historic Landmarks Committee held a duly noticed public hearing to consider the request.
- 7. At the public hearing on September 29, 2022, the Historic Landmarks Committee chose to continue the public hearing to December 8, 2022. The applicant requested to extend the 120-day decision deadline by 70 days.
- 8. On November 4, 2022, the applicant provided supplemental application materials based on the requests from the Historic Landmarks Committee.
- 9. On December 1, 2022, the applicant requested, with the concurrence of city staff, to continue the public hearing from December 8, 2022, to January 5, 2023, and to extend the 120-day decision deadline by an additional 30 days for a total extension of 100 days.
- 10. On December 8, the Historic Landmarks Committee continued the public hearing to January 5, 2023.
- 11. On December 15, 2022, and December 19, 2022, the applicant provided supplemental materials per the request of city staff.
- 12. On January 5, 2023, the Historic Landmarks Committee hosted a public hearing, closed the public hearing, deliberated, and rendered a decision.

VI. FINDINGS OF FACT – GENERAL FINDINGS

- 1. **Location:** 609 NE third Street, 611 NE Third Street (Third Street Frontage), 619 NE Third Street. The property identified as Tax Lots 4500, 4300 and 4201, Section 21BC, T. 4 S., R. 4 W., W.M.
- 2. **Size:** Approximately 20,000 square feet.
- 3. **Comprehensive Plan Map Designation:** Commercial
- 4. **Zoning:** C-3 (General Commercial)
- 5. **Overlay Zones/Special Districts:** Downtown Design Standards Area (per Section 17.59.020(A) of the Zoning Ordinance); Reduced Off-Street Parking Requirements Area (per Section 17.60.100); Reduced Landscaping Requirements Area (per Section 17.57.080).
- 6. **Current Use:** Office

Attachments: (Located at <u>Gwendolyn Hotel (HL 6-22, HL 7-22, HL 8-22, and DDR 2-22) - 609, 611 and 619 NE Third Street</u> <u>McMinnville Oregon</u> and on file with the Planning Department)

- a. **Historic Resources:** Historic Resources Inventory Resource Number B859, B872, D876. Primary Significant Contributing property (609 NE Third Street), Secondary Significant Contributing Property (611 NE Third Street) and (619 NE Third Street) in the McMinnville Downtown Historic District.
- b. Other: None
- 8. **Other Features:** There are no significant or distinguishing natural features associated with this property.

9. Utilities:

- a. Water: Water service is available to the subject site.
- b. **Electric:** Power service is available to the subject site.
- c. **Sewer:** Sanitary sewer service is available to the subject site.
- d. Stormwater: Storm sewer service is available to the subject site.
- e. **Other Services:** Other utility services are available to the subject site. Northwest Natural Gas and Comcast is available to serve the site.
- 10. **Transportation:** The site is adjacent to NE Third Street, which is identified as a major collector in the McMinnville Transportation System Plan. Section 17.53.101 of the McMinnville Municipal Code identifies the right-of-way width for major collector streets as 74 feet. The right-of-way width adjacent to the subject site is only 60 feet, but the site is fully developed and within an area with historic buildings constructed up to the property line. Therefore, no right-of-way dedication is required during the course of development of the properties adjacent to NE Third Street.

VII. CONCLUSIONARY FINDINGS:

The Conclusionary Findings are the findings regarding consistency with the applicable criteria for the application. The applicable criteria for a Downtown Design Review request are specified in Section 17.59.040 of the Zoning Ordinance.

In addition, the goals, policies, and proposals in Volume II of the Comprehensive Plan are to be applied to all land use decisions as criteria for approval, denial, or modification of the proposed request. Goals and policies are mandated; all land use decisions must conform to the applicable goals and policies of Volume II. "Proposals" specified in Volume II are not mandated, but are to be undertaken in relation to all applicable land use requests.

Comprehensive Plan Volume II:

The following Goals, Policies, and Proposals from Volume II of the Comprehensive Plan provide criteria applicable to this request:

The implementation of most goals, policies, and proposals as they apply to this application are accomplished through the provisions, procedures, and standards in the city codes and master plans, which are sufficient to adequately address applicable goals, polices, and proposals as they apply to this application.

The following additional findings are made relating to specific Goals and Policies:

GOAL II 1: TO PRESERVE THE QUALITY OF THE AIR, WATER, AND LAND RESOURCES WITHIN THE PLANNING AREA.

- Attachment 1:
 Application and Attachments (Provided August 9, 2022)

 Supplemental Materials (Provided November 4, 2022)

 Supplemental Materials (Provided December 15, 2022, and December 19, 2022)

 Attachment 2:
 Department/Agency Comments

 Attachment 2:
 Public Testimony
- Attachment 3: Public Testimony

2.00 The City of McMinnville shall continue to enforce appropriate development controls on lands with identified building constraints, including, but not limited to, excessive slope, limiting soil characteristics, and natural hazards.

APPLICANT RESPONSE: A draft Contaminated Media Management Plan (CMMP) that addresses all three properties was submitted as Attachment 1 in the supplemental submittals on November 4, 2022 (Contaminated Media Management Plan for 609, 611 and 619 NE Third Street, Evren Northwest, October 13, 2022). The CMMP is a requirement of the Prospective Purchaser Agreement between the Applicant and Oregon Department of Environmental Quality ("DEQ"). As a practical matter, former automotive shops and fuel stations are routinely redeveloped and there is nothing about these buildings that presents a unique risk. The draft CMMP requires removal and safe disposal of any contaminated media (i.e. soil or ground water), and recommends only standard protective measures to mitigate the limited identified risk of petroleum contamination.

This is sufficient to satisfy Goal II of the City's Comprehensive Plan, which implements Statewide Planning Goal 6. Goal 6 requires that the local government establish that there is a reasonable expectation that the use for which land use approval is requested will also be able to comply with the state and federal environmental quality standards that it must satisfy to be built. *Hess v. City of Corvallis*, 70 Or LUBA 283 (2014). The City's comprehensive plan does not address spoil contamination, and with respect to water, Policy 10.00 of the Comprehensive Plan provides that "The City of McMinnville shall cooperate with the Oregon Department of Environmental Quality, the Mid-Willamette Valley Council of Governments, and other appropriate agencies and interests to maintain water quality and to implement agreed upon programs for management of the water resources within the planning area." The Applicant's ongoing work with DEQ through the PPA process is evidence not only that DEQ will provide sufficient oversight to ensure the safety of workers and the public, but also demonstrates that the Application will be able to comply with DEQ's standards.

FINDING: SATISFIED WITH CONDITION OF APPROVAL #1. A Contaminated Media Management Plan (CMMP) was prepared for Oregon Lithoprint, Inc. on July 20, 2022, to address residual petroleum contamination that may be encountered in soil and groundwater in the vicinity of the Oregon Lithoprint site located at 609 NE Third Street due to a former Leaking Underground Storage Tank (LUST). The Lithoprint LUST site involves underground gasoline storage tanks that were removed in the mid-1980s. The tanks were located beneath the sidewalk on the east side of NE Ford Street, just north of NE Third Street. Some gasoline-contaminated soil was excavated during the tank removal, but further investigation indicated that soil contamination extended beneath the O'Dell Building, which is owned by Lithoprint and is adjacent on the east of the former tanks. Groundwater contamination originating at the former tanks' location extends to the southwest beneath NE Ford Street, the Oddfellows Building across NE Ford Street on the west, and into NE Third Street. Soil and groundwater conditions associated with the LUST site have been monitored for the past 30+ years and contamination persists in both soil and groundwater at concentrations exceeding Oregon's cleanup requirements. Lithoprint's consultant produced a Supplemental Site Investigation Summary Report in June 2022 that does not contemplate redevelopment of the O'Dell Building and states:

"Based on the current Site use, the primary potential risk exposure that was identified as being of potential concern is limited to construction worker exposure beneath the southwest corner of the O'Dell Building and in the vicinity of MW-4. This exposure would only present a potential risk if construction or excavation activities were undertaken without appropriate precautions. The potential for unacceptable risk to

Attachments: (Located at <u>Gwendolyn Hotel (HL 6-22, HL 7-22, HL 8-22, and DDR 2-22) - 609, 611 and 619 NE Third Street |</u> <u>McMinnville Oregon</u> and on file with the Planning Department)

construction workers beneath the O'Dell Building is further limited by the fact that the building would need to be razed or excavation activities would need to be conducted within the existing building footprint for potential exposures to occur."

This implies that if the building is razed and excavation occurs, there is a potential exposure that should be considered. The Supplemental Site Investigation Summary Report does not recommend whether additional remedial activities should occur if the O'Dell Building is demolished and allows access to contaminated soil. The Supplemental Site Investigation Summary Report should be expanded to consider the demolition of the O'Dell building.

On November 4, 2022, the applicant provided an Contaminated Media Management Plan for 609, 611 and 619 NE Third Streets dated October 13, 2022.

CONDITION OF APPROVAL #1: The applicant must demonstrate how construction activities regarding known pollutants residing under the structures onsite will not negatively affect development onsite, and not negatively affect the adjoining properties, including the city's right of ways.

APPLICANT RESPONSE: None

FINDING: SATISFIED WITH CONDITION OF APPROVAL #2. A Contaminated Media Management Plan (CMMP) was prepared for Oregon Lithoprint, Inc. on July 20, 2022, to address residual petroleum contamination that may be encountered in soil and groundwater in the vicinity of the Oregon Lithoprint site located at 609 NE Third Street due to a former Leaking Underground Storage Tank (LUST).

CONDITION OF APPROVAL #2: The Applicant must demonstrate that its onsite excavation and building demolition activities do not degrade water quality in the area of the site, adjoining properties, the LUST site, the City's Right of Way and downstream users and properties.

10.00 The City of McMinnville shall cooperate with the Oregon Department of Environmental Quality, the Mid-Willamette Valley Council of Governments, and other appropriate agencies and interests to maintain water quality and to implement agreed upon programs for management of the water resources within the planning area.

APPLICANT RESPONSE: None

FINDING: SATISFIED WITH CONDITION OF APPROVAL #3. A Contaminated Media Management Plan (CMMP) was prepared for Oregon Lithoprint, Inc. on July 20, 2022, to address residual petroleum contamination that may be encountered in soil and groundwater in the vicinity of the Oregon Lithoprint site located at 609 NE Third Street due to a former Leaking Underground Storage Tank (LUST).

CONDITION OF APPROVAL #3: The Applicant must demonstrate compliance with the Department of Environmental Quality and other appropriate agencies that its onsite excavation and building demolition activities do not degrade water quality in the area of the site, adjoining properties, the LUST site, the City's Right of Way and downstream users and properties.

Attachments: (Located at <u>Gwendolyn Hotel (HL 6-22, HL 7-22, HL 8-22, and DDR 2-22) - 609, 611 and 619 NE Third Street</u>] <u>McMinnville Oregon</u> and on file with the Planning Department)

^{8.00} The City of McMinnville shall continue to seek the retention of high water quality standards as defined by federal, state, and local water quality codes, for all the water resources within the planning area.

GOAL IV 1: TO ENCOURAGE THE CONTINUED GROWTH AND DIVERSIFICATION OF McMINNVILLE'S ECONOMY IN ORDER TO ENHANCE THE GENERAL WELL-BEING OF THE COMMUNITY AND PROVIDE EMPLOYMENT OPPORTUNITIES FOR ITS CITIZENS.

APPLICANT RESPONSE: The proposed development will provide short-term lodging and retail services for the downtown McMinnville community. These services will both meet an identified demand and provide employment to local residents. The current businesses on the site employ approximately 20 people; the proposed development is expected to employ approximately 60 people. These employment opportunities will include hospitality, service industry, and management positions

COMMERCIAL DEVELOPMENT

GOAL IV 2: TO ENCOURAGE THE CONTINUED GROWTH OF McMINNVILLE AS THE COMMERCIAL CENTER OF YAMHILL COUNTY IN ORDER TO PROVIDE EMPLOYMENT OPPORTUNITIES, GOODS, AND SERVICES FOR THE CITY AND COUNTY RESIDENTS.

APPLICANT RESPONSE: This Comprehensive Plan policy is supplemented by several documents including the 2013 Urban Renewal Area Plan⁶ (Area Plan), the 2013 Economic Opportunities Analysis (EOA), the 2019 MAC-Town 2032 Economic Development Strategic Plan⁷ (MAC-Town 2032), and the 2020 McMinnville Growth Management and Urbanization Plan (MGMUP). The site is within the McMinnville Urban Renewal Area and downtown McMinnville is the focus of MAC-Town 2032.

Infrastructure Improvements

The Area Plan includes reconstruction of the 3rd Street Streetscape, which is currently in the conceptual design phase. Depending on the timing of the development, the project may be able to participate in construction of the streetscape improvements.

Economic Opportunities

The EOA identifies limited durations of tourism visitation as a factor affecting community economic development. The analysis found that visitors tend not to stay overnight, but rather are often day visitors, and do not appear to be making substantial expenditures while in the area. A key challenge for the future, as identified in this analysis, is to provide more and better value-added opportunities for visitors to spend more time and money while visiting the McMinnville area.

Hospitality and Tourism

As noted above, the application is consistent with the 2019 MAC-Town 2032 Economic Development Strategic Plan. Goal 6 of MAC-Town 2032 particularly encourages downtown McMinnville to "Be a leader in Hospitality and Place-Based Tourism" and identifies hotel stays and retail sales as performance measures. Action items within that goal identify additional high-quality hospitality offerings and additional conference space. Focus groups participating in MAC Town

GOAL IV 3: TO ENSURE COMMERCIAL DEVELOPMENT THAT MAXIMIZES EFFICIENCY OF LAND USE THROUGH UTILIZATION OF EXISTING COMMERCIALLY DESIGNATED LANDS, THROUGH APPROPRIATELY LOCATING FUTURE NEIGHBORHOOD-SERVING AND OTHER COMMERCIAL LANDS, AND DISCOURAGING STRIP DEVELOPMENT.

- Attachment 1:
 Application and Attachments (Provided August 9, 2022)

 Supplemental Materials (Provided November 4, 2022)

 Supplemental Materials (Provided December 15, 2022, and December 19, 2022)

 Attachment 2:
 Department/Agency Comments
- Attachment 3: Public Testimony

22.00 The maximum and most efficient use of existing commercially designated lands will be encouraged as will the revitalization and reuse of existing commercial properties.

APPLICANT RESPONSE: The proposed development is a commercial development on properties zoned C-3 and designated for commercial uses and development. The building meets the applicable development standards for the zone and site will intensify the uses on the site and maximize the efficiency of a key site within downtown McMinnville.

The site is located within the McMinnville Urban Renewal Area (Area). The City's Urban Renewal Plan notes that the programs and infrastructure improvements proposed within the Area will "maximize the efficient use of land by encouraging more intense uses on lands already developed or designated for urban development, will help keep the urban pattern compact, and will prevent sprawl and strip development."⁸ The Gwendolyn Hotel, along with its associated retail and restaurant spaces, will redevelop three, one- to two-story buildings, while enhancing the adjacent pedestrian environment. This aids in achieving Goal III of the Area which is to encourage a unique district identity through enhancing the physical appearance of the district and providing active use opportunities within the Area. The redevelopment of the site will intensify the use of a key site within the downtown McMinnville commercial area and enhance its status as the retail center of McMinnville.

In addition to urban renewal policies, Principle #5 of the Growth Management and Urbanization Plan calls for "Density. Adopt policies that allow the market to increase densities and push it to do so in some instances." The plan notes that "activity centers" are the appropriate locations for these increases in density, and the Framework Plan identifies downtown McMinnville as one of four "activity centers," and the largest. Though this Framework Plan is not an adopted Comprehensive Plan map, it does illustrate the City's plans to meet its housing and employment needs during the planning horizon.

FINDING: SATISFIED. The proposed project maximizes the existing commercially designated lands by building a higher density commercial program on the site, which will also serve to revitalize the east side of Third Street that was identified as a redevelopment area in the adopted 2000 Downtown Improvement Plan.

25.00 Commercial uses will be located in areas where conflicts with adjacent land uses can be minimized and where city services commensurate with the scale of development are or can be made available prior to development.

FINDING: SATISFIED WITH CONDITIONS OF APPROVAL #4 and #5. Higher density commercial development in the city center utilizes existing infrastructure efficiencies. The following conditions of approval will need to be met to ensure that the existing infrastructure will support the development.

CONDITION OF APPROVAL #4: The applicant shall evaluate the existing sanitary sewer system onsite for defects that allow inflow and infiltration (I&I) of rain water into the sanitary sewer system. The city has an aggressive I&I program that specifically targets aging sewer laterals. Prior to the issuance of a building permit, the applicant shall revise the plans to show that the existing sewer laterals that serve the buildings, will be video inspected and any defects found in the lateral, will be repaired or replaced. Contact the City Engineering Department for further information and assistance.

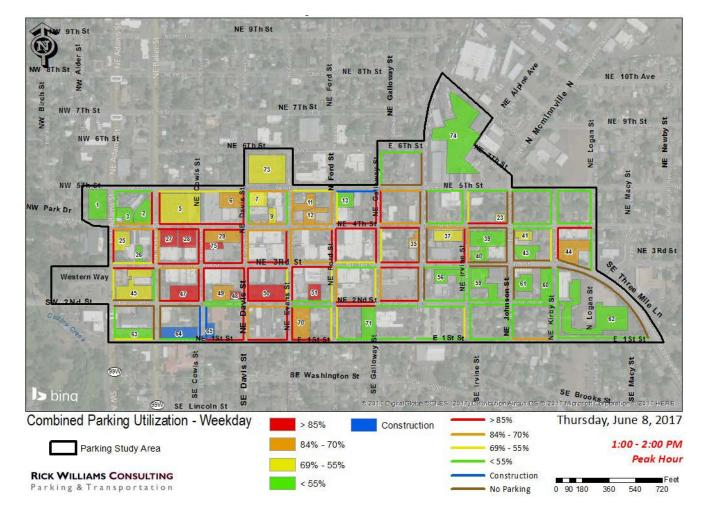
CONDITION OF APPROVAL #5: The applicant shall enter into an agreement with the City to perform a sewer capacity analysis. The cost of this analysis shall be borne by the developer. The developer will be

Attachments: (Located at <u>Gwendolyn Hotel (HL 6-22, HL 7-22, HL 8-22, and DDR 2-22) - 609, 611 and 619 NE Third Street |</u> <u>McMinnville Oregon</u> and on file with the Planning Department)

26.00 The size of, scale of, and market for commercial uses shall guide their locations. Large-scale, regional shopping facilities, and heavy traffic-generating uses shall be located on arterials or in the central business district and shall be located where sufficient land for internal traffic circulation systems is available (if warranted) and where adequate parking and service areas can be constructed.

FINDING: SATISFIED. The replacement plan project will be located in the Central Business District. The Transportation Impact Analysis provided as part of the application indicates that all intersections studied perform within mobility standards with the project as developed. No mitigation measures were identified.

Parking in the core downtown area is limited. However, a utilization study conducted in 2017 identified that parking on Ford Street between 3rd and 4th Streets was maximized at the peak hour of a weekday. Although the McMinnville Municipal Code does not require the provision of off-street parking for new developments on this site, the replacement project is providing 67 off-street parking stalls in an underground parking structure.



Attachments: (Located at <u>Gwendolyn Hotel (HL 6-22, HL 7-22, HL 8-22, and DDR 2-22) - 609, 611 and 619 NE Third Street |</u> <u>McMinnville Oregon</u> and on file with the Planning Department)

(City of McMinnville, Oregon, Downtown Strategic Parking Management Plan, March 27, 2018, page 17)

33.00 Encourage efficient use of land for parking; small parking lots and/or parking lots that are broken up with landscaping and pervious surfaces for water quality filtration areas. Large parking lots shall be minimized where possible. All parking lots shall be interspersed with landscaping islands to provide a visual break and to provide energy savings by lowering the air temperature outside commercial structures on hot days, thereby lessening the need for inside cooling. (Ord.4796, October 14, 2003)

FINDING: SATISFIED WITH CONDITION OF APPROVAL #6 AND #7. . Although the McMinnville Municipal Code does not require the provision of off-street parking for new developments on this site, the replacement project is providing 67 off-street parking stalls in an underground parking structure.

CONDITION OF APPROVAL #6: Provide detailed plans for the parking structure, email correspondence has been provided by the developers engineer mentioning a possible encroachment into the city right-of-way for the structure of the underground parking. This needs to be reviewed prior to permit issuance.

CONDITION OF APPROVAL #7: Provide details for valet parking so the City can review the location and the size of the parking for approval prior to building permit issuance.

GOAL IV 4: TO PROMOTE THE DOWNTOWN AS A CULTURAL, ADMINISTRATIVE, SERVICE, AND RETAIL CENTER OF McMINNVILLE.

Downtown Development Policies:

- 36.00 The City of McMinnville shall encourage a land use pattern that:
 - 1. Integrates residential, commercial, and governmental activities in and around the core of the city.
 - 2. Provides expansion room for commercial establishments and allows dense residential development.
 - 3. Provides efficient use of land for adequate parking areas.
 - 4. Encourages vertical mixed commercial and residential uses; and,
 - 5. Provides for a safe and convenient auto-pedestrian traffic circulation pattern. (Ord.4796, October 14, 2003)

FINDING: SATISFIED.

37.00 The City of McMinnville shall strongly support, through technical and financial assistance, the efforts of the McMinnville Downtown Steering Committee to implement those elements of Phase II of the "Downtown Improvement Plan" that are found proper, necessary, and feasible by the City. (Ord.4796, October 14, 2003)

FINDING: NOT APPLICABLE. Phase II of the Downtown Improvement Plan is a list of public improvement projects that are not associated with this application.

Attachments: (Located at <u>Gwendolyn Hotel (HL 6-22, HL 7-22, HL 8-22, and DDR 2-22) - 609, 611 and 619 NE Third Street |</u> <u>McMinnville Oregon</u> and on file with the Planning Department)

Attachment 3: Public Testimony

FINDING: SATISFIED. The City provides grants and loans to encourage the renovation and rehabilitation of buildings in the downtown area.

The extant structure at 609 NE Third Street is not of historical significance or unique design.

44.00 The City of McMinnville shall encourage, but not require, private businesses downtown to provide offstreet parking and on-site traffic circulation for their employees and customers.

FINDING: SATISFIED. The replacement plan project is providing an off-street underground parking structure with 67 parking stalls.

GOAL VI 1: TO ENCOURAGE DEVELOPMENT OF A TRANSPORTATION SYSTEM THAT PROVIDES FOR THE COORDINATED MOVEMENT OF PEOPLE AND FREIGHT IN A SAFE AND EFFICIENT MANNER.

127.00 The City of McMinnville shall encourage the provision of off-street parking where possible, to better utilize existing and future roadways and rights-of-way as transportation routes.

FINDING: SATISFIED. The replacement plan project is providing an off-street underground parking structure with 67 parking stalls.

- 132.40.05 Conditions of Approval–In accordance with the City's TSP and capital improvements plan (CIP), and based on the level of impact generated by a proposed development, conditions of approval applicable to a development application should include:
 - 1. Improvement of on-site transportation facilities,
 - 2. Improvement of off-site transportation facilities (as conditions of development approval), including those that create safety concerns, or those that increase a facility's operations beyond the City's mobility standards; and
 - 3. Transportation Demand Management strategies. (Ord. 4922, February 23, 2010)

FINDING: SATISFIED. Due to the size of the replacement plan project, the City required the applicant to provide a Transportation Impact Analysis that identified no need for mitigating measures with the development of the project.

132.46.00 Low impact street design, construction, and maintenance methods should be used first to avoid, and second to minimize, negative impacts related to water quality, air quality, and noise in neighborhoods. (Ord. 4922, February 23, 2010)

FINDING: SATISFIED WITH CONDITION OF APPROVAL #8:

- Attachment 1:Application and Attachments (Provided August 9, 2022)
Supplemental Materials (Provided November 4, 2022)
Supplemental Materials (Provided December 15, 2022, and December 19, 2022)Attachment 2:Department/Agency Comments
- Attachment 3: Public Testimony

CONDITION OF APPROVAL #8: The Applicant shall demonstrate its design and construction methods will avoid, and then minimize negative impacts related to water and air quality given the onsite and off-site hazards caused by the known hazardous spills associated with the site.

142.00 The City of McMinnville shall insure that adequate storm water drainage is provided in urban developments through review and approval of storm drainage systems, and through requirements for connection to the municipal storm drainage system, or to natural drainage ways, where required.

FINDING: SATISFIED WITH CONDITION OF APPROVAL #9:

CONDITION OF APPROVAL #9: The Applicant shall demonstrate that storm water collection, detention, and drainage is constructed and maintained to restrict negative consequences and minimize adverse effects from the known underground pollution onsite and off-site areas caused by the owner of the site.

- 151.00 The City of McMinnville shall evaluate major land use decisions, including but not limited to urban growth boundary, comprehensive plan amendment, zone changes, and subdivisions using the criteria outlined below:
 - 1. Sufficient municipal water system supply, storage and distribution facilities, as determined by McMinnville Water and Light, are available or can be made available, to fulfill peak demands and ensure fire flow requirements and to meet emergency situation needs.
 - 2. Sufficient municipal sewage system facilities, as determined by the City Public Works Department, are available, or can be made available, to collect, treat, and dispose of maximum flows of effluents.
 - 3. Sufficient water and sewer system personnel and resources, as determined by McMinnville Water and Light and the City, respectively, are available, or can be made available, for the maintenance and operation of the water and sewer systems.
 - 4. Federal, state, and local water and wastewater quality standards can be adhered to.
 - 5. Applicable policies of McMinnville Water and Light and the City relating to water and sewer systems, respectively, are adhered to.

FINDING: SATISFIED WITH CONDITION OF APPROVAL #10:

CONDITION OF APPROVAL #10: The Applicant shall demonstrate how it will comply with all federal, state and local water and wastewater quality standards, given the DEQ LUST case regarding a hazardous gasoline spill on the site and the deficiencies noted in the Record.

GOAL X 1: TO PROVIDE OPPORTUNITIES FOR CITIZEN INVOLVEMENT IN THE LAND USE DECISION MAKING PROCESS ESTABLISHED BY THE CITY OF McMINNVILLE.

GOAL X 2: TO MAKE EVERY EFFORT TO ENGAGE AND INCLUDE A BROAD CROSS SECTION OF THE COMMUNITY BY MAINTAINING AN ACTIVE AND OPEN CITIZEN INVOLVEMENT PROGRAM THAT IS ACCESSIBLE TO ALL MEMBERS OF THE COMMUNITY AND ENGAGES THE COMMUNITY DURING DEVELOPMENT AND IMPLEMENTATION OF LAND USE POLICIES AND CODES.

Attachments: (Located at <u>Gwendolyn Hotel (HL 6-22, HL 7-22, HL 8-22, and DDR 2-22) - 609, 611 and 619 NE Third Street</u> <u>McMinnville Oregon</u> and on file with the Planning Department)

Policy 188.00 The City of McMinnville shall continue to provide opportunities for citizen involvement in all phases of the planning process. The opportunities will allow for review and comment by community residents and will be supplemented by the availability of information on planning requests and the provision of feedback mechanisms to evaluate decisions and keep citizens informed.

APPLICANT'S RESPONSE: None.

FINDING: SATISFIED. The process for a Certificate of Approval for Demolition provides an opportunity for citizen involvement throughout the process through the public notice and the public hearing process. Throughout the process, there are opportunities for the public to review and obtain copies of the application materials and the completed staff report prior to the advertised public meeting(s). All members of the public have access to provide testimony and ask questions during the public review and meeting process.

McMinnville Zoning Ordinance

The following Sections of the McMinnville Zoning Ordinance (Ord. No. 3380) provide criteria applicable to the request:

Chapter 17.03. General Provisions

<u>17.03.020 Purpose.</u> The purpose of this ordinance is to encourage appropriate and orderly physical development in the City through standards designed to protect residential, commercial, industrial, and civic areas from the intrusions of incompatible uses; to provide opportunities for establishments to concentrate for efficient operation in mutually beneficial relationship to each other and to shared services; to provide adequate open space, desired levels of population densities, workable relationships between land uses and the transportation system, and adequate community facilities; to provide assurance of opportunities for effective utilization of the land resource; and to promote in other ways public health, safety, convenience, and general welfare.

APPLICANT'S RESPONSE: None.

FINDING: SATISFIED. The purpose of the Zoning Ordinance is met by the proposal as described in the Conclusionary Findings contained in this Decision Document.

Chapter 17.33. C 3, General Commercial

17.33.010 Permitted uses.

APPLICANT'S RESPONSE: The proposed mixed-use building includes Lodging (hotels and motels), Restaurant, Parking Structure or Lot, and Retail uses. Lodging uses are permitted in the C-2 zone and the remaining uses are listed as permitted in the C-3 zone.

FINDING: SATISFIED.

17.33.030 Yard requirements.

Except as provided in Section 17.54.050, and "A" and "B" below, there shall be no required yards in a C-3 zone:

- A. Side yard shall not be less than twenty feet when adjacent to a residential zone;
 B. Rear vard shall not be less than twenty feet when adjacent to a residential zone. (Ord. 4912 §3.)
- *B.* Rear yard shall not be less than twenty feet when adjacent to a residential zone. (Ord. 4912 §3, 2009; Ord. 4128 (part), 1981; Ord. 3380 (part), 1968).

APPLICANT'S RESPONSE: The site is adjacent to properties zoned C-3, and these setback requirements are not applicable.

FINDING: SATISFIED.

17.33.040 Building height.

In a C-3 zone, buildings shall not exceed a height of eighty feet. (Ord. 4128 (part), 1981; Ord. 3380 (part), 1968).

APPLICANT'S RESPONSE: The proposed building height is 75 ft. 4 in., less than the maximum height of 80 ft. This standard is met.

FINDING: SATISFIED. Note that Sheet A3.01 in the amended architectural plans provided on November 4, 2022, indicates that the height of the elevator tower is 79 feet. However, per Section 17.54.040, elevator towers are not subject to the building height limitations.

17.33.050 Use limitations.

In a C-3 zone, outside storage abutting or facing a residential zone shall be enclosed by a sight obscuring fence. The fence shall obstruct the storage from view on the sides of the property abutting or facing a residential zone. The fence shall be of such material and design as will not detract from adjacent residences, shall be free of advertising, and shall be constructed according to plans submitted by the owner or authorized agent and approved by the Planning Director. Outside storage in a required yard shall not exceed ten feet in height. (Ord. 4477 §3, 1990).

APPLICANT'S RESPONSE: No outside storage is proposed. These standards are not applicable.

FINDING: NOT APPLICABLE

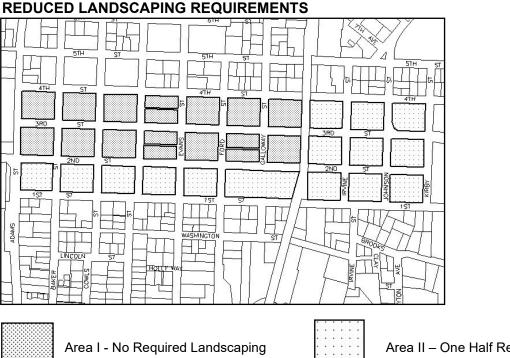
Chapter 17.57, Landscaping

<u>**17.57.080**</u> Central business district. The central business district shall be divided into two areas as defined in this section:

- A. Area I is that area between Adams Street and the railroad tracks and between Second and Fourth Streets. The landscaping requirements set forth herein shall not apply to this portion of the central business district, except for the provision of street trees according to the city's master plan;
- B. Area II is defined as being that area between Adams and Kirby Streets from First to Fourth Streets, excluding the area in subsection A above. One-half of the landscaping requirements set forth in Section 15.57.050 above shall apply to this area. (Ord. 5027 §2, 2017; Ord. 4128 (part), 1981; Ord. 3380 (part), 1968).

Attachments: (Located at <u>Gwendolyn Hotel (HL 6-22, HL 7-22, HL 8-22, and DDR 2-22) - 609, 611 and 619 NE Third Street</u> <u>McMinnville Oregon</u> and on file with the Planning Department)

Attachment 3: Public Testimony



Area II – One Half Required Landscaping

APPLICANT'S RESPONSE: No response.

FINDING: SATISFIED. Project site is in Area 1 and no landscaping is required. The applicant will not need to submit a landscape plan for review.

Chapter 17.59, Downtown Design Guidelines

17.59.020. Applicability.

- The provisions of this Chapter shall apply to all lands located within the area bounded to the west Α. by Adams Street, to the north by 4th Street, to the east by Kirby Street, and to the south by 1st Street. Lands immediately adjacent to the west of Adams Street, from 1st Street to 4th Street, are also subject to the provisions of this Chapter.
- The provisions of this ordinance shall apply to the following activities conducted within the above В. described area:
 - 1. All new building construction;
 - 2. Any exterior building or site alteration; and,
 - All new signage. 3.
- C. This ordinance shall not apply to the following activities or uses:
 - 1. Maintenance of the exterior of an existing structure, such as re-roofing, re-siding, or repainting where similar materials and colors are used that comply with this ordinance;
 - 2. Interior remodeling; and,
 - Single-family detached housing. З.

- D. The Planning Director shall determine whether any proposed maintenance activity complies with this ordinance and whether the proposed activity is subject to the review procedures contained in this chapter.
- E. This ordinance shall apply only to those portions of a building or sign that are proposed for construction or modification and shall not extend to other elements of the building or sign that may be out of compliance with the requirements of this ordinance (i.e., a permit to replace a single window shall not require that all other windows on the building that may be out of compliance with this ordinance to be replaced, unless such action is initiated by the property owner). However, if a building should be destroyed due to fire, accident, or an act of God, the new or replacement structure shall be rebuilt to conform to the requirements of this ordinance. (Ord. 5034 §2, 2017; Ord. 4797 §1, 2003).

APPLICANT'S RESPONSE: The site is located at the northeast corner of NE 3rd and Ford streets. The provisions of this chapter are applicable. The proposed development is new building construction, and the provisions of this ordinance are applicable.

FINDING: SATISFIED. The project is new construction located in the Downtown Design Overlay.

17.59.030 Review Process.

- A. An application for any activity subject to the provisions of this ordinance shall be submitted to the Planning Department and shall be subject to the procedures listed in (B) through (E) below.
- B. Applications shall be submitted to the Planning Department for initial review for completeness as stated in Section 17.72.040. The application shall include the following information:
 - 1. The applicant shall submit two (2) copies of the following information:
 - a. A site plan (for new construction or for structural modifications).
 - b. Building and construction drawings.
 - c. Building elevations of all visible sides.
 - 2. The site plan shall include the following information:
 - a. Existing conditions on the site including topography, streetscape, curbcuts, and building condition.
 - b. Details of proposed construction or modification to the existing structure.
 - c. Exterior building elevations for the proposed structure, and also for the adjacent structures.
 - 3. A narrative describing the architectural features that will be constructed and how they fit into the context of the Downtown Historic District.
 - 4. Photographs of the subject site and adjacent property.
 - 5. Other information deemed necessary by the Planning Director, or his/her designee, to allow review of the applicant's proposal. The Planning Director, or his/her designee, may also waive the submittal of certain information based upon the character and complexity (or simplicity) of the proposal.
- C. Review Process
 - 1. Applications shall be submitted to the Planning Department for initial review for completeness as stated in Section 17.72.040. The Planning Director shall review the application and determine whether the proposed activity is in compliance with the requirements of this ordinance.
 - 2. The Planning Director may review applications for minor alterations subject to the review criteria stated in Section 17.59.040. The Historic Landmarks Committee shall review applications for major alterations and new construction, subject to the review criteria stated in

Attachments: (Located at <u>Gwendolyn Hotel (HL 6-22, HL 7-22, HL 8-22, and DDR 2-22) - 609, 611 and 619 NE Third Street</u> <u>McMinnville Oregon</u> and on file with the Planning Department)

Section 17.59.040. It shall be the Planning Director's decision as to whether an alteration is minor or major.

- 3. Notification shall be provided for the review of applications for major alterations and new construction, subject to the provisions of Section 17.72.110.
 - a. The Historic Landmarks Committee shall meet within 30 (thirty) days of the date the application was deemed complete by the Planning Department. The applicant shall be notified of the time and place of the review and is encouraged to be present, although their presence shall not be necessary for action on the plans. A failure by the Planning Director or Historic Landmarks Committee, as applicable, to review within 30 (thirty) days shall be considered an approval of the application.
 - b. If the Planning Director or Historic Landmarks Committee, as applicable, finds the proposed activity to be in compliance with the provisions of this ordinance, they shall approve the application.
 - c. If the Planning Director or Historic Landmarks Committee, as applicable, finds the proposed activity in noncompliance with the provisions of this ordinance, they may deny the application, or approve it with conditions as may be necessary to bring the activity into compliance with this ordinance.

APPLICANT'S RESPONSE: This application has been submitted as described. A site plan is included as Sheet A1.01; building and construction drawings are included as Sheets A2.01-A2.02; and building elevations are included as Sheets A3.01-A3.02 and A 6.01-A6.03. An existing conditions plan is included as Sheet 1; details of proposed construction are included in the architectural plans; exterior building elevations are included in Sheets A1.01-A7.04; and adjacent structure elevations are shown on Sheet A3.01-A3.02. This document is the narrative. A discussion of the proposed building as it relates to the context of the Downtown Historic District is addressed throughout this document. Photographs of the subject site and adjacent property are included in Sheets 2 and A0.01. While not required by the zoning regulations, the Planning Director has indicated that a traffic impact analysis (TIA) is required. The TIA is included as Appendix B. No other information was identified as required for the submittal. The proposed application is for new construction and a waiver, both of which are subject to review and approval by the Historic Landmarks Committee at a public hearing. A waiver is requested to the provisions of 17.59.050.B.1 to allow the building to appear as three stories rather than two stories at the corner.

FINDING: SATISFIED. The applicant submitted an application as required, and the application was reviewed by the Historic Landmarks Committee as it consists of new construction. Notification was provided to property owners within 300 feet of the subject site, which exceeds the distance required by Section 17.72.110. However, the application was submitted concurrently with three other land use applications, so all four applications are reviewed under the hearing procedure that affords the most opportunity for public hearing and notice, per Section 17.72.070 of the Zoning Ordinance. The other three land use applications required a 300 foot notification distance, which was used for the Downtown Design Review application as well.

17.59.030 Review Process.

D. Waiver Process

A guideline or standard contained in this ordinance may be waived as part of the design review process when it can be demonstrated that the proposed design satisfies or exceeds the downtown design goals and objectives of this ordinance. If a waiver is requested, the applicant must explain

Attachments: (Located at Gwendolyn Hotel (HL 6-22, HL 7-22, HL 8-22, and DDR 2-22) - 609, 611 and 619 NE Third Street <u>McMinnville Oregon</u> and on file with the Planning Department)

Application and Attachments (Provided August 9, 2022) Attachment 1: Supplemental Materials (Provided November 4, 2022) Supplemental Materials (Provided December 15, 2022, and December 19, 2022) Attachment 2: Department/Agency Comments

Attachment 3: Public Testimony

in their application how the proposed design satisfies or exceeds these goals and objectives. A request for a waiver to the standards of this ordinance shall be reviewed by the McMinnville Historic Landmarks Committee, as described in Section 17.59.030(C)(2).

APPLICANT'S RESPONSE: Per their supplemental submittal on November 4, 2022, the applicant revised their design so that they no longer needed a waiver from the Downtown Design Review criteria.

FINDING: NOT APPLICABLE.

17.59.040 Review Criteria

- A. In addition to the guidelines and standards contained in this ordinance, the review body shall base their decision to approve, approve with conditions, or deny the application, on the following criteria:
 - 1. The City's historic preservation policies set forth in the Comprehensive Plan;
 - 2. If a structure is designated as a historic landmark on the City's Historic Resources Inventory or is listed on the National Register for Historic Places, the City's historic preservation regulations in Chapter 17.65, and in particular, the standards and guidelines contained in Section 17.65.060(2); and

APPLICANT'S RESPONSE: The City's historic preservation policies of the Comprehensive Plan are addressed in Section 5 of this narrative (original application).

The building at 609 NE 3rd Street is designated as a historic landmark and the buildings at 611 and 619 NE 3rd Street are located within a National Historic District. The requirements of Chapter 17.65 are addressed in Section 4.H of this narrative (original application).

FINDING: SATISFIED. This is not a review of a modification to a historic resource; it is new construction.

17.59.040 Review Criteria

- 3. If applicable (waiver request), that all of the following circumstances are found to exist:
 - a. There is a demonstrable difficulty in meeting the specific requirements of this Chapter due to a unique or unusual aspect of the site, an existing structure, or proposed use of the site;
 - b. There is demonstrable evidence that the alternative design accomplishes the purpose of this Chapter in a manner that is equal or superior to a project designed consistent with the standards contained herein; and
 - c. The waiver requested is the minimum necessary to alleviate the difficulty of meeting the requirements of this Chapter. (Ord. 5034 §2, 2017; Ord. 4797 §1, 2003).

APPLICANT'S RESPONSE: (*Per the applicant's November 4, 2022, supplemental submittal*), the building design has been revised to meet the height provisions of 17.59.050.B.1. Therefore, the requested waiver is no longer required.

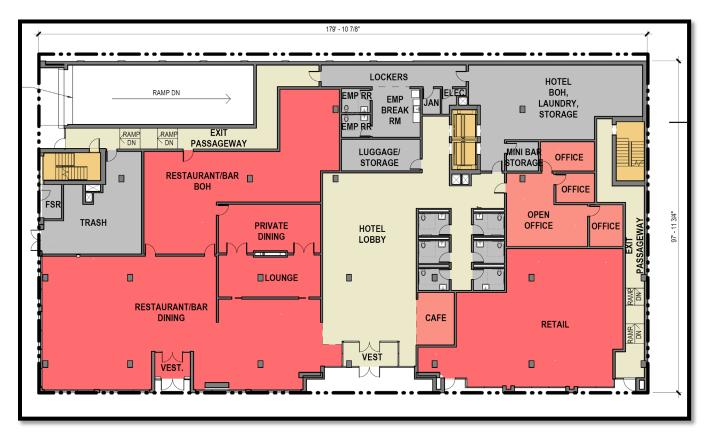
FINDING: NOT APPLICABLE

17.59.050 Building and Site Design.

- A. Building Setback.
 - 1. Except as allowed by this ordinance, buildings shall maintain a zero setback from the sidewalk or property line.
 - 2. Exceptions to the setback requirements may be granted to allow plazas, courtyards, dining space, or rear access for public pedestrian walkways.

APPLICANT'S RESPONSE: As shown in the Level 01 – Floor Plan on Sheet A2.01, the proposed development maintains a 0 ft. setback from the sidewalk to the west and south, except for a 6 ft. recess in front of the main entrance that provides a vestibule to the hotel lobby. The building at grade is set back 2 ft. from the northern property line to avoid compromising the foundations of the adjacent structures to the north.

FINDING: SATISFIED. The City concurs with the applicant's findings. The proposed site plan for the building and development show construction of the new building with zero setbacks from the property lines:



17.59.050 Building and Site Design

- B. Building Design.
 - 1. Buildings should have massing and configuration similar to adjacent or nearby historic buildings on the same block. Buildings situated at street corners or intersections should be, or appear to be, two-story in height.

- Attachment 1: Application and Attachments (Provided August 9, 2022) Supplemental Materials (Provided November 4, 2022) Supplemental Materials (Provided December 15, 2022, and December 19, 2022) Attachment 2: Department/Agency Comments Attachment 2: Dublic Testimonu
- Attachment 3: Public Testimony

APPLICANT'S RESPONSE: (*Per the applicant's November 4, 2022, supplemental submittal*). Though described as a design standard, given the use of the word "should," this criterion can be applied as a guideline that can be met in more than one way.

In response to the first component of this criterion, the 3rd Street façades have been refined to appear as three separate buildings. The westernmost section of the building is clad in white brick; the center portion of the building is clad in buff brick; and the eastern portion of the building is clad in red brick. In addition to the differences in material and color, each of the three building expressions have distinct massing and varied window detailing, cornice elements, and Juliet balconies. The westernmost section has a 2-story base and 3 levels above that step back 10 feet on both 3rd Street and Ford Street. The center portion has a 2-story base with a 3-foot setback on levels three and four, and the fifth level stepping back an additional 8 feet. The eastern portion has a 3-story base and two levels above that setback 5 feet.

The overall building height and ground-floor dimensions of the proposed building are unchanged, but has been broken into three distinct expressions. As viewed from the corner of 3rd and Ford streets, the apparent height of the building is two stories. As a viewer moves to the north and the east, the height of the building becomes more apparent, but the full six-story height is visible only from the north. See Sheet A7.03.

In Chapter 17.33, C-3, General Commercial, the language reads in section 17.33.040, building height, that "Buildings shall not exceed a height of eighty feet." The City's staff report and findings stated that the building satisfies this finding. The need for a requested waiver for a 3-story expression at the corner is no longer necessary, as the building façade at the corner has been reduced to 2 stories.

But this isn't the whole story as it relates to "height" within the zoning code. There is code criteria that states buildings should have the same massing and configuration (interpreted by staff to include height) similar to adjacent or nearby historic buildings on the same block. The applicant team has submitted considerable information on the nature of 3rd Street at its easterly end, showing that the remaining historical buildings were built as one- and two-story structures, and therefore if future development were to match the bulk and height of these buildings, most likely no new development would occur. And, therefore, the potential for these properties to contribute to the growth and density potential of downtown McMinnville would not be realized.

By definition, "adjacent" means "Contiguous to a property boundary at a property line or property corner. Two properties separated by street or right-of-way are considered adjacent." In applying this approval criterion, perhaps "adjacent" can be thought of more broadly, in a cohesive way, to include all of downtown McMinnville. In that case, doesn't that mean in a way that all buildings downtown are adjacent? Adjacent to the whole?

The proposed building is a bit taller than other buildings in downtown McMinnville, but not in any exaggerated way. The Gwendolyn Hotel is two stories taller than the 4-story Atticus hotel, though the sixth floor consists largely of a roof top amenity, and one floor taller than the Hotel Oregon, including the hotel's rooftop amenity. And again, the building is below the allowable height of 80'.

Regarding the second component of the criterion, as noted previously, the building design has been revised to meet the height provisions of this section and is now two stories in height at the street

Attachments: (Located at <u>Gwendolyn Hotel (HL 6-22, HL 7-22, HL 8-22, and DDR 2-22) - 609, 611 and 619 NE Third Street |</u> <u>McMinnville Oregon</u> and on file with the Planning Department)

corner/intersection as shown on Sheets A3.01, A6.01, and A6.04. The ground floor is a generous 15' in height to allow for a variety of commercial uses, including restaurants and retail.

FINDING: SATISFIED. As the applicant points out this criterion is a "should" and not a "shall" criterion, meaning that it is considered a guideline and not a requirement, which provides the Historic Landmarks Committee some discretion that is defined by past precedence.

The Historic Landmarks Committee has established a precedent previously where this criterion was not considered a requirement for new construction, (the KAOS building, the First Federal building and the Atticus Hotel). In those circumstances, either the guideline for a building with similar massing and height to other historic buildings on the same block and the appearance of two stories on the corners at intersections were not required.

In regards to the first guideline, the language is specific about massing and configuration similar to adjacent or nearby historic buildings *on the same block*. For the Third Street side of this project, if the three Certificate of Approvals for Demolition for 609, 611 and 619 NE Third Street are allowed, which would be necessary for this project to move forward, there would be no historic buildings left on the Third Street side of this block. This same precedent for decision-making was applied to the First Federal new construction project.

The question then is whether or not the massing and configuration are similar to the rest of Third Street. In their original application, the applicant provided a height study of the downtown historic buildings to demonstrate that many buildings in downtown McMinnville were three and four-story buildings with rooftop amenities, and several that were in the immediate vicinity of this project were 40' in height as a vertical plane from the property line, and some such as the Atticus Hotel and McMenamin's Hotel were taller. Per the amended submittal provided by the applicant on November 4, 2022, the design of the project is still five-stories with an active roof-top program, however, the original design was modified so that the façade appears to be three separate buildings in order to reduce the massing and configuration of the original design and the three faux buildings all incorporate stepbacks of varying degrees in the upper floors in order to offset the massing and configuration as well.

The Historic Landmarks Committee has also established a precedent of allowing new construction buildings greater than two-stories at the intersection with the First Federal Building (three stories), the KAOS building (three stories) and the Atticus Hotel (four stories). In some cases, a stepback was required (the KAOS building) and in other cases, the taller height was allowed

Per the amended submittal provided by the applicant on November 4, 2022, the design of the project was modified so that the height of the vertical plane from the property line reduced to a two-story height at the corner by the intersection.



17.59.050 Building and Site Design

В.

- Building Design. [...]
 - 2. Where buildings will exceed the historical sixty feet in width, the façade should be visually subdivided into proportional bays, similar in scale to other adjacent historic buildings, and as appropriate to reflect the underlying historic property lines. This can be done by varying roof heights, or applying vertical divisions, materials and detailing to the front façade.

APPLICANT'S RESPONSE: (*Per the applicant's November 4, 2022, supplemental submittal*). Though described as a design standard, given the use of the word "should," this criterion can be applied as a guideline that can be met in more than one way.

The proposed building exceeds sixty feet in width (it measures approximately 180 ft. along the 3rd Street frontage and approximately 98 ft. along the Ford Street frontage) and this provision is applicable.

As indicated on the Town of McMinnville and Rowland's Addition plats, traditional north/south lot dimensions in downtown McMinnville are 100 ft., and the proposed building reflects traditional depths. As described in this approval criterion, the traditional east/west lot dimensions in downtown McMinnville

Attachments: (Located at <u>Gwendolyn Hotel (HL 6-22, HL 7-22, HL 8-22, and DDR 2-22) - 609, 611 and 619 NE Third Street</u> <u>McMinnville Oregon</u> and on file with the Planning Department)

are 60 ft., and the building exceeds that width. In order to construct the proposed building, the underlying lots will need to be combined and will be 180 ft. in length.

Though the historic lots in downtown McMinnville were 60 ft. wide, there have been a number of adjustments and revisions over the years, as indicated on Yamhill County Assessor Map 4 4 21 BC. The lots directly to the south have been revised to widths of 90 ft., 30 ft., 40 ft., and 80 ft. The lot directly to the north is 120 ft. in width. The lots between Evans and Ford Streets range from 29.5 ft. to 100 ft. in width. See Sheet A0.01 for illustration. As a result, the current lotting pattern is more organic than rigid and the traditional 60-ft. lot width has become more eclectic.

The building façade is divided into three distinct areas by the use of vertical divisions, materials, detailing, and stepbacks. As shown on Sheet A3.01, the façade bay widths are 90 ft., 30 ft., and 60 ft., and reference several existing historic structures:

- The three buildings directly to the south (TL 10400, 10401, and 10300, the Tributary Hotel and two adjacent buildings on 3rd Street) have similarly-scaled bays at 90 ft., 30 ft., and 40 ft. respectively.
- The site directly east of Galloway Street is 120 ft. wide and presents as a single building with multiple retail entrances.

Given that the proposed façade modulation and widths reflect existing historic context, the Committee can find that the design meets the intent of this criterion.

FINDING: SATISFIED. The criteria requires buildings that exceed sixty feet in width to be visually subdivided into proportional bays, similar in scale to other adjacent historic buildings. With their revised design submitted on November 4, 2022, the applicant has argued that the new design is divided into similar proportional bays as other adjacent buildings, specifically based on a study of the building configurations across Third Street that have a 90 feet, 30 feet and 40 feet, whereas the Gwendolyn Hotel is divided into proportional bays of 90 feet, 30 feet and 60 feet with a longer block length to design. Additionally the amended design is much more distinctive than the original design. Please see below.



Original Design

Attachments: (Located at <u>Gwendolyn Hotel (HL 6-22, HL 7-22, HL 8-22, and DDR 2-22) - 609, 611 and 619 NE Third Street</u> <u>McMinnville Oregon</u> and on file with the Planning Department)

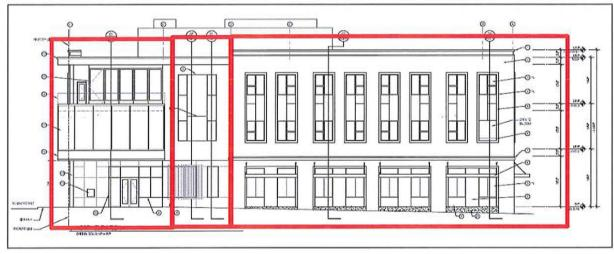


Amended Design, November 4, 2022

The Historic Landmarks Committee has previous precedence of approving new construction projects that have much less definitive bay designs (Atticus Hotel) to satisfy this requirement, or bays that are not presumably proportional (First Federal, 91 feet and 52 feet) to satisfy this requirement. Please see below.



Attachments: (Located at <u>Gwendolyn Hotel (HL 6-22, HL 7-22, HL 8-22, and DDR 2-22) - 609, 611 and 619 NE Third Street |</u> <u>McMinnville Oregon</u> and on file with the Planning Department)



First Federal Bank, New Construction

17.59.050 Building and Site Design В.

- Building Design. [...]
 - Storefronts (that portion of the building that faces a public street) should include the basic З. features of a historic storefront, to include:
 - a. A belt course separating the upper stories from the first floor;

APPLICANT'S RESPONSE: The storefronts that face both the NE Ford Street frontage and the NE 3rd Street frontage occur at the southwest corner restaurant space, the hotel lobby, and the retail spaces along the east end of the 3rd Street frontage. A belt course separates the upper stories from the first floor, and the 4th to 6th stories from the 2nd and 3rd stories of the respective bays.

FINDING: SATISFIED. The City concurs with the applicant's findings.

17.59.050 Building and Site Design

- B Building Design. [...]
 - 3. Storefronts (that portion of the building that faces a public street) should include the basic features of a historic storefront, to include: [...]
 - b. A bulkhead at the street level

APPLICANT'S RESPONSE: All storefronts have a 2 ft. composite panel bulkhead at the street level.

FINDING: SATISFIED. The City concurs with the applicant's findings.

17.59.050 Building and Site Design

- B Building Design. [...]
 - 3. Storefronts (that portion of the building that faces a public street) should include the basic features of a historic storefront, to include: [...]
 - c. A minimum of seventy (70) percent glazing below the transom line of at least eight feet above the sidewalk, and forty (40) percent glazing below the horizontal trim band between the first and second stories. For the purposes of this section, glazing shall include both glass and openings for doorways, staircases and gates;

Attachments: (Located at Gwendolyn Hotel (HL 6-22, HL 7-22, HL 8-22, and DDR 2-22) - 609, 611 and 619 NE Third Street McMinnville Oregon and on file with the Planning Department)

Application and Attachments (Provided August 9, 2022) Attachment 1: Supplemental Materials (Provided November 4, 2022) Supplemental Materials (Provided December 15, 2022, and December 19, 2022) Attachment 2: Department/Agency Comments Attachment 3: Public Testimony

APPLICANT'S RESPONSE: As shown on Sheet A3.01, 70.1 percent of the storefront below the transom line and 41.7 percent of the storefront between the first and second stories consists of glazing.

FINDING: SATISFIED. The City concurs with the applicant's findings.

17.59.050 Building and Site Design B

- Building Design. [...]
 - Storefronts (that portion of the building that faces a public street) should include the basic 3 features of a historic storefront, to include: [...]
 - d. A recessed entry and transom with transparent door; and

APPLICANT'S RESPONSE: Each storefront is accessed by a recessed entry with a transparent door and a transom above. See Sheet A3.01

FINDING: SATISFIED. The City concurs with the applicant's findings. The floor plan and rendering provided with the application materials depicts the recessed entry proposed within the storefront window system.

17.59.050 Building and Site Design

Β.

- Building Design. [...]
 - Storefronts (that portion of the building that faces a public street) should include the basic 3. features of a historic storefront, to include: [...]
 - e. Decorative cornice or cap at the roofline.

APPLICANT'S RESPONSE: A decorative cornice cap is proposed along the entire roofline. See Sheets A3.01 and A3.02.

FINDING: SATISFIED. The City concurs with the applicant's findings.

17.59.050 Building and Site Design

- В. Building Design. [...]
 - Orientation of rooflines of new construction shall be similar to those of adjacent buildings. 4. Gable roof shapes, or other residential roof forms, are discouraged unless visually screened from the right-of-way by a false front or parapet.

APPLICANT'S RESPONSE: As shown in Sheet A0.01, the rooflines of adjacent buildings are flat. The proposed rooflines are also flat and are adorned with contextually appropriate cornice details and profiles.

FINDING: SATISFIED. The City concurs with the applicant's findings.

17.59.050 Building and Site Design

Β.

- Building Design. [...]
 - 5. The primary entrance to a building shall open on to the public right-of-way and should be recessed.

APPLICANT'S RESPONSE: All entrances into the restaurant and retail spaces have recessed entries that open to the public right-of-way. The primary entrance of the hotel opens to the NE 3rd Street right-ofway.

FINDING: SATISFIED. The City concurs with the applicant's findings.

17.59.050 Building and Site Design B

- Building Design. [...]
 - Windows shall be recessed and not flush or project from the surface of the outer wall. In 6 addition, upper floor window orientation primarily shall be vertical.

APPLICANT'S RESPONSE: All windows are recessed in the exterior stucco and brick walls. Most of the upper windows have a vertical proportion of 8 ft. tall x 6 ft. wide.

FINDING: SATISFIED. WITH CONDITION #11. The City concurs with the applicant's findings, but adds that no detail for the windows was provided and the applicant's finding is incomplete in that it does not reference what windows the new windows will match. Therefore, a condition of approval is included to require that the construction plans submitted for the new building include window details depicting that all of the windows on the building will be recessed.

CONDITION OF APPROVAL #11: That the applicant shall include window details in the construction plans submitted for building permit review that depict how all of the windows on the building will be recessed. (McMinnville Municipal Code, 17.59.050(B)(6))

17.59.050 Building and Site Design

В.

- Building Design. [...]
 - The scale and proportion of altered or added building elements, such as new windows or 7. doors, shall be visually compatible with the original architectural character of the building.

APPLICANT'S RESPONSE: The proposed building will be new construction and will not include alteration or addition of building elements. This standard is not applicable.

FINDING: SATISFIED. The City concurs with the applicant's findings.

17.59.050 Building and Site Design

- В. Building Design. [...]
 - 8. Buildings shall provide a foundation or base, typically from ground floor to the lower windowsills.

APPLICANT'S RESPONSE: The exterior brick walls facing 3rd Street and Ford Street have a 3 ft. 6 in. pre-cast concrete base that extends to the lower windowsills of the ground floor windows.

FINDING: SATISFIED. The City concurs with the applicant's findings.

- Attachment 1: Application and Attachments (Provided August 9, 2022) Supplemental Materials (Provided November 4, 2022) Supplemental Materials (Provided December 15, 2022, and December 19, 2022) Attachment 2: Department/Agency Comments
- Attachment 3: Public Testimony

17.59.050 Building and Site Design

- C. Building Materials.
 - 1. Exterior building materials shall consist of building materials found on registered historic buildings in the downtown area including block, brick, painted wood, smooth stucco, or natural stone.

APPLICANT'S RESPONSE: As shown on Sheet A6.05, the proposed building materials include face brick, pre-cast concrete base course, glass fiber reinforced cement cornices, painted composite paneling, and smooth textured stucco.

FINDING: SATISFIED. The City concurs with the applicant's findings.

17.59.050 Building and Site Design

- C. Building Materials. [...]
 - 2. The following materials are prohibited for use on visible surfaces (not applicable to residential structure):
 - a. Wood, vinyl, or aluminum siding;
 - b. Wood, asphalt, or fiberglass shingles;
 - c. Structural ribbed metal panels;
 - d. Corrugated metal panels;
 - e. Plywood sheathing, to include wood paneling such as T-111;
 - f. Plastic sheathing; and
 - g. Reflective or moderate to high grade tinted glass.

APPLICANT'S RESPONSE: None of these prohibited materials are proposed.

FINDING: SATISFIED. The City concurs with the applicant's findings.

17.59.050 Building and Site Design

- C. Building Materials. [...]
 - 3. Exterior building colors shall be of low reflective, subtle, neutral or earth tone color. The use of high intensity colors such as black, neon, metallic or florescent colors for the façade of the building are prohibited except as may be approved for building trim.

APPLICANT'S RESPONSE: The proposed color palette is subtle and consists of neutral and earth tone colors including white, grey, red, and tan. See Sheet A6.05 for details.

FINDING: SATISFIED WITH CONDITION #12. A condition of approval is included to require that samples or examples of the exterior building colors be provided to the Planning Department for review and approval by the Planning Director prior to application on the building.

CONDITION OF APPROVAL #12: That the applicant shall provide samples or examples of the exterior building colors to the Planning Department for review and approval by the Planning Director prior to application on the building. (McMinnville Municipal Code, 17.59.050(C)(3))

Attachments: (Located at <u>Gwendolyn Hotel (HL 6-22, HL 7-22, HL 8-22, and DDR 2-22) - 609, 611 and 619 NE Third Street</u> <u>McMinnville Oregon</u> and on file with the Planning Department)

17.59.060 Surface Parking Lots.

- A. Surface parking lots shall be prohibited from locating on Third Street. In addition, vehicular access to parking lots from Third Street is prohibited.
- B. All parking lots shall be designed consistent with the requirements of Section 17.60.080 of the McMinnville Zoning Ordinance.
- C. A hedge or wall, thirty (30) inches in height, or dense landscaping within a buffer strip a minimum of five feet in width shall be placed along the street-side edge of all surface parking lots. Landscaping within the buffer strip shall include street trees selected as appropriate to the situation and spaced according to its type, shrubs spaced a minimum of three feet on center, and groundcover. A landscaping plan for this buffer shall be subject to review and approval by the McMinnville Landscape Review Committee. (Ord. 4797 §1, 2003).

APPLICANT'S RESPONSE: No surface parking lots are proposed. Parking will be provided below grade.

FINDING: NOT APPLICABLE.

17.59.070 Awnings.

- A. Awnings or similar pedestrian shelters shall be proportionate to the building and shall not obscure the building's architectural details. If transom windows exist, awning placement shall be above or over the transom windows where feasible.
- B. Awnings shall be placed between pilasters.
- C. Where feasible, awnings shall be placed at the same height as those on adjacent buildings in order to maintain a consistent horizontal rhythm along the street front.
- D. Awnings should be constructed of soft canvas, fabric, or matte finished vinyl. The use of wood, metal or plastic awnings is prohibited.
- E. Awnings may be indirectly illuminated; internal illumination of awnings is prohibited.
- F. Awning colors shall be of a low reflective, subtle, neutral or earth tone color. The use of high intensity colors such as black, neon, metallic or florescent colors for the awning are prohibited.

APPLICANT'S RESPONSE: As shown on Sheets A6.01 to A6.03, awnings are provided over the storefronts at the ground level. They are located above the transom windows and are a generous depth to shelter pedestrians from rain or sun.

The ground-level awnings are placed between pilasters as shown in Sheet A3.01.

The KAOS building to the east has red fabric awnings above the transom windows. The proposed awnings are placed at the same height as shown on Sheet A3.01.

The awnings will be constructed of soft canvas or fabric.

No internal illumination of the awnings is proposed.

The proposed awnings are made of red fabric as a nod to the KAOS building to the east. No prohibited colors are proposed.

FINDING: SATISFIED. This criterion is met.

17.59.080 Signs.

- A. The use of flush-mounted signs, flag-mounted signs, window signs, and icon signs are encouraged. Sign materials shall be compatible with materials used in the building.
- *B.* Where two or more businesses occupy the same building, identifying signs should be grouped together to form a single panel.
- C. Wall signs shall be placed in traditional locations in order to fit within architectural features, such as: above transoms; on cornice fascia boards; or, below cornices. Wall signs shall not exceed the height of the building cornice.
- D. For every lineal foot of building frontage, 1.5 square feet of signage may be allowed, to a maximum of 200 square feet.
- E. The use of the following are prohibited in the downtown area:
 - 1. Internally-lit signs;
 - 2. Flashing signs
 - 3. Pedestal signs and pole-mounted signs;
 - 4. Portable trailer signs;
 - 5. Cabinet-type plastic signs;
 - 6. Billboards of all types and sizes;
 - 7. Historically incompatible canopies, awnings, and signs;
 - 8. Signs that move by mechanical, electrical, kinetic or other means; and,
 - 9. Inflatable signs, including balloons and blimps. (Ord. 4797 §1, 2003).

APPLICANT'S RESPONSE: Signage will be submitted for review and approval under a separate permit. However, signage is anticipated to be a flush-mounted sign above the entry, with traditional blade signage for individual retailers.

FINDING: SATISFIED WITH CONDITION #13.

CONDITION OF APPROVAL #13: The applicant will need to submit a sign permit for review and approval prior to the application of any signs to the project.

17.60 Off-Street Parking.

- 17.60.050 Spaces—Location.
 - A. Except as provided below, required off-street parking spaces for dwellings shall be located on the same lot with the dwelling. For the following residential uses, off-street parking shall be located not farther than five hundred feet from the building or use they are required to serve, measured in a straight line from the building.
 - 1. Off-street parking for one or two upper story residential dwelling units above a non-residential use
 - 2. Off-street parking for residential uses in the City Center Housing Overlay Zone designated in Chapter 17.66
 - B. All other required parking spaces shall be located not farther than two hundred feet from the building or use they are required to serve, measured in a straight line from the building.
 - C. When parking is provided on a different lot than the use it is required to serve, the applicant shall provide evidence of a binding parking agreement for use of the property for off-street parking consistent with the provisions of this Chapter for as long as the parking is required to serve the property. If the property is in different ownership or subsequently conveyed to a different owner,

- Attachment 1:
 Application and Attachments (Provided August 9, 2022)

 Supplemental Materials (Provided November 4, 2022)

 Supplemental Materials (Provided December 15, 2022, and December 19, 2022)

 Attachment 2:
 Department/Agency Comments

 Attachment 2:
 Duplication and Attachments
- Attachment 3: Public Testimony

Attachments: (Located at <u>Gwendolyn Hotel (HL 6-22, HL 7-22, HL 8-22, and DDR 2-22) - 609, 611 and 619 NE Third Street |</u> <u>McMinnville Oregon</u> and on file with the Planning Department)

the parking agreement shall be recorded. (Ord 5105 §2, 2021; Ord 5060 §2, 2018; Ord. 4128 (part), 1981; Ord. 3380 (part), 1968).

APPLICANT'S RESPONSE: No residential uses are proposed. These provisions are not applicable.

There are no required parking spaces, and this standard is not applicable. The proposed parking spaces are located on site.

FINDING: NOT APPLICABLE.

17.60.060 Spaces. Number required.

Except for the southerly 100 feet of Block 10 and the northerly 100 feet of Block 11, Rowland's Addition and the area bounded by Second Street, Adams Street, Fourth Street, and Galloway Street, at the time of erection of a new structure or at the time of enlargement or change of use of an existing structure, off-street parking spaces shall be provided as follows unless greater requirements are otherwise established. Where square feet are specified, the area measured shall be the gross floor area primary to the functioning of the particular use of the property but shall exclude space devoted to off-street parking or unloading.

APPLICANT'S RESPONSE: The development site is located within the area described above, and no off-street parking spaces are required. However, 67 off-street parking spaces are provided in the lower level of the building for use by customers and guests. According to the Client's hospitality expert, the ideal number of parking spaces to serve the proposed development is 67

FINDING: SATISFIED.

17.72.020 Application Submittal Requirements.

Applications shall be filed on forms provided by the Planning Department and shall be accompanied by the following;

- A. A scalable site plan of the property for which action is requested. The site plan shall show existing and proposed features, such as access, lot and street lines with dimensions in feet, distances from property lines, existing and proposed buildings and significant features (slope, vegetation, adjacent development, drainage etc.)
- B. An explanation of intent, nature and proposed use of the development, and any pertinent background information.
- C. Property description and assessor map parcel numbers(s).
- D. A legal description of the property when necessary.
- E. Signed statement indicating that the property affected by the application is in the exclusive ownership or control of the applicant, or that the applicant has the consent of all partners in ownership of the affected property.
- F. Materials required by other sections of the McMinnville Zoning Ordinance specific to the land use application.
- G. Other materials deemed necessary by the Planning Director to illustrate compliance with applicable review criteria, or to explain the details of the requested land use action.

APPLICANT'S RESPONSE: This submittal includes the required materials.

FINDING: SATISFIED.

Attachments: (Located at <u>Gwendolyn Hotel (HL 6-22, HL 7-22, HL 8-22, and DDR 2-22) - 609, 611 and 619 NE Third Street</u> <u>McMinnville Oregon</u> and on file with the Planning Department)

17.72.095 Neighborhood Meetings.

- A. A neighborhood meeting shall be required for:
 - 1. All applications that require a public hearing as described in Section 17.72.120, except that neighborhood meetings are not required for the following applications:
 - a. Comprehensive plan text amendment; or
 - b. Zoning ordinance text amendment; or
 - c. Appeal of a Planning Director's decision; or
 - d. Application with Director's decision for which a public hearing is requested.
 - 2. Tentative Subdivisions (up to 10 lots)
 - 3. Short Term Rental
- B. Schedule of Meeting.
 - 1. The applicant is required to hold one neighborhood meeting prior to submitting a land use application for a specific site. Additional meetings may be held at the applicant's discretion.
 - 2. Land use applications shall be submitted to the City within 180 calendar days of the neighborhood meeting. If an application is not submitted in this time frame, the applicant shall be required to hold a new neighborhood meeting.
- C. Meeting Location and Time.
 - 1. Neighborhood meetings shall be held at a location within the city limits of the City of McMinnville.
 - 2. The meeting shall be held at a location that is open to the public and must be ADA accessible.
 - 3. An 8 $\frac{1}{2} \times 11^{"}$ sign shall be posted at the entry of the building before the meeting. The sign will announce the meeting, state that the meeting is open to the public and that interested persons are invited to attend.
 - 4. The starting time for the meeting shall be limited to weekday evenings between the hours of 6 pm and 8 pm or Saturdays between the hours of 10 am and 4 pm. Neighborhood meetings shall not be held on national holidays. If no one arrives within 30 minutes after the scheduled starting time for the neighborhood meeting, the applicant may leave.
- D. Mailed Notice.
 - 1. The applicant shall mail written notice of the neighborhood meeting to surrounding property owners. The notices shall be mailed to property owners within certain distances of the exterior boundary of the subject property. The notification distances shall be the same as the distances used for the property owner notices for the specific land use application that will eventually be applied for, as described in Section 17.72.110 and Section 17.72.120.
 - 2. Notice shall be mailed not fewer than 20 calendar days nor more than 30 calendar days prior to the date of the neighborhood meeting.
 - 3. An official list for the mailed notice may be obtained from the City of McMinnville for an applicable fee and within 5 business days. A mailing list may also be obtained from other sources such as a title company, provided that the list shall be based on the most recent tax assessment rolls of the Yamhill County Department of Assessment and Taxation. A mailing list is valid for use up to 45 calendar days from the date the mailing list was generated.
 - 4. The mailed notice shall:
 - a. State the date, time and location of the neighborhood meeting and invite people for a conversation on the proposal.
 - b. Briefly describe the nature of the proposal (i.e., approximate number of lots or units, housing types, approximate building dimensions and heights, and proposed land use request).
 - c. Include a copy of the tax map or a GIS map that clearly identifies the location of the proposed development.
 - d. Include a conceptual site plan.

Attachments: (Located at <u>Gwendolyn Hotel (HL 6-22, HL 7-22, HL 8-22, and DDR 2-22) - 609, 611 and 619 NE Third Street</u> <u>McMinnville Oregon</u> and on file with the Planning Department)

- 5. The City of McMinnville Planning Department shall be included as a recipient of the mailed notice of the neighborhood meeting.
- 6. Failure of a property owner to receive mailed notice shall not invalidate the neighborhood meeting proceedings.
- E. Posted Notice.
 - 1. The applicant shall also provide notice of the meeting by posting one 18 x 24" waterproof sign on each frontage of the subject property not fewer than 20 calendar days nor more than 30 calendar days prior to the date of the neighborhood meeting.
 - 2. The sign(s) shall be posted within 20 feet of the adjacent right-of-way and must be easily viewable and readable from the right-of-way.
 - 3. It is the applicant's responsibility to post the sign, to ensure that the sign remains posted until the meeting, and to remove it following the meeting.
 - 4. If the posted sign is inadvertently removed (i.e., by weather, vandals, etc.), that shall not invalidate the neighborhood meeting proceedings.
- F. Meeting Agenda.
 - 1. The overall format of the neighborhood meeting shall be at the discretion of the applicant.
 - 2. At a minimum, the applicant shall include the following components in the neighborhood meeting agenda:
 - a. An opportunity for attendees to view the conceptual site plan;
 - b. A description of the major elements of the proposal. Depending on the type and scale of the particular application, the applicant should be prepared to discuss proposed land uses and densities, proposed building size and height, proposed access and parking, and proposed landscaping, buffering, and/or protection of natural resources;
 - c. An opportunity for attendees to speak at the meeting and ask questions of the applicant. The applicant shall allow attendees to identify any issues that they believe should be addressed.
- *G.* Evidence of Compliance. In order for a land use application that requires a neighborhood meeting to be deemed complete, the following evidence shall be submitted with the land use application:
 - 1. A copy of the meeting notice mailed to surrounding property owners;
 - 2. A copy of the mailing list used to send the meeting notices;
 - 3. One photograph for each waterproof sign posted on the subject site, taken from the adjacent right-of-way;
 - 4. One 8 $\frac{1}{2}$ x 11" copy of the materials presented by the applicant at the neighborhood meeting; and
 - 5. Notes of the meeting, which shall include:
 - a. Meeting date;
 - b. Meeting time and location;
 - c. The names and addresses of those attending;
 - d. A summary of oral and written comments received; and
 - e. A summary of any revisions made to the proposal based on comments received at the meeting. (Ord. 5047, §2, 2018, Ord. 5045 §2, 2017).

APPLICANT'S RESPONSE: A virtual neighborhood meeting was held on April 25, 2022. The appropriate procedures were followed and the materials detailed in G above are included as Appendix A.

FINDING: SATISFIED.

Attachments: (Located at <u>Gwendolyn Hotel (HL 6-22, HL 7-22, HL 8-22, and DDR 2-22) - 609, 611 and 619 NE Third Street |</u> <u>McMinnville Oregon</u> and on file with the Planning Department)