Legislative Hearing

G 1-19: Great Neighborhood Principles Comprehensive Plan Text Amendments





PROCEDURES & CRITERIA

Planning Commission Procedure and Action: Comprehensive Plan Text Amendment Legislative Hearing: Procedures in MMC 17.72.120-160 Planning Commission Recommendation to City Council Criteria: Consistency with Purpose Statement in Zoning Ordinance (17.03.020)Consistency with Comprehensive Plan and applicable

City of McMinnyille

Goals and Policies

INTENT OF GNP

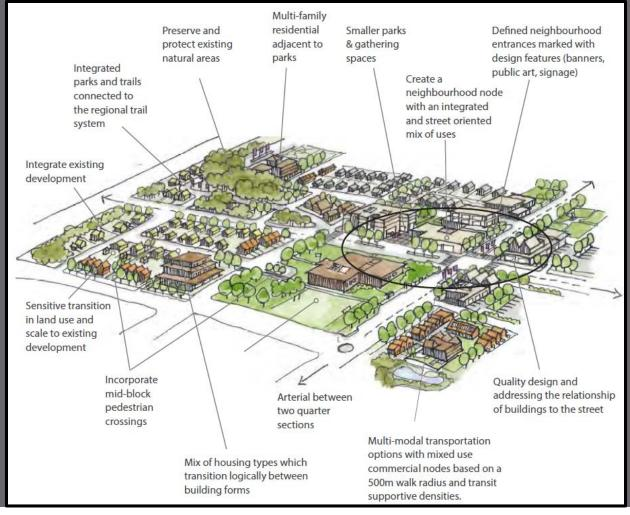
- ☐ What makes a great neighborhood in McMinnville?
- ☐ What elements should be included in any neighborhood
 - either existing or new to make it great?













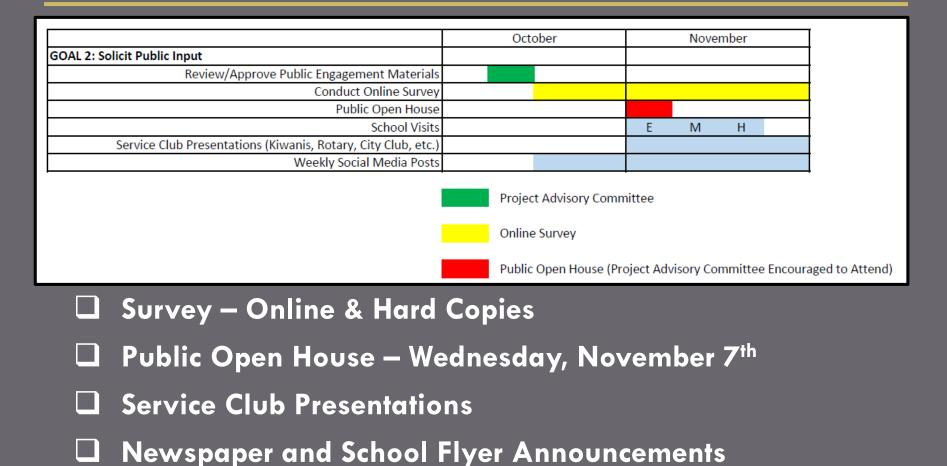
GNP PROJECT PURPOSE

- Develop Great Neighborhood Principles (GNPs) that identify specific elements to be included in any neighborhood in McMinnville
 - GNPs will be adopted into Comprehensive Plan
 - GNPs will be used to draft code amendments that would apply to future development proposals
- GNPs will guide future development to ensure that all places and neighborhoods are livable, healthy, social, safe, and vibrant for all residents of McMinnville

GNP PROJECT TIMELINE



PUBLIC OUTREACH PLAN



PLANNING COMMISSION 03.21.19

Weekly Blog Posts & Social Media Posts



PAC RECOMMENDATION

- □ January 15, 2019:
 - Project Advisory Committee (PAC) reviewed and recommended Comprehensive Plan Text Amendments to incorporate the GNPs into the City's Comprehensive Plan



COMPREHENSIVE PLAN AMENDMENTS

- Proposed Text Amendments recommended to be added to Urbanization Chapter (Chapter IX)
- Proposed new section for "Great Neighborhood Principles"
- Great Neighborhood Principles to be included as "Policies"
- Some "Proposals" also proposed to support and assist in the implementation of the Great Neighborhood Principles



Policy 187.10:

The City of McMinnville shall establish Great Neighborhood Principles to guide the land use patterns, design, and development of the places that McMinnville citizens live, work, and play. The Great Neighborhood Principles will ensure that all developed places include characteristics and elements that create a livable, egalitarian, healthy, social, inclusive, safe, and vibrant neighborhood with enduring value, whether that place is a completely new development or a redevelopment or infill project within an existing built area.



Policy 187.20:

The Great Neighborhood Principles shall encompass a wide range of characteristics and elements, but those characteristics and elements will not function independently. The Great Neighborhood Principles shall be applied together as an integrated and assembled approach to neighborhood design and development to create a livable, egalitarian, healthy, social, inclusive, safe, and vibrant neighborhood, and to create a neighborhood that supports today's technology and infrastructure, and can accommodate future technology and infrastructure.



Policy 187.30:

The Great Neighborhood Principles shall be applied in all areas of the city to ensure equitable access to a livable, egalitarian, healthy, social, inclusive, safe, and vibrant neighborhood for all McMinnville citizens.

*Note – this is a new recommended policy based on direction provided at Planning Commission work session in February



Policy 187.40:

The Great Neighborhood Principles shall guide long range planning efforts including, but not limited to, master plans, small area plans, and annexation requests. The Great Neighborhood Principles shall also guide applicable current land use and development applications.



Policy 187.50:

The McMinnville Great Neighborhood Principles are provided below. Each Great Neighborhood Principle is identified by number below (numbers 1-13), and is followed by more specific direction on how to achieve each individual principle.



- 1. Natural Feature Preservation. Great Neighborhoods are sensitive to the natural conditions and features of the land.
 - a. Neighborhoods shall be designed to preserve significant natural features including, but not limited to, watercourses, sensitive lands, steep slopes, wetlands, wooded areas, and landmark trees.







- 2. Scenic Views. Great Neighborhoods preserve scenic views in areas that everyone can access.
 - a. Public and private open spaces and streets shall be located and oriented to capture and preserve scenic views, including, but not limited to, views of significant natural features, landscapes, vistas, skylines, and other important features.







- 3. Parks and Open Spaces. Great Neighborhoods have open and recreational spaces to walk, play, gather, and commune as a neighborhood.
 - a. Parks, trails, and open spaces shall be provided at a size and scale that is variable based on the size of the proposed development and the number of dwelling units.
 - b. Central parks and plazas shall be used to create public gathering spaces where appropriate.
 - c. Neighborhood and community parks shall be developed in appropriate locations consistent with the policies in the Parks Master Plan.









- 4. Pedestrian Friendly. Great Neighborhoods are pedestrian friendly for people of all ages and abilities.
 - a. Neighborhoods shall include a pedestrian network that provides for a safe and enjoyable pedestrian experience, and that encourages walking for a variety of reasons including, but not limited to, health, transportation, recreation, and social interaction.
 - b. Pedestrian connections shall be provided to commercial areas, schools, community facilities, parks, trails, and open spaces, and shall also be provided between streets that are disconnected (such as cul-de-sacs or blocks with lengths greater than 400 feet).







- 5. Bike Friendly. Great Neighborhoods are bike friendly for people of all ages and abilities.
 - a. Neighborhoods shall include a bike network that provides for a safe and enjoyable biking experience, and that encourages an increased use of bikes by people of all abilities for a variety of reasons, including, but not limited to, health, transportation, and recreation.
 - b. Bike connections shall be provided to commercial areas, schools, community facilities, parks, trails, and open spaces.







- 6. Connected Streets. Great Neighborhoods have interconnected streets that provide safe travel route options, increased connectivity between places and destinations, and easy pedestrian and bike use.
 - a. Streets shall be designed to function and connect with the surrounding built environment and the existing and future street network, and shall incorporate human scale elements including, but not limited to, Complete Streets features, grid street networks, neighborhood traffic management techniques, traffic calming, and safety enhancements.







- 6. Connected Streets. Great Neighborhoods have interconnected streets that provide safe travel route options, increased connectivity between places and destinations, and easy pedestrian and bike use.
 - b. Streets shall be designed to encourage more bicycle, pedestrian and transit mobility with a goal of less reliance on vehicular mobility.

*Note – this is new recommended language based on direction provided at Planning Commission work session in February







- 7. Accessibility. Great Neighborhoods are designed to be accessible and allow for ease of use for people of all ages and abilities.
 - To the best extent possible all features within a neighborhood shall be designed to be accessible and feature elements and principles of Universal Design.

b. Design practices should strive for best practices and not minimum practices.







- 8. Human Scale Design. Great Neighborhoods have buildings and spaces that are designed to be comfortable at a human scale and that foster human interaction within the built environment.
 - a. The size, form, and proportionality of development is designed to function and be balanced with the existing built environment.
 - b. Buildings include design elements that promote inclusion and interaction with the right-of-way and public spaces, including, but not limited to, building orientation towards the street or a public space and placement of vehicle-oriented uses in less prominent locations.
 - c. Public spaces include design elements that promote comfortability and ease of use at a human scale, including, but not limited to, street trees, landscaping, lighted public areas, and principles of Crime Prevention through Environmental Design (CPTED).



HUMAN SCALE DESIGN











- 9. Mix of Activities. Great Neighborhoods provide easy and convenient access to many of the destinations, activities, and local services that residents use on a daily basis.
 - a. Neighborhood destinations including, but not limited to, <u>neighborhood-serving</u> commercial uses, schools, parks, and other community services, shall be provided in locations that are easily accessible to surrounding residential uses.
 - b. <u>Neighborhood-serving</u> commercial uses are integrated into the built environment at a scale that is appropriate with the surrounding area.








- 10. Urban-Rural Interface. Great Neighborhoods complement adjacent rural areas and transition between urban and rural uses.
 - a. Buffers or transitions in the scale of uses, buildings, or lots shall be provided on urban lands adjacent to rural lands to ensure compatibility.





11. Housing for Diverse Incomes and Generations. Great Neighborhoods provide housing opportunities for people and families with a wide range of incomes, and for people and families in all stages of life.

a. A range of housing forms and types shall be provided and integrated into neighborhoods to provide for housing choice at different income


levels and for different generations.







- 12. Housing Variety. Great
 Neighborhoods have a variety of
 building forms and architectural
 variety to avoid monoculture design.
 - a. Neighborhoods shall have several different housing types.
 - Similar housing types, when immediately adjacent to one another, shall provide variety in building form and design.










- 13. Unique and Integrated Design Elements. Great Neighborhoods have unique features, designs, and focal points to create neighborhood character and identity. Neighborhoods shall be encouraged to have:
 - a. Environmentally friendly construction techniques, green infrastructure systems, and energy efficiency incorporated into the built environment.
 - b. Opportunities for public art provided in private and public spaces.
 - c. Neighborhood elements and features including, but not limited to, signs, benches, park shelters, street lights, bike racks, banners, landscaping, paved surfaces, and fences, with a consistent and integrated design that are unique to and define the neighborhood.



INTEGRATED DESIGN ELEMENTS



ENVIRONMENTAL/GREEN DESIGN





PUBLIC ART





40.00 The City shall complete an inventory of the applicable natural resources listed in Goal 5 of the Oregon Statewide Planning Goals and Guidelines. The resources to be included in the inventory include, but are not limited to, riparian corridors, wetlands, wildlife habitat, open space, and scenic views. The City shall coordinate with the Department of Land Conservation and Development to determine which Goal 5 resources to include in the inventory.

41.00 The City shall complete an inventory of landmark trees that are of significance or value to the City's environment or history.

42.00 The City shall develop specific park and open space requirements for different types of neighborhoods and developments, such as multiple family residential uses or single family residential subdivisions. The park and open space requirements for individual developments shall be based on the size or scale of the proposed development and on the number of dwelling units within the proposed development and shall incorporate both active and passive parks, open spaces, and opportunities to connect with nature.



43.00 The City shall complete a Bicycle Plan to guide the planning, implementation, and growth of a city-wide bicycle network throughout McMinnville. The Bicycle Plan may be adopted as an appendix to the Transportation System Plan and may identify projects that can be implemented or planned to create a city-wide bicycle network.

44.00 The City shall complete a Pedestrian Plan to guide the planning, implementation, and growth of a city-wide pedestrian network throughout McMinnville. The Pedestrian Plan may be adopted as an appendix to the Transportation System Plan and may identify projects that can be implemented or planned to create a city-wide pedestrian network.

45.00 The City shall develop site and design requirements for commercial and industrial uses.

46.00 The City shall develop development codes that allow for a variety of housing types and forms, and shall develop site and design requirements for those housing types and forms.



TESTIMONY RECEIVED

☐ Public Testimony Received: None Public hearing notice published in News Register on 3-12-19, and DLCD Notice provided 2-6-19 Department/Agency Testimony Received: Engineering Department responded with "No comments" McMinnville Water and Light provided suggested amendments to GNP language on March 18th: Scale and scope of proposed amendments from MW&L are more detailed than other policy-level GNPs Proposed amendments were not vetted by PAC during public process Staff suggesting some potential additions to Policies and new Proposal in response to MW&L comments

47.00 The City shall evaluate the impact of future technology on neighborhood design and develop development codes that support today's technology and infrastructure but can accommodate future technology and infrastructure as well, including but not limited to data infrastructure, artificial intelligence, ride-share, and autonomous vehicles.

*Note – this is a new recommended proposal based on direction provided at Planning Commission work session in February, and comments received from MW&L

**Note – if included, Proposal numbering in Chapter X would be updated to reflect correct numbering



POTENTIAL CHANGES

Proposal:

48.00 The City shall develop design and development standards and processes that allow for the discreet and coordinated incorporation of existing and future infrastructure into neighborhoods.

Policy 187.20

"[...] and to create a neighborhood that supports today's technology **and infrastructure**, and can accommodate future technology **and infrastructure**."

*Note – this is a potential language that could respond to comments received from McMinnville Water and Light

**Note — if included, Proposal numbering in Chapter X would be updated to reflect correct numbering



STAFF RECOMMENDATION

- Recommend approval of the Comprehensive Plan Text Amendments to the City Council as presented in draft Decision Document
 - Planning Commission to discuss potential changes based on MW&L comments
 - City Council would consider and potentially take final action during business meeting
 - ☐ Tentatively April 9, 2019
 - ☐ Great Neighborhood Principle policies go into effect 30 days after City Council action
 - ☐ Tentatively May 9, 2019



QUESTIONS?

